Land adjacent to Laugharne School, Laugharne, Carmarthenshire, Dyfed

Archaeological Appraisal and Site Visit



Ву

Aurea Izquierdo Zamora BA (Hons)

Report No. 1566



Land adjacent to Laugharne School, Laugharne, Carmarthenshire, Dyfed

Archaeological Appraisal and Site Visit

Prepared For:

Sauro Architectural Design, on behalf of Mr & Mrs Paul Thomas.

Edited by: Mark Houliston
Signed: Mark Houliston
Position: Managing Director

Date: /04/17

Authorised by: Mark Houliston

Signed: Managing Director

Date: /04/17

By

Aurea Izquierdo Zamora BA (Hons)

Report No. 1566

April 2017

Archaeology Wales Limited The Reading Room, Town Hall, Llanidloes, SY18 6BN Tel: +44 (0) 1686 440371

Email: admin@arch-wales.co.uk Web: arch-wales.co.uk



Contents

| Non-Technical Summary | 1 |
|---|-----------------------------|
| 1. Introduction | 1 |
| 2. Site Description | 2 |
| 3. Archaeological Appraisal 3.1 Archaeological and Historical Background 3.2 Previous Archaeological Studies 3.3 Designated archaeological sites 3.4 HER data 3.5 Map Regression 3.6 Aerial Photographs | 3 4 4 7 9 11 |
| 4. Site Visit | 11 |
| 5. Discussion and Conclusions | 12 |
| 6. Bibliography | 13 |
| Appendix I: Figures Appendix II: Plates Appendix III: Tables of designated and non-designated sites Appendix IV: DAT Gazetteer of HER sites Appendix V: Written Scheme of Investigations | |
| List of Figures 1 Location Map 2 Detailed Site Plan 3 Registered Historic Landscapes 1km from site 4 SAM and Character Areas within 1km from site 5 Listed Buildings and Conservation Area within 1km from site 6 Listed Buildings within 1km from site 7 Location of DAT's HER sites 8 Location of DATs HER sites recorded as Listed Buildings 9 Location of DAT's HER and RCAHMW sites 10 Location of Site against 1880s OS Map 11 Location of Site against 1900s OS Map 12 Location of Site against 1950s OS Map | |
| List of Distance | |

List of Plates

1-26 General views of the site and the surrounding area

27 Aerial Photograph of the site from 1946

Copyright Notice: Archaeology Wales Ltd. retain copyright of this report under the Copyright Designs and Patents Act 1988, and have granted a licence to Sauro Architectural Design to use and reproduce the material contained within.

The Ordnance Survey has granted Archaeology Wales Ltd a Copyright Licence (100055111) to reproduce map information; Copyright remains otherwise with the Ordnance Survey.

Summary

Archaeology Wales carried out an Archaeological Appraisal on Land adjacent to Laugharne Voluntary Controlled Primary School, Laugharne, Carmarthenshire, Dyfed SA33 4SQ, centred on NGR SN 229694 210526. The work was recommended by Dyfed Archaeological Trust Planning Service in response to a request for outline planning permission for the 'Development of 42 Residential Units' on the site. This report has been prepared by Archaeology Wales Ltd for Sauro Architectural Designs, on behalf of Mr and Mrs Paul Thomas, prior to the submission of the planning application.

Research indicates that no designated archaeological sites will be impacted upon by the proposed development.

The site lies within the Registered Historic Landscape of 'Taf and Tywi Estuary', a landscape of Outstanding Historic Interest in Wales. This littoral area lies across the north-east side of Carmarthen Bay, and comprises the east and west sides of the estuary mouths of the Rivers Taf, Tywi and Gwendraeth. The whole area contains diverse evidence of activity from the prehistoric to the recent past and includes the Hugden medieval open field system on the low coastal ridge west of Laugharne (Dyfed Archaeological Trust 2017).

The site is also located close to the Laugharne Conservation Area, characterized mainly by the medieval core of the town, with Laugharne Castle located less than 300m to the northeast. To the west of the site there is evidence for medieval field systems and Roche Castle (PRN 5070), and a Neolithic worked stone axe findspot. To the east of the site, a Bronze Age cist burial was recorded at Orchard Park. Post-medieval local industrial activity is also a feature of the local landscape, but no evidence of such activity has been identified within the bounds of the proposed development area.

As a result of the site's location within the Registered Historic Landscape of 'Taf and Tywi Estuary', it is recommended that a geophysical survey is implemented, in order to better assess the potential survival of archaeological deposits at the green-field site. The results of this work would allow the appropriate level of mitigation to be attached to the planning application, if required.

1 Introduction

- 1.1 In March 2017 Archaeology Wales Ltd (AW) was commissioned by Sauro Architectural Design, on behalf of their client Mr & Mrs Paul Thomas, to carry out an archaeological appraisal ahead of a proposed residential development located on Land adjacent to Laugharne Voluntary Controlled Primary School, Laugharne, Carmarthenshire, Dyfed SA33 4SQ, centred on NGR SN 229694 210526 (Figures 1 and 2, AW Project No. 2505).
- 1.2 Dyfed Archaeological Trust Planning Services (DAT-PS), in their capacity as archaeological advisors to the local planning authority, Carmarthenshire County Council (CCC), advised that an Archaeological Appraisal and Site Visit are sought prior to the planning application for the 'Development of 42 Residential Units' on the site. This recommendation is in line with Planning Policy Wales, Section 6.5.2, Welsh

Office Circular 60/96 – Planning and the Historic Environment – Archaeology, paragraphs 11 and 12.

1.3 An approved Written Scheme of Investigation for an Archaeological Appraisal was produced by AW (Appendix II). The methodology for this appraisal is detailed within the Written Scheme of Investigation, in brief this appraisal included an examination of relevant documentary, cartographic and aerial photographic sources, a site visit and an evaluation of the Historic Environment Record (HER). The work was carried out by Aurea Izquierdo Zamora (AW) and Philip Poucher (AW) in March 2017.

2 Site Description

- 2.1 The proposed development area (henceforth, the 'site') is located within the southwest outskirts of Laugharne, Carmarthenshire, at a Land adjacent to Laugharne Voluntary Controlled Primary School, centred on NGR SN 229694 210526. Laugharne is located at west bound of the estuary of the River Taf, approximately 15km southwest from Carmarthen (Figures 1 and 2).
- 2.2 The site is occupied by a single field of improved pasture, bounded by a mix of hedge banks and modern post and wire fencing. The Laugharne to Pendine Road (A4066) forms the southeast boundary, bounded by a recently installed post and wire fence line. A block of modern development lies immediately to the southeast, constructed in c.1993 (Developer, pers. comm.), beyond which lies the Orchard Park residential development (late 1960s?) and Laugharne School (similar date). To the northeast lies the playing fields of Laugharne School, bounded by a fence line. To the northwest the site is bounded by a steep-sided valley, and to the southwest lies further agricultural land, bounded by a hedge bank, with the small village of Broadway beyond. The ground slopes gently down from approximately 41m aOD at the northwestern end to 38m aOD along the southeastern edge.
- 2.3 The parcel that comprises the site has an irregular shape, roughly orientated in a north to south axis, with measured area of 2.4ha. The site is bounded to the north by the Rugby Football Ground, to the east by Laugharne Voluntary Controlled Primary School and other residential development, to the south by the road A4066 and to the west by a local road that gives access to Mackerel Lake. The immediate vicinities are characterized by the core of Laugharne to the northeast, and cropped fields for agriculture in the surrounding areas (Figure 2).
- 2.4 The underlying geology on site consists of Milford Haven Group, which comprises argillaceous rocks with subordinate sandstone and conglomerate, sedimentary bedrock formed approximately 407 to 423 million years ago (Devonian-Silurian) in a local environment dominated by rivers. The superficial soils on site are Diamicton Till, unsorted deposits formed up to 2 million years ago (Devensian) characteristics of a local environment previously dominated by ice age conditions (BGS 2017).
- 2.5 The proposed 'Development Scheme of 42 Residential Units' is on pre-planning application phase and no further details of the development have been publicly released.

3. Archaeological Appraisal

3.1 Archaeological and Historical Background

- 3.1.1 Laugharne is a small town that developed specially during the 12th century, although some evidences from Early Medieval and Iron Age periods suggest that a smaller settlement might have taken place at the same location.
- 3.1.2 Some prehistoric evidences located within Laugharne, such as the Glan-Y-Mor midden (PRN 13088) recorded during 1980s (Page 1998), suggest early human activity had taken place before the development of town. This is supported by the presence of Mesolithic flint flakes find spots (PRN 11644, 12234), a Neolithic polished axe (PRN 2173) within the area, and a Bronze Age cist burial that was recorded at Orchard Park (PRN 2171) but no archaeological evidence survives.
- 3.1.3 A more significant evidence of early settlement at Laugharne is given by the Iron Age site of Glan-Y-Mor (PRN 2158), a defended enclosure excavated during 1990s (Page 1998) that is registered as Scheduled Ancient Monument, described in more detailed in section 3.3.
- 3.1.4 There is very little evidence of Roman settlement or activity throughout Laugharne town area, but for a Roman Coin Hoard named Laugharne Castle (PRN 2157) found at the southern fields and first recorded during 19th century (Page 1998).
- 3.1.5 An Early Christian Monument and a possible long cist cemetery suggest a pre-Norman foundation for St Martin's church at Laugharne (Ludlow 1998). However, the Anglo-Norman conquer and the subsequent construction of the Laugharne Castle by 1170 were the elements that led to the actual development of Laugharne. A settlement probably grew towards north and west of the castle soon after its foundation, and around the small inlet which became a port.
- 3.1.6 During the second half of the 13th century, one of the most relevant persons for the development of town was Sir Guy de Brian (or *Gui de Brienne*), a Marcher Lord who granted borough status to Laugharne by the Laugharne Charter. A number of lands and the control of the town and its economy were conferred then to the Normans after a period of disputes with Welsh princes. The Charter of Laugharne was ratified by Edward I (DAT 2017).
- 3.1.7 Laugharne seems to have been a fruitful small town throughout the Medieval period, and by 1595 over 161 burgage plots were recorded. Although this number of plots seems to have remained constant through to the mid-19th century, important changes had by then taken place. During the 19th century Laugharne became a fashionable 'resort' town and many of the modest dwellings of an earlier period were rebuilt in the fashion of the day, especially around King Street.
- 3.1.8 By the late 19th century the town lost both its fashionable status, and the remnants of its coastal trade, and suffered stagnation and decline.
- 3.1.9 Since the Second World War a small housing estate has been built outside the core of the historic town. In recent years, many of the older properties have been renovated and

new houses in a variety of styles and materials constructed within the historic core and on the outskirts. Broadway, a 'suburb' to the southwest of the town, has witnessed much recent development. A holiday complex has been built at Glan-y-Môr to the east of the town, and a caravan park to the north.

3.2.10 The famous Welsh poet and writer Dylan Thomas moved to Laugharne with his family, where he spent the four last years of his live, between 1949 and 1953. The lived in the building known as The Boathouse, in Laugharne town looking to the Taf estuary.

3.2 Previous Archaeological Works

- 3.2.1 No previous archaeological investigations have been undertaken within the bounds of the proposed development area. However, there are four previous archaeological studies (events) within the HER search area.
- 3.2.2 During 1996-7, Dyfed Archaeological Trust carried out the 'Cwm Taf Defended Enclosures Project' funded by Cadw (PRN 33207). Over 100 sites of a defensive nature, provisionally dated from the Iron Age to the end of the Romano British period, were examined. The region for the project was based on the catchment area of the river Taf, as defined by the National Rivers Authority. An additional area was included between this and the south coast, which extended as far west as Amroth. This project was set up to assess the current state of all defended enclosures, including hillforts, within a specified area; to enhance the Sites and Monuments Record, indicating where further action may be desirable; and, where considered appropriate, to put forward suggestions for scheduling of ancient monuments (Crane 1997).
- 3.2.3 In 2000, Cambrian Archaeological Projects carried out a watching brief and building survey at 'Eynon's Down Newbridge Street' (**PRN 42682**) requested by Dyfed Archaeological Trust following a planning application to Carmarthen County Council (App No W/01812). The watching brief was divided into two main areas: the southeast corner of the development area at the junction between Newbridge Street and King Street and the ground clearance and foundation trenches. A photographic record was also undertaken prior to any redevelopment of the buildings (CAP 2000).
- 3.2.4 Two other small pieces of work listed within the HER search were (**PRN 102739**), a watching brief at Roche Court, Broadway, Laugharne and (**PRN 39283**) a Tir Gofal Farm Visit to Causeway Farm W/12/1384.

3.3 Designated archaeological sites

- 3.3.1 Following consultations with DAT-HM a search area of 1km radius from the centre of site was used to assess the potential impact on designated archaeological sites (Historic Parks & Gardens, registered Historic Landscapes, Scheduled Ancient Monuments, Listed Buildings and Conservation Areas).
- 3.3.2 The site, along with the rest of Laugharne, lies within the Registered Historic Landscape of '*Taf and Tywi Estuary*', listed due to its Outstanding Historic Interest in Wales by Cadw and ICOMOS UK (1998). This littoral area lies across the north-east side of Carmarthen Bay, and comprises the east and west sides of the estuary mouths of the

Rivers Taf, Tywi and Gwendraeth, with large areas of low lying marshland. The present coastline is constantly changing due to sand movement, but sea walls and drains, fronted by tidally inundated salt marshes, safeguard the reclaimed land (Dyfed Archaeological Trust 2017).

- 3.3.3 The whole area contains diverse evidence of activity from the prehistoric to the recent past, most of them recorded during 19th-20th century and now quarried away. Excavations at the Coygan Bluff caves and hillfort (located south from Laugharne) produced Upper Palaeolithic material and a long occupation sequence from the Neolithic to the early medieval, respectively. There was also recorded evidence of prehistoric and medieval periods at Laugharne Burrows that cannot now be located. It has been suggested a more open to sea position of settlements such as Kidwelly and Laugharne castles during the Roman and medieval periods (Dyfed Archaeological Trust 2017).
- 3.3.4 The 'Taf and Tywi Estuary' Historic Landscape comprises a total of 46 character areas. The proposed development site is located within the 'Laugharne Parish, Pendine and Llanddowror' character area, a very large area consisting of rolling hills of dispersed farms, enclosed improved pasture, small villages centred on medieval churches, and small stands of deciduous woodland. Within the 1km buffer assessment area from site are located another five character areas. The more relevant for this assessment, due to their proximity, are 'Laugharne Town and Broadway character area' located to the east, north and south of site, centred on the medieval castle and the 18th century town hall; and 'The Hugden character area', located just to the west of site, the main open field system of the town of Laugharne, with remains of medieval strip field system and nowadays still farmed by individual farmers (Figures 3 and 4).
- 3.3.5 The other three character areas registered within 1km assessment area from site are: 'Delacorse character area', located to the north and consisting of post-medieval enclosed strips of a former open field system, with boundaries of earth banks and hedges and farm buildings from 19th century date; 'Laugharne Saltmarsh character area' located to the east from site, to the river, essentially consisting of recently formed land which is subjected to frequent tidal flooding outside seawalls and below the castle and town of Laugharne; and 'Sir John's Hill character area' located further south from site, consisting of a former sea-cliff line, now separated from the sea by reclaimed marsh and covered with deciduous woodland. Apart from a walk and ruined cottages established in the 19th century, there are no historic landscape components in this area.
- 3.3.6 There is one Scheduled Ancient Monument located within 1km assessment area from site: 'CM003 Laugharne Castle'. It was first registered in 1966 as Grade I Listed Building (LB 9653) and it remains as one of the most substantial examples of Welsh castles. Located on an elevated coastal site near the Town Hall, it can be accessed by a path in front of Castle House. The origins of the castle can be traced back to the 12th century, where an Anglo-Norman settlement would have been in place, probably in the form of a defensive earthwork. It was destroyed in 1215 by Llewelyn the Great and remained in dispute till finally the Anglo-Norman band gained control of the area against the Welsh. The castle underwent some reconstruction during the 15th century, and an important programme of refenestration between 1587 and 1592, promoted by Sir John Perrot. The castle was again partly destroyed during the Parliamentarian siege

- of 1644 under General Rowland Laugharne. Most of the surviving architecture corresponds to reconstructions done during the 18th century (Figure 4).
- 3.3.7 There is one Conservation Area registered within 1km assessment area from site: 'Laugharne Conservation Area', designated in 1971 and which comprises the historic district of Laugharne, that preserves mostly 18th and 19th century buildings, including reconstructions of Laugharne castle, public buildings and houses. 'Laugharne Conservation Area' extends to Glen Road to the north, Glan-Y-Mor to the east, Gosport to the south, and The Lacques to the west, occupying approximately 74ha (Figure 5).
- 3.3.8 There are 50 listed buildings registered within 1km assessment area from site, all of them located within the 'Laugharne Conservation Area' (Figure 5). There are 4 of the listed buildings that are from the medieval period: **The Grist Cross** (LB 9630), **Laugharne Castle** (LB 9653) and the associated buildings **Gatehouse to Laugharne Castle** (LB 9652) and **Boundary Walls of Laugharne Castle** (LB 9654). The remaining 46 listed buildings are all dated to the post-medieval period, mostly from late-18th and 19th centuries. A comprehensive table of Listed Buildings is present at Appendix III.
- 3.3.9 Regarding the location of the buildings, there is an important concentration of 36 listed buildings along the principal streets of Laugharne: **King Street, Market Street and Wogan Street**, which form a north-south axis that crosses town (Figure 6). These are the following, sorted by Listed Building number:

| LB No | NAME | GRADE | PERIOD |
|-------|--|-------|----------|
| 9625 | CLIFTON HOUSE, CLIFTON STREET | II | Post-Med |
| 9630 | THE GRIST | II | Medieval |
| 9631 | THE LIMES, KING STREET | II | Post-Med |
| 9632 | MOIR HOUSE, KING STREET | II | Post-Med |
| 9633 | ROSETTA, KING STREET | II | Post-Med |
| 9634 | DRAGON PARK, KING STREET | II | Post-Med |
| 9635 | EXETER HOUSE, KING STREET | II | Post-Med |
| 9636 | THE PINES, KING STREET | II | Post-Med |
| 9637 | ELM HOUSE, KING STREET | II | Post-Med |
| 9638 | BROWN'S HOTEL, KING STREET | II | Post-Med |
| 9639 | CORRAN BOOKS, KING STREET | II | Post-Med |
| 9640 | MANSE, KING STREET | II | Post-Med |
| 9641 | PELICAN, KING STREET | II | Post-Med |
| 9642 | GAINSFORD HOUSE, KING STREET | II | Post-Med |
| 9643 | OSBORNE HOUSE, KING STREET | II | Post-Med |
| 9644 | MINERVA, KING STREET | II | Post-Med |
| 9645 | REDFORD HOUSE, KING STREET | II | Post-Med |
| 9646 | GROVE HOUSE, KING STREET | II | Post-Med |
| 9647 | ABERCORAN HOUSE, KING STREET | II | Post-Med |
| 9648 | TEMPERANCE HOUSE, KING STREET | II | Post-Med |
| 9649 | VICARAGE, KING STREET | II | Post-Med |
| 9650 | GREAT HOUSE, KING STREET | II* | Post-Med |
| 9652 | GATEHOUSE TO LAUGHARNE CASTLE, MARKET ST | I | Medieval |

| 9654 | BOUNDARY WALL AROUND CASTLE, MARKET ST | Ш | Medieval |
|------|--|-----|----------|
| 9657 | CASTLE HOUSE, MARKET STREET | II* | Post-Med |
| 9658 | BOUNDARY WALL TO CASTLE HOUSE, MARKET ST | П | Post-Med |
| 9659 | TOWN HALL, MARKET STREET | II* | Post-Med |
| 9660 | NO.2 MARKET STREET | П | Post-Med |
| 9661 | NO.3 MARKET STREET | П | Post-Med |
| 9662 | MANCHESTER HOUSE, MARKET STREET | П | Post-Med |
| 9663 | GWALIA, MARKET STREET | П | Post-Med |
| 9664 | GLOBE HOUSE, MARKET STREET | П | Post-Med |
| 9670 | NEW THREE MARINERS P.H., VICTORIA STREET | П | Post-Med |
| 9671 | ISLAND HOUSE, WOGAN STREET | П | Post-Med |
| 9673 | GARAGE TO ISLAND HOUSE, WOGAN STREET | П | Post-Med |
| 9736 | TELEPHONE CALL-BOX | Ш | Post-Med |

3.3.10 The remaining 14 listed buildings are located around The Lacques to the west, The Strand and Gosport the south, and Cliff Road to the east. These buildings are the following, sorted by Listed Building number (Figure 6):

| NUMBER | NAME | GRADE | PERIOD |
|--------|---------------------------------------|-------|-------------------|
| 9622 | FERN HILL, THE BUTTS | П | Post-Med |
| 9626 | FERNHILL COTTAGE, DEAD MAN'S LANE | П | Post-Med |
| 9628 | DYLAN THOMAS'S TOOL-SHED STUDY | П | Post-Med |
| 9629 | GOSPORT HOUSE | II | Post-Med |
| 9651 | SEA VIEW, MARKET LANE | П | Post-Med |
| 9653 | LAUGHARNE CASTLE | I | Medieval/Post-Med |
| 9655 | BOUNDARY WALLS AROUND CASTLE GROUNDS | П | Post-Med |
| 9656 | GAZEBO IN GROUNDS OF LAUGHARNE CASTLE | II | Post-Med |
| 9665 | CORAN BRIDGE, NEWBRIDGE STREET | II | Post-Med |
| 9666 | THE STRAND | II | Post-Med |
| 9667 | STRAND HOUSE | II | Post-Med |
| 9668 | BALL COURT, THE STRAND | II | Post-Med |
| 9669 | VICTORIA HOUSE, VICTORIA STREET | П | Post-Med |
| 9672 | BOUNDARY WALL TO ISLAND HOUSE | II | Post-Med |

3.4 HER Data (Figures 7-9)

3.4.1 A search area of 500m from the proposed development site was agreed within which to undertake an examination of HER data for non-designated archaeological sites. The gazetteer provided by Dyfed Archaeological Trust is included to the rear (Appendix III), with a total of 30 sites listed (Figure 7), some of which have been simultaneously recorded either as Listed Buildings or in the Royal Commission for Ancient and Historic Monuments of Wales (RCAHMW). In addition, the RCAHMW has registered another 8 sites that are not recorded as Listed Buildings neither in DAT's Historic Environment Record (Figures 8-9).

- 3.4.2 The earliest recorded site on the HER within this search area is 1 site, **The Hugden** (**PRN 3916**), a prehistoric flint working site recorded in 1920s and described as consisting of two circular scrapers, a borer, several worked flakes and flint pebbles (Gordon-Williams 1922). The site and surrounding areas are currently under rough pasture with some strips cultivated and no trace of flints are present.
- 3.4.3 The HER contains 1 entry dated for the Bronze Age period, **Orchard Park (PRN 2171)**. It was recorded as a cist, although no archaeological traces of a monument exist in the area, nor there are any other features in the immediately surrounding area.
- There are 6 sites recorded in the HER within the 500m assessment area that have been 3.4.4 dated to the medieval period. Four of them are located around the Laugharne Castle area, towards the east from site: Laugharne Castle Walls (PRN 14298) that include medieval and post-medieval remains associated to the castle boundaries; Mariner's Chapel (PRN 2169 – RCAHMW 417871), recorded and described in the early 20th century by the RCAHM as the site of late medieval chapel on tidal land, but with no visible remains nowadays; The Grist Cross (PRN 2170 – LB 9630), possibly the most relevant find, which current cross of 0.8m high belongs to the modern period while the stone socket of approximately 0.22m was considered medieval during the first record in 1917; and Laugharne Corn Mill (PRN 12647 - RCAHMW 17900) recorded also in the early 20th century due to the evidence of two place names, 'The Mill' and 'Water St' located nearby the medieval The Grist Cross. Towards the southwest from site, in the Roche borough, are located the other two medieval sites: Roche Castle (PRN 5070 - RCAHMW 304186), which probably consisted of a small fort with a number of towers and arched vaulting, was recorded as a ruinous building as far back as the 17th century, when it was being robbed for the construction of the nearby mansion at Broadway - nowadays is practically disappeared; and Roche Court (PRN 109214) which consists of a number of wall remains located nearby Roche Castle and likely to be associated with the original fortification.
- 3.4.5 There are 21 sites recorded in the HER within the 500m assessment area that have been dated to the post-medieval period. Many of these sites are late-18th and 19th century dwellings and associated buildings that have also been recorded as listed buildings or appear in the RCAHMW records. The main clusters are located within the historic centre of Laugharne to the northeast of site (PRNs 20652, 21547, 21679, 25077, 25292 and 61945); around The Lacques and Fern Hill towards the north and northeast from site (PRNs 21539, 21671, 25269 and 25270); around The Strand and Gosport boroughs, towards the east from site (PRNs 6686, 21678, 25076, 25288, 25289 and 103055); and around the Roche and Broadway boroughs, towards the south and southwest from site (PRNs 21548, 21549, 21670, 22785 and 22786). As indicated above, some of these have also been recorded as listed buildings or in the RCAHMW, as seen in the following list:

| PRN | NAME | TYPE | LB No RCAHMW |
|-------|-------------------|----------|--------------|
| 6686 | Strand House | Dwelling | 9667 17830 |
| 20652 | The Mill | Mill | |
| 21539 | Common Pound | Pound | |
| 21547 | Tabernacle Chapel | Chapel | |
| 21548 | Roche Cockpit | Cockpit | |

| 21549 | Roche Corn Mill | Corn Mill | | |
|--------|-------------------------|----------------------|------|-------|
| 21670 | Broadway | Rubbing Stone | | |
| 21671 | The Lacques Mill | Woollen Mill | | |
| 21678 | The Strand Warehouse | Warehouse | | |
| 21679 | Stonyway Road | Dwelling | | |
| 22785 | Roche Castle Smithy | Blacksmiths Workshop | | |
| 22786 | Roche Broadway | Public House | | |
| 25076 | Gosport House | Dwelling | 9629 | 17397 |
| 25077 | Island House | Dwelling | 9671 | 17457 |
| 25269 | Fern Hill | Dwelling | 9622 | 17329 |
| 25270 | Fernhill Cottage | Dwelling | 9626 | 17330 |
| 25288 | The Strand | Dwelling | 9666 | 17829 |
| 25289 | Laugharne Ball Court | Warehouse | 9668 | 32658 |
| 25292 | Island House - boundary | Boundary | | 31614 |
| 61945 | Garage to Island House | Garage | 9673 | |
| 103055 | Gosport Farm | Building | | |
| | | | | |

- 3.4.6 There is 1 site recorded in the HER within the 500m assessment area that have been dated to unknown period: **Laugharne Strand (PRN 29986)**, a landing point located within the intertidal area of Laugharne, in which there could remain evidences of human maritime activities. It is marked in the OS first editions maps of the area.
- 3.4.7 There are 8 additional sites recorded in the RCAHMW, mostly post-medieval domestic dwellings related to urban or agricultural landscape (NPRNs 17235, 17398, 31630, 96670 and 266112); it is remarkable the presence of 20th century Pillbox (NPRN 270386) known from a photograph taken during Second World War, and Laugharne Rugby and Football Ground (NPRN 402843), also recorded by aerial photograph during the 20th century. Laugharne Voluntary Controlled Primary School (NPRN 417699) is the closest recorded site to the proposed development area, although it dates from 2005 and it is not archaeologically nor historically noticeable. The list below shows the 8 additional sites recorded in the RCAHMW that are not included as Listed Buildings or in the regional HER:

| NPRN | RCAHMW NAME | PERIOD |
|--------|-------------------------|---------------|
| 17235 | Corporation Arms | Post-Medieval |
| 17398 | 1-2 Gosport Street | Post-Medieval |
| 31630 | Newbridge Street - farm | Post-Medieval |
| 96670 | Unknown | Post-Medieval |
| 266112 | Island House - garden | Post-Medieval |
| 270386 | Pillbox | Modern |
| 402843 | Rugby-Football Ground | Modern |
| 417699 | Laugharne VCP School | Modern |

3.5 Map Regression

3.5.1 Laugharne Parish Tithe map 1842

This is the earliest representation of the proposed development area with its current limits. It shows no buildings or structures of any kind within its limits. Neither the immediate surrounding areas had been developed. The proposed development area occupies all the parcel typed as '778' in the tithe map, and part of the parcel typed as '779', located to the eastern side. There is a small shed at the southeast corner of the parcel, and it belongs to parcel '780'. They all belonged to the same landowner and were worked (occupied) by the same person, with different uses. In the apportionment document, the attributes of these parcels are described as:

'778'

Landowner: Skyrme, Mary Abra Hughes

Occupier: Powell, William

Field Name (Description): Barn park Land Use (State of Cultivation): Pasture

Acres (A.): 4 Roods (R.): 1 Perches (P.): 34

Pounds (£.): (Not transcribed)

Shillings (s.): 3 to Vicar, 15 to Imp.

Pence (d.): 0

'779'

Landowner: Skyrme, Mary Abra Hughes

Occupier: Powell, William

Field Name (Description): Road park Land Use (State of Cultivation): Pasture

Acres (A.): 2 Roods (R.): 1 Perches (P.): 4

Pounds (£.): (Not transcribed)

Shillings (s.): 2 to Vicar, 10 to Imp.

Pence (*d*.): 6 to *Imp*.

'780'

Landowner: Skyrme, Mary Abra Hughes

Occupier: Powell, William

Field Name (Description): Woodford Land

Barn and Yard

Land Use (State of Cultivation): (Not

transcribed)

Acres (A.): (Not transcribed)

Roods (R.): (Not transcribed)

Perches (P.): 13

Pounds (£.): (Not transcribed)

Shillings (s.): (Not transcribed)

Pence (d.): (Not transcribed)

The typical strip field system of The Hugden is obvious towards the west of the parcel. The historic core of Laugharne Township was already developed with a very similar shape, as they were the suburban boroughs of Roche/Broadway to the southwest, Gosport and The Strand to the south, and Fernhill to the north.

3.5.2 1st Edition 1;2500 County Series Ordnance Survey map 1880

There are not noteworthy changes in the proposed development area regarding the previous image of the Laugharne Parish Tithe Map from 1842. There is still a division between two parcels towards the east of the proposed development area. The most noteworthy changes are related to the surrounding areas, where the boroughs of Roche/Broadway, Gosport, The Strand or Fernhill seemed to have acquired relevance enough as to be typed and singled out in the map. There is a 'Woolen Factory' located approximately 200m to the north of the development area, after The Lacques cottages; and a small farm, comprising three buildings, called 'Skerry' located approximately 200m to the southwest from the development area.

3.5.3 1st Revision 1;2500 County Series Ordnance Survey map 1907

There are not noteworthy changes in the proposed development area regarding the previous 1st Edition 1;2500 County Series Ordnance Survey map from 1880. The most noteworthy change is the disappearance of two of the buildings of the small farm 'Skerry', although this is still mentioned.

3.5.4 1st Edition 1;2500 National Grid Series Ordnance Survey map 1953

There are relevant changes in the proposed development area and surroundings by the time of this survey. In the map, it can be appreciated that the site has already its current dimensions, without partitions for any other parcel. The small shed that was located at the southeast corner of site is not represented in this map.

Regarding the surroundings, Orchard Park Estate had been already developed to the immediate east from site, as it was Laugharne School and the Rugby Ground, just north/northeast from site. There are no significant changes in the Roche/Broadway, The Strand and Gosport areas. However, the 'Woolen Factory' located north of The Lacques is not represented in this map.

3.6 Aerial Photographs

3.6.1 RAF 1946 (Plate 27)

The site is visible in the black and white vertical aerial photograph taken by the RAF on 07/07/1946, at a scale of 1;10,000. The site is clearly seen as open fields with no archaeological features or crop-marks visible.

4 Site Visit (Plates 1 - 26)

- 4.1 A site visit was carried on the 13th March 2017, in cloudy and wet conditions. The field is as described previously, a single field of improved pasture, bounded by a mix of hedge banks and modern post and wire fencing.
- 4.2 The field itself rises slightly to the west, with a high point in the western corner of the site. No earthworks are visible within the field. Areas of disturbed ground (disturbed through the passage of farm machinery) around the edges of the site reveal the occasional fragment of late post-medieval and modern pottery and glass, typical plough soil finds. The is no visible evidence of the former building that once stood in the southwest corner of the site, neither is there any evidence of the field boundary that also formerly crossed the site (both visible on late-19th / early-20th century OS maps).
- 4.3 Topographically the site occupies the high point of ridge that runs NE-SW, with ground falling away to the SW towards Broadway but remaining relatively level to the NE. This ridge however is not the most prominent feature in the vicinity. To the SE, beyond

the main road, the ground begins to rise again to the more prominent ridge of Sir John's Hill to the south. To the NW the ground drops sharply into a steep-sided, tree-covered, valley, before rising up to a more prominent area of high ground known as The Hugden. Laugharne lies to the east, around low-lying ground at the point where small stream valleys emerge into the Taf.

- 4.4 The topography is such that the development site is not visible from Laugharne, including its many listed buildings and the SAM site of the castle. The development site will not impose upon or change the character of the historic core of Laugharne. Medieval field systems are visible on the high ground to the northwest, and to the south. These systems are visible as low earthworks and hedge banks.
- 4.5 There is no indication of any such remains within the site and topographically these areas are also distinct from the site. The valley to the northwest clearly separated the site from any activity beyond, and the field system to the south appears confined to northwest facing slopes.
- 4.6 No features of archaeological interest were noted within the proposed development area.

5 Discussion and Conclusions

- 5.1 No designated archaeological sites will be either directly or visually affected by the proposed development. The site is located close to the Laugharne Conservation Area, characterized mainly by the medieval core of the town, and with Laugharne Castle located less than 300m to the northeast. There is no visual impact to these designated areas, due to the local topography.
- 5.2 The site lies within the Registered Historic Landscape of 'Taf and Tywi Estuary', a landscape of Outstanding Historic Interest in Wales. This littoral area lies across the north-east side of Carmarthen Bay, and comprises the east and west sides of the estuary mouths of the Rivers Taf, Tywi and Gwendraeth. The whole area contains diverse evidence of activity from the prehistoric to the recent past and includes the Hugden medieval open field system on the low coastal ridge west of Laugharne (Dyfed Archaeological Trust 2017).
- 5.3 To the west of the site there is evidence for medieval field systems and Roche Castle (PRN 5070), and a Neolithic worked stone axe findspot. To the east of the site, a Bronze Age cist burial was recorded at Orchard Park. Post-medieval local industrial activity is also a feature of the local landscape, but no evidence of such activity has been identified within the bounds of the proposed development area.
- 5.4 From the surrounding undesignated assets data and the cartographic evidence of the site being open fields throughout the 19th-20th centuries, there is a low-medium possibility of archaeology to be encountered on site
- 5.5 As a result of this potential and the site's location within the Registered Historic Landscape, it is recommended that a geophysical survey is implemented, in order to better assess the potential survival of archaeological deposits at the green-field site. The

results of this work would allow the appropriate level of mitigation to be attached to the planning application, if required.

REFERENCES

British Geological Survey 2017 http://www.bgs.ac.uk/ Assessed 13/04/17

Crane, P, 1997, 33207 Cwm Taf Defended Enclosures 1996-7, Archaeological Assessment (© DAT)

CAP, 2000, Eynon's Down, Newbridge Street, Laugharne Report on findings from Archaeological Watching Brief and Building Survey

Ludlow, N 1998 St Elidyr South Pembrokeshire Historic Churches

Ludlow, N.D, 2004, Cadw Early Medieval Ecclesiastical Sites Project, Carmarthenshire, Part 2

Page, N, 1998, Coastal Survey 1997-98. Carmarthen Bay, Ginst Point to Loughor.

Laugharne Parish Tithe map 1842

1st Edition 1;2500 County Series Carmarthenshire Ordnance Survey map 1880

1st Revision 1;2500 County Series Carmarthenshire Ordnance Survey map 1907

1st Edition 1;2500 National Grid Series Ordnance Survey map 1953

RAF Black and White Vertical Aerial Photograph centered on SN30381087 on 07/07/1946, scale 1;10,000.

Archaeology Wales APPENDICES

APPENDIX I:

Figures



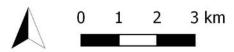
Figure 1: Location Map of proposed development site at Laugharne, Carmarthenshire; scale 1:125,000







Figure 2: Location of proposed development site (red) within Laugharne; scale 1: 10,000





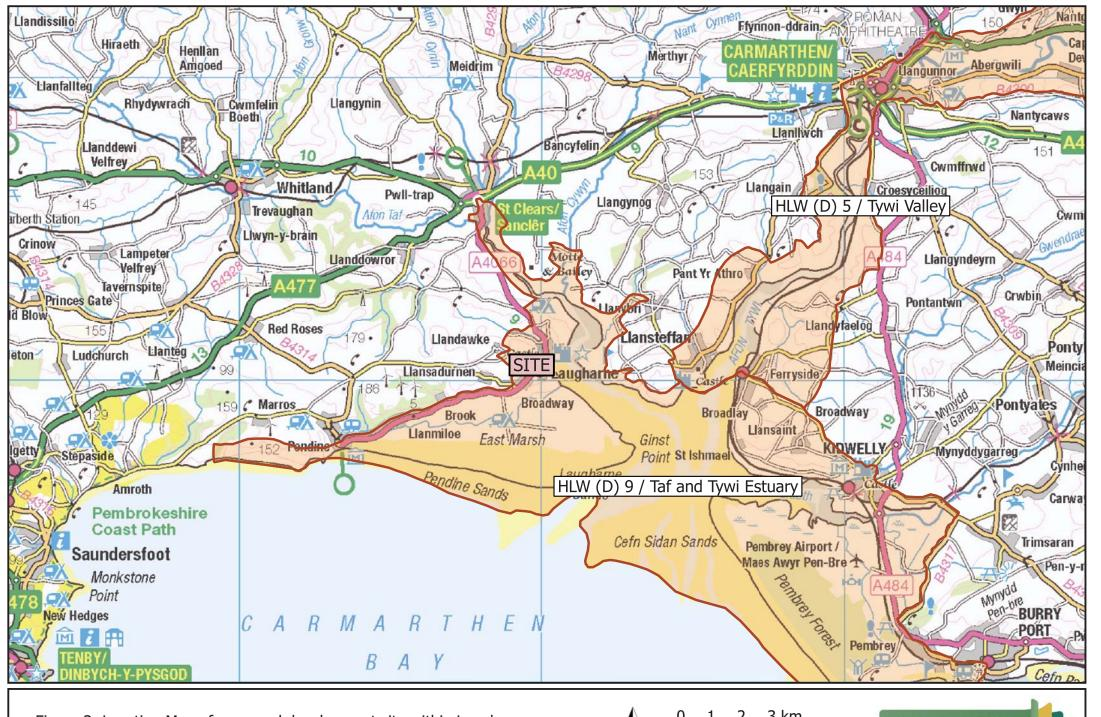


Figure 3: Location Map of proposed development site within Laugharne and Registered Historic Landscape Taf and Tywi Estuary; scale 1:125,000





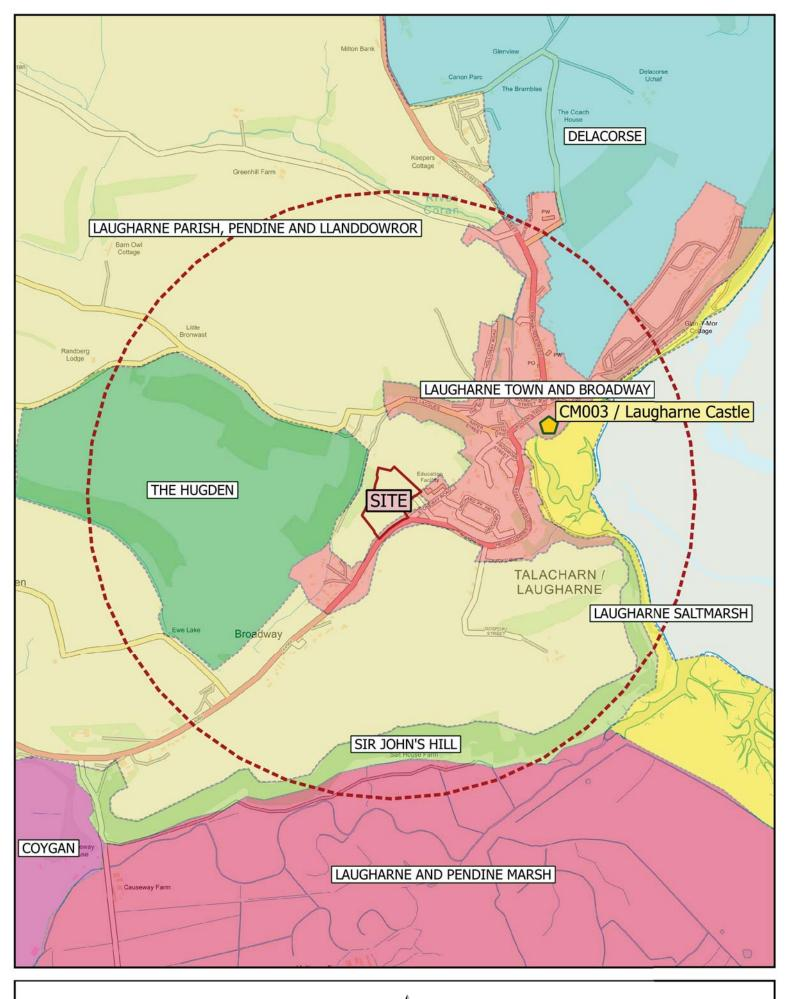


Figure 4: Location Map of site with designated SAM and Taf and Tywi Estuary's Historic Landscape Character Areas; scale 1:12,500





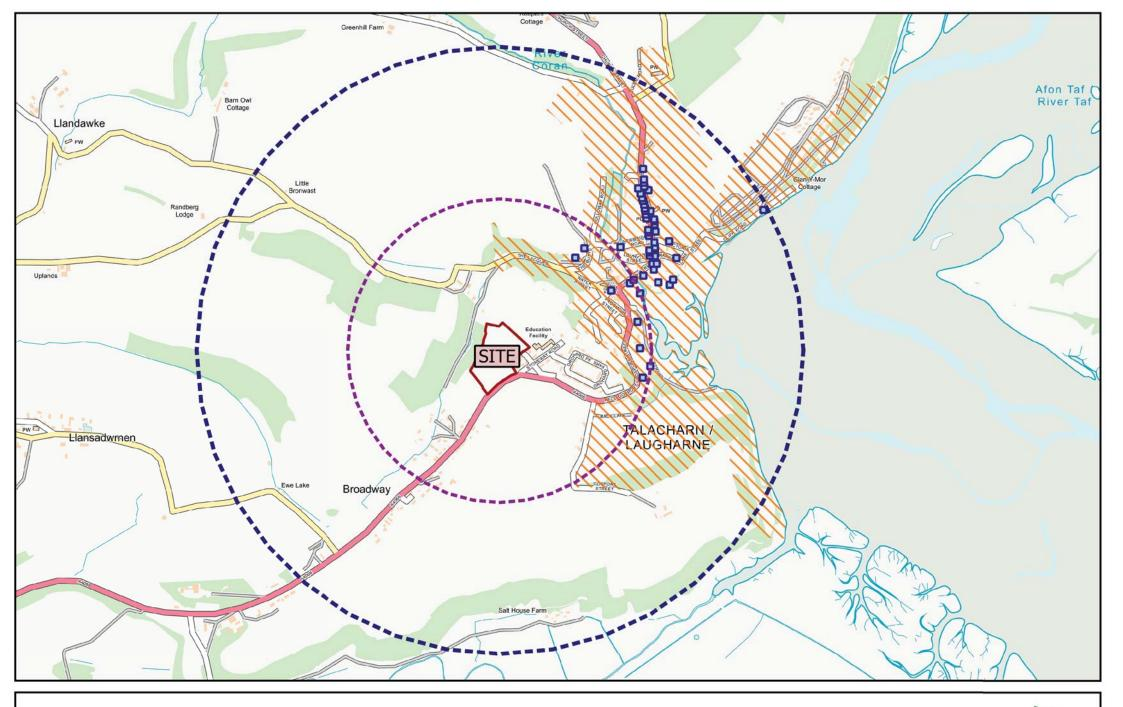


Figure 5: Location of designated Listed Buildings (blue) within 1km from site and Laugharne Conservation Area (orange); scale 1:12,500



0 100 200 300 m



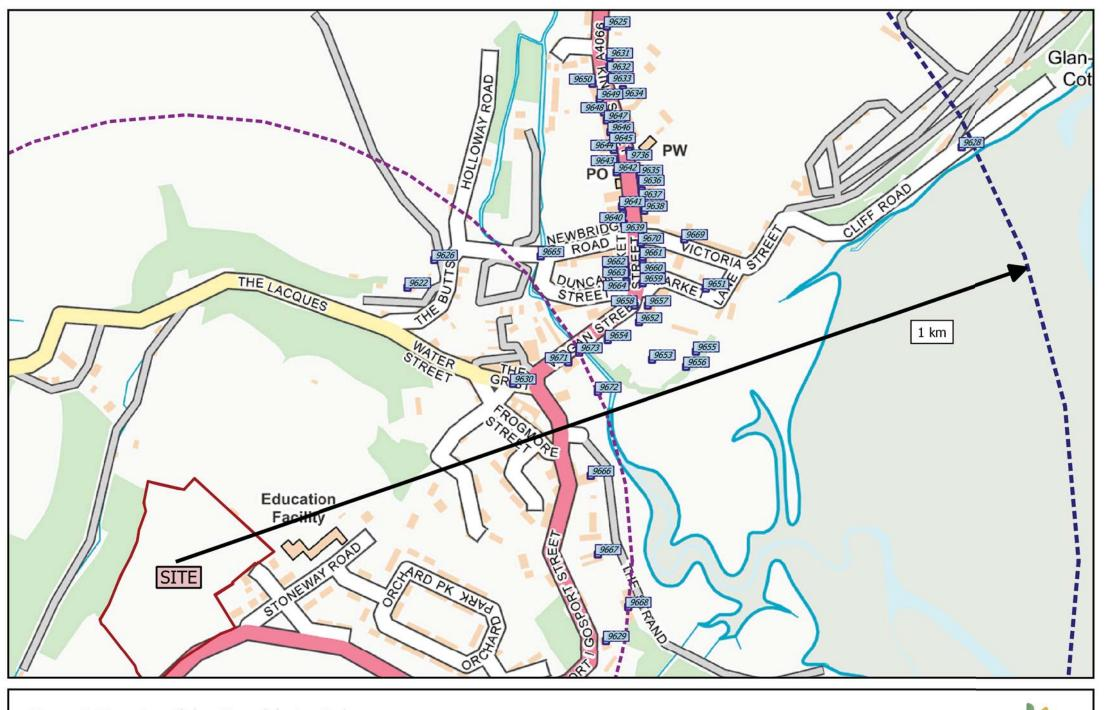
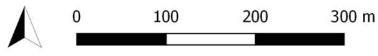


Figure 6: Zoom in with location of designated Listed Buildings (blue) within 1km from site; scale 1:4,250





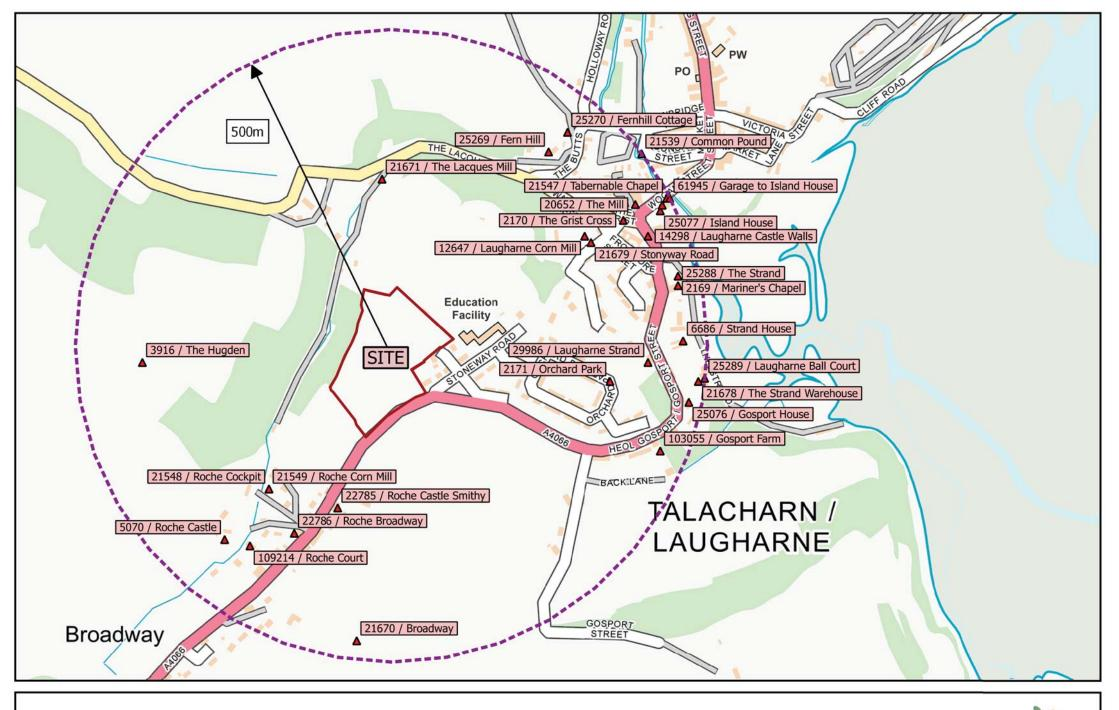


Figure 7: Location of non-designated sites registered in DAT's Historic Environment Record, located within 500m from the proposed development site; scale 1:6,000





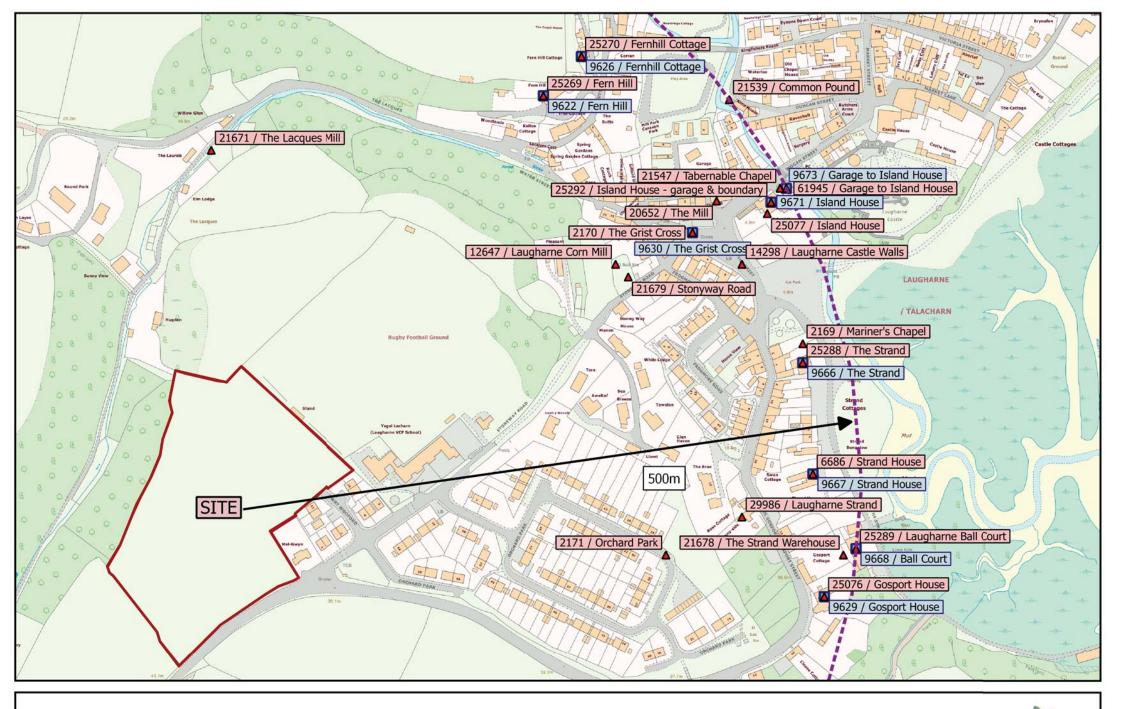


Figure 8: Location of non-designated sites registered in DAT's Historic Environment Record (red) also recorded as Listed Buildings (blue); scale 1: 3,000





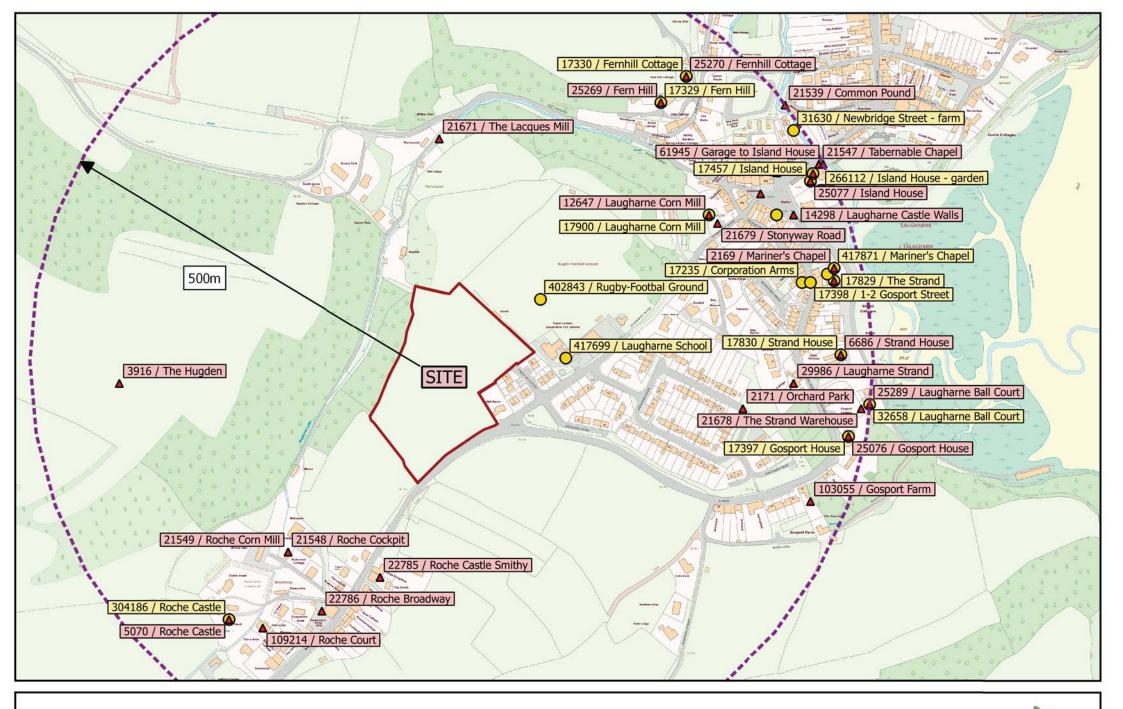


Figure 9: Location of non-designated sites registered in DAT's Historic Environment Record (red) and sites registered in RCAHMW (yellow); scale 1: 4,500





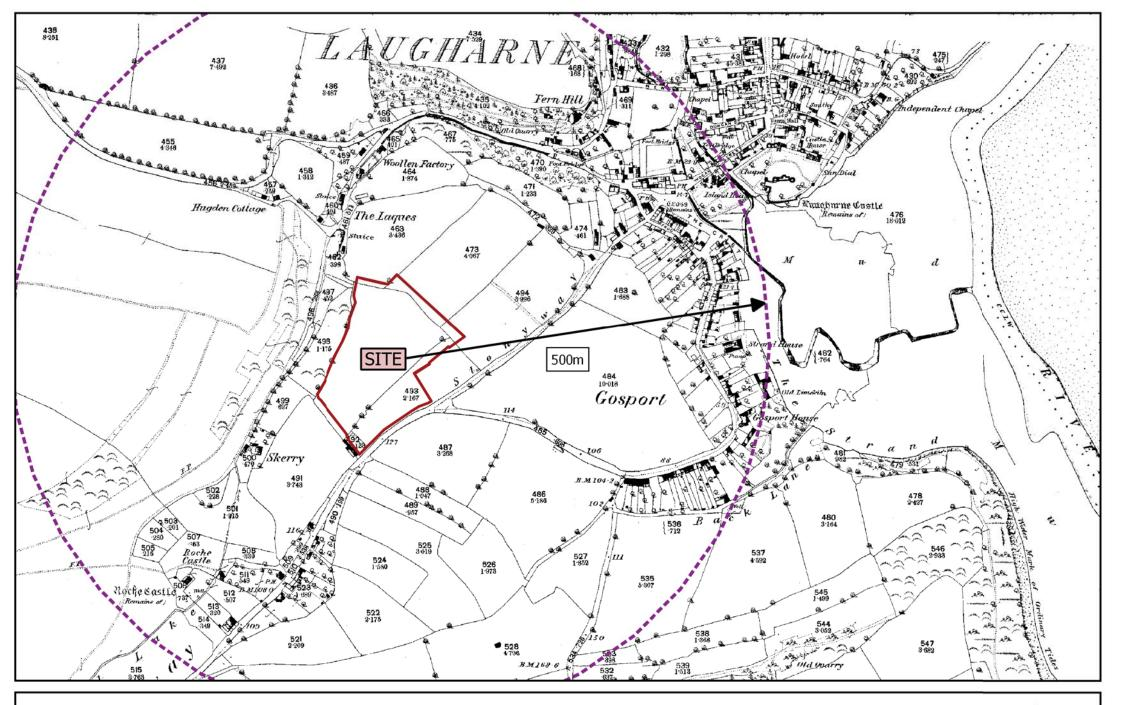


Figure 10: Location of proposed development site (red) against OS 1st edition map from circa 1880s; scale 1: 5,000





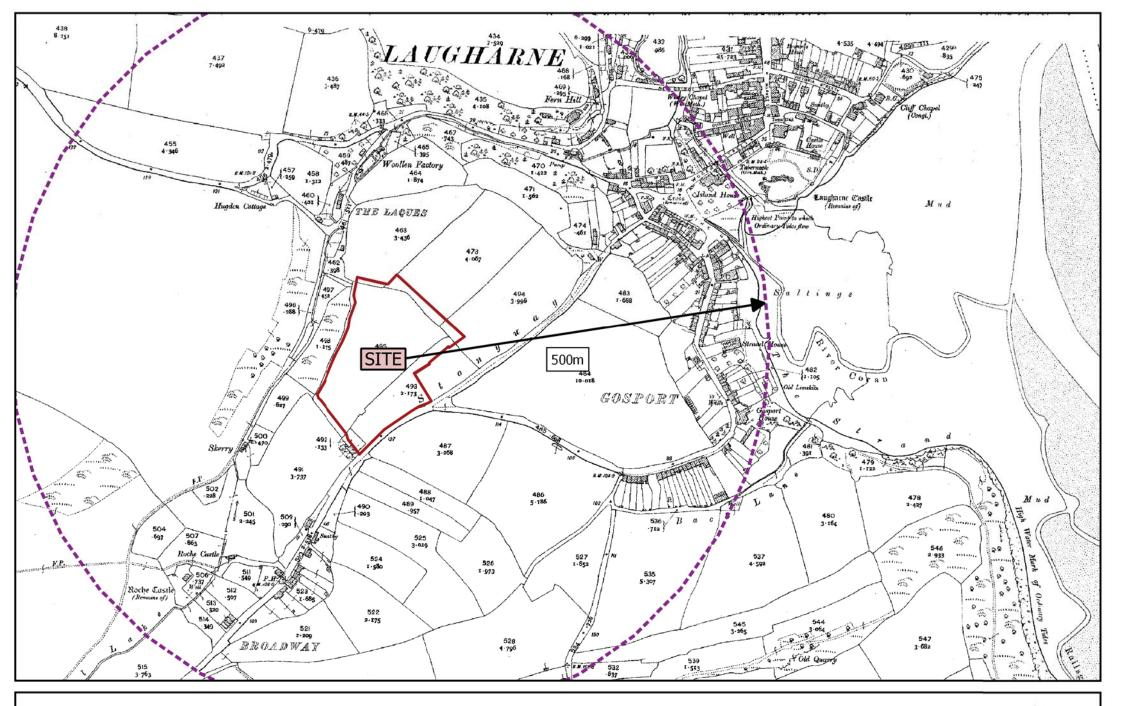
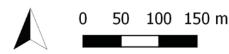


Figure 11: Location of proposed development site (red) against OS 1st revision map from circa 1900s; scale 1: 5,000





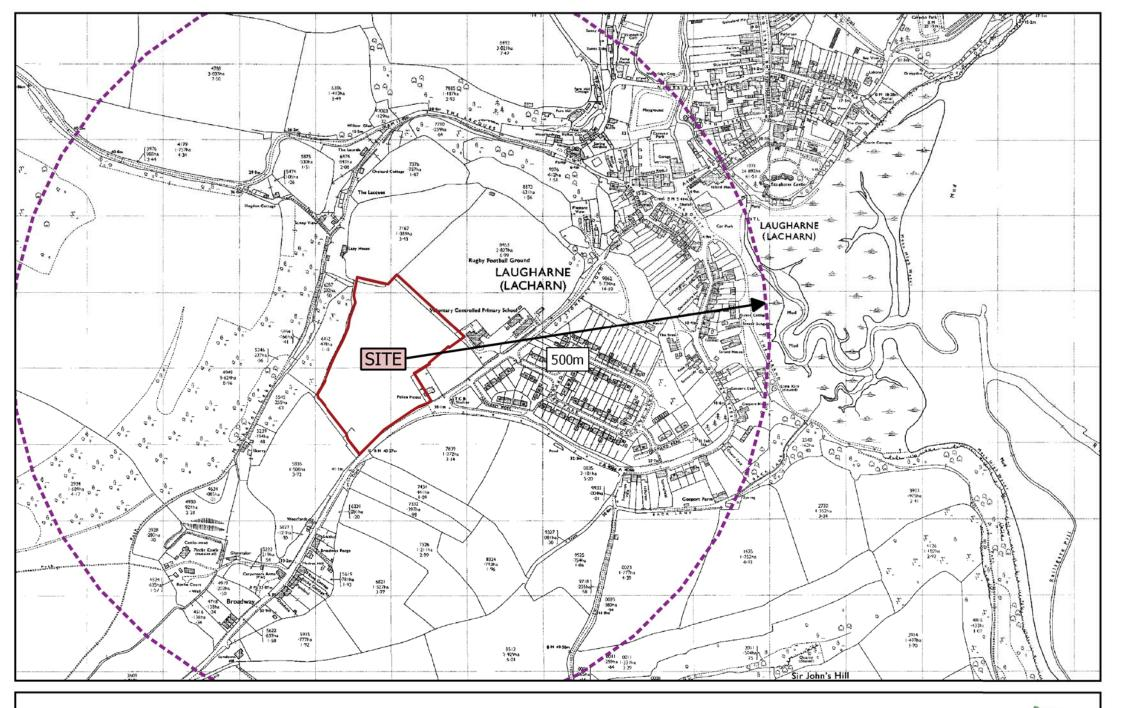


Figure 12: Location of proposed development site (red) against OS National Grid 1st edition map from circa 1950s; scale 1: 5,000





APPENDIX II:

Plates



Plate 1: Laugharne Castle, view from the southwest river bank; shot facing NW.



Plate 2: Laugharne Castle and surrounding areas, view from the south, shot facing N.



Plate 3: Dylan Thomas' statue located facing the Taf estuary; shot facing SE.



Plate 4: Looking over Laugharne from Orchard Park Estate; shot facing NE.



Plate 5: General views of site, from high point at western side; shot facing NW.



Plate 6: General views of site, from high point at western side; shot facing NE.



Plate 7: General views of site, from high point at western side; shot facing SE.



Plate 8: General views of site, from high point at western side; shot facing S.



Plate 9: General views of site, from high point at western side; shot facing SW.



Plate 10: General views of site, from southern boundaries; shot facing N.



Plate 11: General views of surrounding borough of Roche, from southern boundaries of site; shot facing S.



Plate 12: General views of surrounding area of The Hugden, from eastern boundaries of site; shot facing W.



Plate 13: General views of site, from central area; shot facing E.



Plate 14: General views of site, from central area; shot facing NW.



Plate 15: General views of site and Rugby ground and school to the north, from central area; shot facing N.



Plate 16: General views of site and surrounding dwellings to the east; shot facing E.



Plate 17: General views of site and surrounding fields to the west; shot facing W.



Plate 18: General views of site and surrounding fields to the northwest; shot facing NW.



Plate 19: General view of steep, tree-covered valley at the western boundary of site; shot facing N.



Plate 20: General view of steep, tree-covered valley at the western boundary of site; shot facing S.



Plate 21: General views of Orchard Park Estate, to the east from site; shot facing E.



Plate 22: General views of Orchard Park Estate, to the east from site; shot facing NE.



Plate 23: General views of historic core of Laugharne, to the east from site; shot facing SW.



Plate 24: General views of historic core of Laugharne, to the east from site; shot facing NE.



Plate 25: General views of historic core of Laugharne, to the east from site; shot facing N.



Plate 26: General views of historic core of Laugharne, to the east from site; shot facing S.



Plate 27: Black and white vertical aerial photograph taken by the RAF on 07/07/1946 centred on SN30381087 at a scale of 1:10000. File Reference: 106G/UK/1625/1185. Catalogue Number: C716227

Description :. The photograph includes part of Laugharne Township community in Carmarthenshire.

(© Copyright Reserved; contact RCAHMW for details)

Archaeology Wales

APPENDIX III:

Tables with Designated sites within 1km, and non-designated sites within 500m from development area.

Land Adjacent to Laugharne VCP School, Laugharne (Carmarthenshire)

Events

| PRN | NAME | SITE TYPE |
|--------|----------------------------------|-------------------------|
| 102739 | Roche Court, Broadway, Laugharne | Watching Brief |
| 39283 | Causeway Farm W/12/1384 | Tir Gofal Farm Visit |

Registered Historic Landscapes

REF No NAME
HLW (D) 9 Taf and Tywi Estuary

Historic Landscape Character Areas

| ID of HLC | NAME | FEATURE | PRN | ACCURACY | COMPILER | COMPILEDON |
|-----------|--|----------------------------|-------|----------|----------|------------|
| 136 | LAUGHARNE SALTMARSH | Historic landscape area | 40168 | Good | HW | 17/02/2000 |
| 138 | SIR JOHN'S HILL | Historic landscape area | 40170 | Good | HW | 17/02/2000 |
| 147 | LAUGHARNE PARISH, PENDINE AND LLANDDOWROR | Historic landscape area | 40179 | Good | HW | 17/02/2000 |
| 148 | THE HUGDEN | Historic landscape area | 40180 | Good | HW | 17/02/2000 |
| 149 | LAUGHARNE TOWN AND BROADWAY | Historic landscape area | 40181 | Good | HW | 17/02/2000 |
| 150 | DELACORSE | Historic landscape area | 40182 | Good | HW | 17/02/2000 |

Scheduled Ancient Monuments

| SAM No | NAME | EASTING | NORTHING | TYPE | PERIOD | CLASS | PAI DATE |
|--------|------------------|---------|----------|--------|----------|---------|------------|
| CM003 | Laugharne Castle | 230213 | 210754 | Castle | Medieval | Defence | 03/11/2015 |

Listed Buildings

| NUMBER | NAME | REFERENCE | EASTINGS | NORTHINGS | LISTED | AMENDED | GRADE | PERIOD | PRN |
|--------|--|------------|----------|-----------|------------|------------|-------|---------------|-------|
| 9630 | CROSS,THE GRIST | 21/A/10(2) | 230061 | 210725 | 25/09/1986 | 25/09/1986 | II | Medieval | 2170 |
| 9654 | SECTION OF BOUNDARY WALLS AROUND CASTLE GROUNDS RUNNING SW.FROM OUTER GATEHOUSE, MARKET STREET | 21/A/34(2) | 230167 | 210774 | 25/09/1986 | 25/09/1986 | II | Medieval | 14298 |
| 9652 | OUTER GATEHOUSE TO LAUGHARNE CASTLE,MARKET ST. | 21/A/32(2) | 230202 | 210794 | 25/09/1986 | 25/09/1986 | 1 | Medieval | 14297 |
| 9653 | LAUGHARNE CASTLE, MARKET STREET | 21/A/33(2) | 230217 | 210752 | 30/11/1966 | 25/09/1986 | 1 | dieval/Post-N | 2156 |
| 9629 | GOSPORT HOUSE, GOSPORT STREET | 21/A/9(2) | 230165 | 210437 | 25/09/1986 | 25/09/1986 | II | Post-Med | |
| 9668 | BALL COURT, THE STRAND | 21/A/48(2) | 230190 | 210475 | 25/09/1986 | 25/09/1986 | II | Post-Med | |
| 9667 | STRAND HOUSE, THE STRAND | 21/A/47(2) | 230156 | 210534 | 30/11/1966 | 25/09/1986 | II | Post-Med | |
| 9666 | THE STRAND, THE STRAND | 21/A/46(2) | 230148 | 210622 | 25/09/1986 | 25/09/1986 | II | Post-Med | |
| 9672 | BOUNDARY WALL TO ISLAND HOUSE,WOGAN STREET | 21/A/52(2) | 230156 | 210716 | 25/09/1986 | 25/09/1986 | II | Post-Med | |
| 9656 | GAZEBO IN GROUNDS OF LAUGHARNE CASTLE,MARKET STREET | 21/A/36(2) | 230255 | 210744 | 25/09/1986 | 25/09/1986 | II | Post-Med | |
| 9671 | ISLAND HOUSE, WOGAN STREET | 21/A/51(2) | 230123 | 210749 | 25/09/1986 | 25/09/1986 | II | Post-Med | |
| 9673 | GARAGE TO ISLAND HOUSE, WOGAN STREET | 21/A/53(2) | 230135 | 210760 | 25/09/1986 | 25/09/1986 | II | Post-Med | |
| 9655 | SECTION OF BOUNDARY WALLS AROUND CASTLE GROUNDS RUNNING E.FROM OUTER GATEHOUSE, MARKET STREET BOUNDARY WALL TO W.OF CASTLE | 21/A/35(2) | 230266 | 210761 | 25/09/1986 | 25/09/1986 | II | Post-Med | |
| 9658 | HOUSE,INCLUDING GATED ENTRANCE, MARKET STREET | 21/A/38(2) | 230197 | 210813 | 25/09/1986 | 25/09/1986 | II | Post-Med | |
| 9657 | CASTLE HOUSE, MARKET STREET | 21/A/37(2) | 230212 | 210813 | 30/11/1966 | 25/09/1986 | II* | Post-Med | |
| 9651 | SEA VIEW,MARKET LANE | 21/A/31(2) | 230277 | 210832 | 25/09/1986 | 25/09/1986 | II | Post-Med | |
| 9622 | FERN HILL,THE BUTTS | 21/A/1(2) | 229943 | 210833 | 25/09/1986 | 25/09/1986 | II | Post-Med | |
| 9659 | TOWN HALL, MARKET STREET | 21/A/39(2) | 230206 | 210838 | 12/03/1951 | 25/09/1986 | * | Post-Med | |

| 9664 | GLOBE HOUSE (INCLUDING SB & RB GLEED, BUTCHER'S SHOP) MARKET STREET | 21/A/44(2) | 230188 | 210840 | 25/09/1986 | 25/09/1986 | II | Post-Med |
|------|--|------------|--------|--------|------------|------------|-----|----------|
| 9663 | GWALIA,MARKET STREET | 21/A/43(2) | 230188 | 210850 | 25/09/1986 | 25/09/1986 | II | Post-Med |
| 9662 | MANCHESTER HOUSE, MARKET STREET | 21/A/42(2) | 230187 | 210857 | 25/09/1986 | 25/09/1986 | II | Post-Med |
| 9660 | NO.2 MARKET STREET | 21/A/40(2) | 230206 | 210860 | 25/09/1986 | 25/09/1986 | II | Post-Med |
| 9626 | FERNHILL COTTAGE, DEAD MAN'S LANE | 21/A/6(2) | 229973 | 210864 | 25/09/1986 | 25/09/1986 | II | Post-Med |
| 9661 | NO.3 MARKET STREET | 21/A/41(2) | 230206 | 210867 | 25/09/1986 | 25/09/1986 | II | Post-Med |
| 9665 | CORAN BRIDGE, NEWBRIDGE STREET | 21/A/45(2) | 230092 | 210868 | 25/09/1986 | 25/09/1986 | II | Post-Med |
| 9670 | NEW THREE MARINERS P.H. VICTORIA STREET | 21/A/50(2) | 230204 | 210883 | 25/09/1986 | 25/09/1986 | II | Post-Med |
| 9669 | VICTORIA HOUSE, VICTORIA STREET | 21/A/49(2) | 230253 | 210887 | 25/09/1986 | 25/09/1986 | II | Post-Med |
| 9639 | CORRAN BOOKS (FORMERLY THE SHIP & CASTLE P.H.) KING STREET | 21/A/19(2) | 230185 | 210905 | 25/09/1986 | 25/09/1986 | II | Post-Med |
| 9640 | MANSE,KING STREET | 21/A/20(2) | 230184 | 210916 | 25/09/1986 | 25/09/1986 | II | Post-Med |
| 9638 | BROWN'S HOTEL,KING STREET | 21/A/18(2) | 230208 | 210919 | 30/11/1966 | 25/09/1986 | II | Post-Med |
| 9641 | PELICAN,KING STREET | 21/A/21(2) | 230183 | 210924 | 25/09/1986 | 25/09/1986 | II | Post-Med |
| 9637 | ELM HOUSE,KING STREET | 21/A/17(2) | 230205 | 210942 | 25/09/1986 | 25/09/1986 | II | Post-Med |
| 9636 | THE PINES,INCLUDING ORIEL EVANS BOOKSHOP, KING STREET | 21/A/16(2) | 230204 | 210953 | 25/09/1986 | 25/09/1986 | II | Post-Med |
| 9635 | EXETER HOUSE,INCLUDING ORIEL EVANS BOOKSHOP, KING STREET | 21/A/15(2) | 230203 | 210959 | 25/09/1986 | 25/09/1986 | II | Post-Med |
| 9642 | GAINSFORD HOUSE,KING STREET | 21/A/22(2) | 230177 | 210962 | 25/09/1986 | 25/09/1986 | II | Post-Med |
| 9643 | OSBORNE HOUSE,KING STREET | 21/A/23(2) | 230175 | 210975 | 25/09/1986 | 25/09/1986 | II | Post-Med |
| 9736 | TELEPHONE CALL-BOX | 15:14/17 | 230191 | 210986 | 13/05/1988 | 13/05/1988 | II | Post-Med |
| 9644 | MINERVA,KING STREET | 21/A/24(2) | 230174 | 210987 | 25/09/1986 | 25/09/1986 | II | Post-Med |
| 9628 | DYLAN THOMAS'S TOOL-SHED STUDY,DYLAN'S WALK | 21/A/8(2) | 230563 | 210990 | 07/10/1968 | 25/09/1986 | II | Post-Med |
| 9645 | REDFORD HOUSE,KING STREET | 21/A/25(2) | 230172 | 210995 | 25/09/1986 | 25/09/1986 | II | Post-Med |
| 9646 | GROVE HOUSE,KING STREET | 21/A/26(2) | 230170 | 211007 | 25/09/1986 | 25/09/1986 | II | Post-Med |
| 9647 | ABERCORAN HOUSE,KING STREET | 21/A/27(2) | 230166 | 211020 | 25/09/1986 | 25/09/1986 | II | Post-Med |
| 9648 | TEMPERANCE HOUSE, KING STREET | 21/A/28(2) | 230163 | 211029 | 25/09/1986 | 25/09/1986 | II | Post-Med |
| 9649 | VICARAGE,KING STREET | 21/A/29(2) | 230158 | 211044 | 25/09/1986 | 25/09/1986 | II | Post-Med |
| 9634 | DRAGON PARK,KING STREET | 21/A/14(2) | 230184 | 211055 | 30/11/1966 | 25/09/1986 | II | Post-Med |
| 9650 | GREAT HOUSE,KING STREET | 21/A/30(2) | 230150 | 211061 | 30/11/1966 | 25/09/1986 | II* | Post-Med |
| 9633 | ROSETTA,KING STREET | 21/A/13(2) | 230170 | 211067 | 30/11/1966 | 25/09/1986 | II | Post-Med |
| 9632 | MOIR HOUSE,KING STREET | 21/A/12(2) | 230169 | 211080 | 30/11/1966 | 25/09/1986 | II | Post-Med |
| | | | | | | | | |

| 9631 | THE LIMES,KING STREET | 21/A/11(2) | 230169 | 211090 | 30/11/1966 | 25/09/1986 | II | Post-Med |
|------|-------------------------------|------------|--------|--------|------------|------------|----|----------|
| 9625 | CLIFTON HOUSE, CLIFTON STREET | 21/A/5(2) | 230166 | 211125 | 30/11/1966 | 25/09/1986 | II | Post-Med |

DAT HER DATA

| PRN | NAME | TYPE | PERIOD Medieval / | EASTING | NORTHING | NGR | UPDATE | ROW ID |
|-------|---------------------------|-----------------------------------|--------------------------|---------|----------|--------------|------------|--------|
| 2169 | Mariner's Chapel | Chapel | Post- Medieval | 230148 | 210637 | SN301107 | 25/03/2015 | 129505 |
| 2170 | The Grist | Cross | Medieval | 230061 | 210725 | SN3006110725 | 25/03/2015 | 129517 |
| 2171 | Orchard Park | Cist | Bronze Age | 230040 | 210470 | SN30041047 | 25/03/2015 | 129528 |
| 3916 | The Hugden | Flinworking site Castle, Manor | Prehistoric | 229300 | 210500 | SN293105 | | |
| 5070 | Roche Castle | House, Moated Homestead | Medieval | 229430 | 210220 | SN29431022 | 25/03/2015 | 149411 |
| 6686 | Strand House | Dwelling | Post- Medieval | 230156 | 210534 | SN3015610534 | 25/03/2015 | 155972 |
| 12647 | Laugharne Corn Mill | Corn Mill | Medieval Medieval / | 230000 | 210700 | SN300107 | 25/03/2015 | 119760 |
| 14298 | Laugharne Castle | Boundary Wall | Post- Medieval | 230100 | 210700 | SN301107 | 25/03/2015 | 121526 |
| 20652 | The Mill | Mill | Post- Medieval | 230080 | 210750 | SN30081075 | 25/03/2015 | 128360 |
| 21539 | Common Pound | Pound | Post- Medieval | 230090 | 210830 | SN30091083 | 25/03/2015 | 129339 |
| 21547 | Tabernable, Woogan Street | Chapel | Post- Medieval | 230130 | 210760 | SN30131076 | 25/03/2015 | 129348 |
| 21548 | Roche Cockpit | Cockpit | Post- Medieval | 229500 | 210300 | SN295103 | 25/03/2015 | 129349 |
| 21549 | Roche Corn Mill | Corn Mill | Post- Medieval | 229500 | 210300 | SN295103 | 25/03/2015 | 129350 |
| 21670 | Broadway | Rubbing Stone | Post- Medieval | 229640 | 210060 | SN29641006 | 30/10/2015 | 129484 |
| 21671 | The Lacques Mill | Woollen Mill | Post- Medieval | 229680 | 210790 | SN29681079 | 25/03/2015 | 129485 |

| 21678 | The Strand Warehouse | Warehouse | Post- Medieval | 230180 | 210470 | SN30181047 | 25/03/2015 | 129492 |
|--------|----------------------------------|--------------------------|-------------------|--------|--------|--------------|------------|--------|
| 21679 | Stonyway Road | Dwelling | Post- Medieval | 230010 | 210690 | SN30011069 | 25/03/2015 | 129493 |
| 22785 | Roche Castle | Blacksmiths Workshop | Post- Medieval | 229610 | 210270 | SN29611027 | 25/03/2015 | 130719 |
| 22786 | Broadway | Public House | Post- Medieval | 229540 | 210230 | SN2954010230 | 25/03/2015 | 130720 |
| 25076 | Gosport House | Dwelling | Post- Medieval | 230165 | 210437 | SN3016510437 | 25/03/2015 | 133247 |
| 25077 | Island House | Dwelling | Post- Medieval | 230120 | 210740 | SN30121074 | 25/03/2015 | 133248 |
| 25269 | Fern Hill | Dwelling | Post- Medieval | 229943 | 210833 | SN2994310833 | 25/03/2015 | 133458 |
| 25270 | Fernhill Cottage | Dwelling | Post- Medieval | 229973 | 210864 | SN2997310864 | 25/03/2015 | 133460 |
| 25288 | The Strand | Dwelling | Post- Medieval | 230148 | 210622 | SN3014810622 | 25/03/2015 | 133479 |
| 25289 | Laugharne Ball Court | Warehouse | Post- Medieval | 230190 | 210475 | SN3019010475 | 25/03/2015 | 133480 |
| 25292 | Island House - garage & boundary | Boundary Wall, Garage | Post- Medieval | 230123 | 210749 | SN3012310749 | 25/03/2015 | 133484 |
| 29986 | Laugharne Strand | Landing Point | Unknown | 230100 | 210500 | SN301105 | 25/03/2015 | 137635 |
| 61945 | Garage to Island House | Garage | Post- Medieval | 230135 | 210760 | SN3013510760 | 25/03/2015 | 155448 |
| 103055 | Gosport farm | Building | Post- Medieval | 230120 | 210360 | SN30121036 | | |
| 109214 | Roche Court | Wall | Medieval | 229470 | 210210 | SN29471021 | | |

RCAHMW DATA

| NPRN | NMRW NAME | NGR | EASTING | NORTHING |
|-------|-----------------------------|------------|----------------|----------|
| 17163 | Butchers Arms, Wogan Street | SN301107 | 230100 | 210700 |
| 17235 | Corporation Arms | SN30111062 | 230110 | 210620 |
| 17329 | Fern Hill | SN29941083 | 229943 | 210833 |
| 17330 | Fernhill Cottage | SN29971086 | 229973 | 210864 |

| 17397 | Gosport House | SN30161043 | 230165 | 210437 | |
|--------|----------------------------------|--------------|--------|--------|--|
| 17398 | 1-2 Gosport Street | SN30121062 | 230120 | 210620 | |
| 17457 | Island House | SN30121075 | 230120 | 210740 | |
| 17829 | The Strand | SN30141062 | 230148 | 210622 | |
| 17830 | Strand House | SN30151053 | 230156 | 210534 | |
| 17900 | Water Street | SN300107 | 230000 | 210700 | |
| 31614 | Island House - garage & boundary | SN301107 | 230123 | 210749 | |
| 31630 | Newbridge Street - farm | SN301108 | 230100 | 210800 | |
| 32658 | Laugharne Ball Court | SN30191047 | 230190 | 210475 | |
| 96670 | Unknown | SN30141063 | 230140 | 210630 | |
| 266112 | Island House - garden | SN3013310729 | 230133 | 210729 | |
| 270386 | Pillbox, Llanstephen | SN30081070 | 230080 | 210700 | |
| 304186 | Roche Castle | SN29431024 | 229430 | 210220 | |
| 402843 | Rugby-Footbal Ground | SN298106 | 229800 | 210600 | |
| 417699 | Laugharne School | SN29831053 | 229830 | 210530 | |
| 417871 | Mariner's Chapel | SN3014810637 | 230148 | 210637 | |
| | | | | | |

Archaeology Wales

APPENDIX IV:

Dyfed Archaeological Trust HER gazetteer.



HISTORIC ENVIRONMENT RECORD INFORMATION

Prepared by Felicity Sage, Dyfed Archaeological Trust

Produced for Aurea Izquierdo Zamora from the Regional Historic Environment Record:

Dyfed Archaeological Trust, Corner House, 6 Carmarthen Street, Llandeilo, Carmarthenshire, SA19 6AE Tel (01558) 823131, Email <u>info@dyfedarchaeology.org.uk</u>

Pdf file produced - 28.03.17 - from DAT HER, **DAT enquiry number 904**.

Use of this information is subject to the terms and conditions of access to Welsh HER data published on DAT's website

www.dyfedarchaeology.org.uk

HISTORIC ENVIRONMENT FEATURES

Search criteria:

I would like a summary of non-designated sites registered at the regional HER, contained within 500m radius from the NGR: 229694 210526 (SN 29694 10526).

A search of the regional Historic Environment Record (HER) held by the Dyfed Archaeological Trust has identified the following historic environment features. These are listed and described below. Each feature is allocated a Primary Reference Number (PRN) that should be quoted in any correspondence. Where the identification of a site is not certain then all possible interpretations are given in the type field e.g. 'enclosure, henge'. Possible date ranges are also shown in this way in the period field. If a field contains no information then it is either not recorded, not known or not applicable for that site.

Please contact the HER if you have any further questions regarding this information, if you would like any of the sources followed up or if you have information that could improve these records in any way.

Source prefixes:

Ph = Published, historic (pre-1900)

Mh = Unpublished, historic

Pm/Mm = Published/Unpublished modern (post-1899)

Desc Text = Descriptive text.

GP/AP = Ground photograph/Aerial photograph.

All other source types should be self-explanatory; please contact the HER if you require assistance with them.

PRN 103055 NAME GOSPORT FARM
TYPE Building PERIOD Post-Medieval
NGR SN30121036 COMMUNITY Laugharne Township
CONDITION Not Known STATUS None
recorded EVIDENCE Documentary Evidence

SUMMARY

Small building identified on 1st edition Ordnance Survey map. However, it does not appear on 2nd edition Ordnance Survey map. Site now lies in woodland, present condition unknown. M Bell 07/2012

DESCRIPTION

SOURCES OTHER SOURCES

Map 1889 Ordnance Survey 1st edition Carmarthenshire

PRN 109214 NAME ROCHE COURT
TYPE WALL PERIOD MEDIEVAL
NGR SN29471021 COMMUNITY Laugharne Township
CONDITION DAMAGED STATUS None recorded EVIDENCE SUB
SURFACE DEPOSIT

SUMMARY

Features likely to be associated with Roche Castle.

DESCRIPTION

A faced stone wall likely to be associated with Roche Castle, Laugharne (PRN 5070) revealed during a watching brief in 2012 (PRN 102739). M. Shiner based on Ratty 2012.

SOURCES OTHER SOURCES

Report Ratty, S 2012 Roche Court, Broadway, Laugharne Carmarthenshire: Archaeological Watching Brief

PRN 12647 NAME LAUGHARNE
TYPE Corn Mill PERIOD Medieval
NGR SN300107 COMMUNITY Laugharne Township
CONDITION Not Known STATUS None
recorded EVIDENCE Documentary Evidence

SUMMARY

DESCRIPTION

Two place names close to med site, The mill + water St.

SOURCES Pm List RCAHM 1917 Carm No.181,p.66 Pm Map Rees,W 1932 S.Wales & Border in 14th c. SW Sheet **OTHER SOURCES**

PRN 14298 NAME LAUGHARNE CASTLE

TYPE Boundary Wall PERIOD Medieval, Post-Medieval

NGR SN301107 COMMUNITY Laugharne Township

CONDITION Near Intact STATUS listed building LB

2 EVIDENCE Structure

SUMMARY

DESCRIPTION

SOURCES Pm Desc Text CADW 1986 BSAHI Laugharne p.20 Mm List DAT 1991 CR PRN 2156, Laugharne Castle Mm File Many 1990 Application to extend Chandler's Cottage, Wogan Street DRF

OTHER SOURCES

PRN 20652 NAME MILL THE
TYPE Mill PERIOD Post-Medieval
NGR SN30081075 COMMUNITY Laugharne Township
CONDITION Not Known STATUS None recorded EVIDENCE Building

SUMMARY

DESCRIPTION

SOURCES Pm Map OS 1970 1,2500 SN3010 **OTHER SOURCES**

PRN 21539 NAME LAUGHARNE COMMON POUND
TYPE Pound PERIOD Post-Medieval
NGR SN30091083 COMMUNITY Laugharne Township
CONDITION Not Known STATUS None
recorded EVIDENCE Documentary Evidence

SUMMARY

DESCRIPTION

SOURCES Mh Map ? Tithe Map & Apport, Laugharne Township Ph Schedule No.326 Common Pound **OTHER SOURCES**

PRN 21547 NAME WOGAN STREET; TABERNABLE
TYPE Chapel PERIOD Post-Medieval
NGR SN30131076 COMMUNITY Laugharne Township

CONDITION Destroyed, Damaged **STATUS** *None recorded* **EVIDENCE**, Building

SUMMARY

Site of Methodist chapel built in 1833 and rebuilt in 1872. Locally there is a suggestion that the chapel was situated over a crypt that was later used as a meeting room. It has not been possible to substantiate this as the chapel was demolished in late 1980s and its site is now occupied by public toilets. (PP from Arfrodir site visit 1/6/2010)

DESCRIPTION

"From that chapel" i.e. PRN 2169 "they" i.e. the Calvinistic Methodists "removed to the one they now possess by the island House in Wogan street". M Cutis 1880 Ants of Laugharne p.102 Still in use c.40 years ago. Demolished. Public toilets now on site of. JI 1985

SOURCES Ph Mention Curtis,M 1880 Ants.of Laugharne

p.102:158:165:172 Mm List DAT 1985 SRF

Pm Map OS 1907 Carm XLV SW

Mm List DAT 1985 CR 2169, Mariner's Chapel used by Calvinistic

Methodists before moving here

OTHER SOURCES

PRN 21548 NAME ROCHE
TYPE Cockpit PERIOD Post-Medieval
NGR SN295103 COMMUNITY Laugharne Township
CONDITION Not Known STATUS None
recorded EVIDENCE Documentary Evidence

SUMMARY

DESCRIPTION

18thC cockpit. Curtis 1880 p.92 No trace of the cockpit. JI 1985

SOURCES Pm Mention Butler, LAS 1962 Carm. Ant Vol. 4: p.14 Ph Mention Curtis, M 1880 Ants. of Laugharne p.92 Mm List DAT 1985 CR 5070, Roche Castle: 21549, 18th C Corn mill

OTHER SOURCES

PRN 21549 NAME ROCHE
TYPE Corn Mill PERIOD Post-Medieval
NGR SN295103 COMMUNITY Laugharne Township
CONDITION Not Known STATUS None
recorded EVIDENCE Documentary Evidence

SUMMARY

DESCRIPTION

18thC gristmill near site of Roche Castle + probably using the pond of the castle. Butler 1962 No trace of the gristmill. JI 1985

SOURCES Pm Mention Butler,LAS 1962 Carm.Ant Vol.4.p.14 Ph Mention Curtis,M 1880 Ants.of Laugharne p.91 Mm List DAT 1985 CR 5070,Roche Castle,21548,18thC Cockpit Mm List DAT 1985 SRF **OTHER SOURCES**

PRN 21670 NAME BROADWAY

TYPE Rubbing Stone PERIOD Post-Medieval

NGR SN29641006 COMMUNITY Laugharne Township

CONDITION Intact STATUS None recorded EVIDENCE Structure

SUMMARY

DESCRIPTION

Observed in adjoining field to 3917 but not inspected more closely. Seemingly about 1m high boulder. In middle of pasture field and used for cattle rubbing. JI 1985

SOURCES Mm GP DAT 1985 SMR 80-23 Mm List DAT 1985 SRF

OTHER SOURCES

PRN 21671 NAME THE LACQUES

TYPE Woollen Mill PERIOD Post-Medieval

NGR SN29681079 COMMUNITY Laugharne Township

CONDITION Not Known STATUS None recorded EVIDENCE Building

SUMMARY

19th century woollen factory shown on the 2nd edition OS map. It is now believed to be in domestic use. It was investigated during the Cadw Woollen Mills project (2015-17). (H. Pritchard, 2017).

DESCRIPTION

SOURCES Pm Map OS 1907 6" Carm XLV.SW **OTHER SOURCES**

PRN 21678 NAME THE STRAND

TYPE Warehouse PERIOD Post-Medieval

NGR SN30181047 COMMUNITY Laugharne Township

CONDITION Damaged STATUS None recorded EVIDENCE Building

SUMMARY

DESCRIPTION

SOURCES Mm GP DAT 1985 SMR 80-17:80-18 **OTHER SOURCES**

PRN 21679 NAME STONYWAY ROAD

TYPE Dwelling PERIOD Post-Medieval

NGR SN30011069 COMMUNITY Laugharne Township

CONDITION Damaged **STATUS** *None recorded* **EVIDENCE** Building

SUMMARY

Recorded as a dwelling in Laugharne township in poor condition. RPS August 2001

DESCRIPTION

SOURCES Mm GP DAT 1985 SMR 80-19: 80-20 **OTHER SOURCES**

PRN 2169 NAME MARINERS CHAPEL
TYPE Chapel PERIOD Medieval, Post-Medieval
NGR SN301107 COMMUNITY Laugharne Township
CONDITION Not Known STATUS None
recorded EVIDENCE Documentary Evidence

SUMMARY

Site of late medieval chapel in Laugharne borough centre, `near the entrance to the castle, on land which is covered by the sea at high tides (RCAHM 1917, 66 no.180), therfore presumably on The Grist where `human remains' have appearntly been periodically found (Soulbsy 1983, 159). Its remains were still visible in the early 20th century when they were described by the RCAHM (1917, 66 no.180), but have now gone. NDL 2003

DESCRIPTION

SOURCES Pm Mention 1918 Transactions of the Carmarthenshire Antiquarian Society Vol.13,Pt.XXXV,p.48

Pm Mention 1923-4 Transactions of the Carmarthenshire Antiquarian Society Vol.17,Pt.XLIV,p.81

Ph Mention Curtis, M 1880 Antiquities of Laugharne Pg 131-2

Mm List DAT 1983 CR 10550-Mediaeval town

Mm List DAT 1985 SRF

Mm List DAT 1985 CR 21547, Wogan St. Chapel

Pm Desc Text Delaney & Soulsby 1975 Hist. Towns, Carm Nos. 5. 2. 5, 5. 3. 4

Pm Mention Gordon-Williams, JP 1931 Transactions of the Carmarthenshire Antiquarian Society Vol. 22, p. 54

Mm AP Oblique James, TA 1979 James, TA-AP-SN3010 Colour slide

Mm Desc Text Ludlow, ND 2002 Cadw Early Medieval Ecclesiastical Sites

Project, Carmarthenshire, Part 1

Pm Map Ordnance Survey 1907 6" Carm XLV NW

Mm List Ordnance Survey 1967 SN31 SW15

Pm List RCAHM 1917 Carmarthenshire No.180,p.66

Pm Map Rees, W 1932 South Wales & Border in 14th century SW Sheet

OTHER SOURCES

// EVIDENCE Structure

Report Curtis, M 1880 2169.pdf

PRN 2170 NAME GRIST THE
TYPE Cross PERIOD Medieval
NGR SN3006110725 COMMUNITY Laugharne Township
CONDITION Restored STATUS listed building 9630

SUMMARY

A c.1.23m diameter by 0.22m high circular socket-stone containing a modern cross standing on top of a 0.8m high cylindrical mortared stone rubble plinth in an open space known as "The Grist" in Laugharne. The socket stone, or cross base, was considered by the RCAHM in 1917 as being 'ancient'; the Ordnance Survey , in 1967, described the stone as 'probably medieval' and 'incorporated in the base of a modern market cross'. The stone, which resembles a millstone, may have its origins from the grist mill that once stood nearby and from which The Grist got its name. However, the area is still also known as Cross Square and the RCAHM considered that it may have only changed its name as a result of the removal of the original cross and shaft leaving only the circular stone base. The monument has Grade II listed building status. R Ramsey 2011.

DESCRIPTION

SOURCES Pm List 1910-11 TCASFC Vol.6,p.59-60 Pm Desc Text CADW 1986 BSAHI Laugharne p.6 Mm List DAT 1983 CR 10550-Mediaeval town Pm Desc Text Delaney & Soulsby 1975 Hist.Towns,Carm Nos.5.2.6,5.3.3 Pm Mention Eyre-Evans,G 1934 TCASFC Vol.25,p.50 Pm Desc Text Laugharne School 1925 Laugharne, Local History and Folk Lore p.30

Mm List OS 1967 SN31 SW16

Pm Desc Text RCAHM 1917 Vol.5 County of Carmarthen p.66

Pm List RCAHM 1917 Carm No.181,p.66

Pm Map Rees, W 1932 S. Wales & Border in 14th c. SW Sheet

Pm List Thomas, DM 1918 TCASFC Vol.13, Pt. XXXIV, p. 11

Pm Mention Treherne, GGT 1907 Arch. Camb 6th Series, Vol. 7, p. 274

OTHER SOURCES

PRN 2171 NAME ORCHARD PARK
TYPE Cist PERIOD Bronze Age

NGR SN30041047 COMMUNITY Laugharne Township

CONDITION Destroyed **STATUS** *None recorded* **EVIDENCE** Structure

SUMMARY

No archaeological traces of a monument exist in the area indicated by the grid reference, nor are there any other features in the immediately surrounding area. Site built over and destroyed. NB. 2001.

DESCRIPTION

SOURCES Mm Desc Text Bestley,N 2001 Prehistoric Funerary and Ritual Sites Project West Carmarthenshire 2000-2001 SMR Library Mm Plan Carm.DC 1984 DRF Planning application Mm Desc Text DAT 1985 DRF copy of 1951 report in Carm.Ant. Pm Desc Text Jones,JF 1951 Carm.Ant Vol.2,Pt.III,p.57-8 Mm List OS 1967 SN31 SW17 Pm Mention Savory,HN 1960 Carm.Ant Vol.2,Pt.II,p.53

OTHER SOURCES

PRN 22785 NAME ROCHE CASTLE

TYPE Blacksmiths Workshop PERIOD Post-Medieval

NGR SN29611027 COMMUNITY Laugharne Township

CONDITION Not Known STATUS None

recorded EVIDENCE Documentary Evidence

SUMMARY

DESCRIPTION

SOURCES Pm Map OS 1907 6" Carm XLV SW **OTHER SOURCES**

PRN 22786 NAME BROADWAY?

TYPE Public House PERIOD Post-Medieval

NGR SN2954010230 COMMUNITY Laugharne Township

CONDITION Not Known STATUS None

recorded EVIDENCE Documentary Evidence

SUMMARY

DESCRIPTION

SOURCES Pm Map OS 1907 6" Carm XLV SW **OTHER SOURCES**

PRN 25076 NAME GOSPORT HOUSE
TYPE Dwelling PERIOD Post-Medieval
NGR SN3016510437 COMMUNITY Laugharne Township
CONDITION Restored STATUS listed building 9629
// EVIDENCE Building

SUMMARY

Historic dwelling described by Francis Jones in 1987. RPS September 2001

DESCRIPTION

SOURCES Pm Desc Text CADW 1986 BSAHI Laugharne p.6

Ph Desc Text Curtis,M 1880 The Antiquities of Laugharne,Pendine and their Neighbourhoods 2nd Edition,p.164

Pm Desc Text David, EA 1904 Guide to Laugharne and Pendine p.26-7

Pm Desc Text Jones, F 1987 Historic Carmarthenshire Homes p.98

Pm Desc Text Laugharne School 1925 Laugharne Local History and Folk Lore p.25

OTHER SOURCES

PRN 25077 NAME ISLAND HOUSE

TYPE Dwelling PERIOD Post-Medieval

NGR SN30121074 COMMUNITY Laugharne Township

CONDITION Intact STATUS listed building LB 2 EVIDENCE Building

SUMMARY

Historic dwelling described by Francis Jones in 1987. RPS September 2001

DESCRIPTION

SOURCES Mh Desc Text Cawdor Golden Grove Books II, Adv. Cards Pm Desc Text CADW 1986 BSAHI Laugharne p.29

Ph Desc Text Curtis,M 1880 The Antiquities of Laugharne,Pendine and their Neighbourhoods 2nd Edition,p.92

Pm Desc Text Jones, F 1987 Historic Carmarthenshire Homes p.98, Illustration

Pm Desc Text Laugharne School 1925 Laugharne Local History and Folk Lore p.47

Pm Desc Text Lloyd, Sir JE A History of Carmarthenshire Vol. I, p. 238 OTHER SOURCES

PRN 25269 NAME FERN HILL

TYPE Dwelling **PERIOD** Post-Medieval

NGR SN2994310833 COMMUNITY Laugharne Township

CONDITION Intact STATUS listed building 9622 II EVIDENCE Building

SUMMARY

Dwelling in Laugharne Township. RPS September 2001

DESCRIPTION

SOURCES Pm Desc Text CADW 1986 BSAHI Laugharne p.1 **OTHER SOURCES**

PRN 25270 NAME FERNHILL COTTAGE

TYPE Dwelling PERIOD Post-Medieval

NGR SN2997310864 COMMUNITY Laugharne Township

CONDITION Intact STATUS listed building 9626 II EVIDENCE Building

SUMMARY

Dwelling in Laugharne Township. RPS September 2001

DESCRIPTION

SOURCES Ph Map Beddoe Hughes, E 1834 A Survey of Lands belonging to the Corporation of Laugharne in the County of Carmarthen, 1834 Pm Desc Text CADW 1986 BSAHI Laugharne p.4

OTHER SOURCES

PRN 25288 NAME THE STRAND

TYPE Dwelling PERIOD Post-Medieval

NGR SN3014810622 COMMUNITY Laugharne Township

CONDITION Intact STATUS listed building 9666 II EVIDENCE Building

SUMMARY

Dwelling in Laugharne Township. RPS September 2001

DESCRIPTION

SOURCES Pm Desc Text CADW 1986 BSAHI Laugharne p.26 **OTHER SOURCES**

PRN 25289 NAME BALL COURT
TYPE Warehouse PERIOD Post-Medieval
NGR SN3019010475 COMMUNITY Laugharne Township
CONDITION Near Destroyed STATUS listed building 9668
// EVIDENCE Building

SUMMARY

DESCRIPTION

SOURCES Ph Map 1842 Parish of Laugharne Tithe Map
Pm Desc Text CADW 1986 BSAHI Laugharne p.27
Pm Desc Text Laugharne School 1925 Laugharne Local History and Folk
Lore p.49
Ph Map OS 1891 Carmarthenshire XLV SW 1st Edition
OTHER SOURCES

PRN 25292 NAME ISLAND HOUSE
TYPE Boundary Wall , Garage PERIOD Post-Medieval
NGR SN3012310749 COMMUNITY Laugharne Township
CONDITION Restored STATUS listed building 9671
// EVIDENCE Structure

SUMMARY

DESCRIPTION

SOURCES Pm Desc Text CADW 1986 BSAHI Laugharne p.30 **OTHER SOURCES**

PRN 29986 NAME LAUGHARNE STRAND
TYPE Landing Point PERIOD Unknown
NGR SN301105 COMMUNITY Laugharne Township
CONDITION Not Known STATUS None
recorded EVIDENCE Documentary Evidence

SUMMARY

An area of possible maritime activity. The 1st and 2nd editions OS mark Laugharne Strand. It is an area of intertidal mud immediately in front of the buildings and plots of Gosport. The SMR base map shows this area to be covered by marsh. A. Gale Feb. 1995.

DESCRIPTION

SOURCES Mm Mention Gale, A 1995 Between Tides, A Coastal Survey of Carmarthen Bay: A Pilot Project

Ph Map OS 1888 Carms Sheet XLV.14 1st Ed,1:2500 Pm Map OS 1906 Carms Sheet XLV.14 2nd Ed, 1:2500

OTHER SOURCES

Page, N 1998 Coastal Survey 1997-98. Carmarthen Bay, Ginst Point to Loughor.

PRN 3916 NAME HUGDEN THE

TYPE Flint Working Site PERIOD Prehistoric

NGR SN293105 COMMUNITY Laugharne Township

CONDITION Not Known STATUS None recorded EVIDENCE Finds

SUMMARY

A flintworking site consisting of 2 circular scrapers, a borer - described as of 'standard type' (Gordon-Williams 1922-3, 2), several worked flakes and flint pebbles. The make-up of the collection does suggest tool and implement manufacture. NAP 2004.

DESCRIPTION

No trace of flints - most of the land is under rough pasture. Some strips are cultivated - no finds made. JI 1985

SOURCES Mm List DAT 1985 SRF

Report no.2004-53, ACA Reports

Pm Mention Gordon-Williams, JP 1922-3 TCASFC Vol.16, p.2
Pm Mention Gordon-Williams, JP 1925 TCASFC Vol.16, p.3
Mm List Hunter, R 197? Card Index Laugharne Township
Mm List Ordnance Survey 1967 SN21 SE15
Mm Desc Text Page, N 2004 Prehistoric Undefended Settlements Project,
Southwest Wales: A Review of the Lithic Evidence from the Regional SMR

OTHER SOURCES

PRN 5070 NAME ROCHE CASTLE: MACRELS

TYPE Castle ?, Manor House ?, Moated Homestead ? PERIOD Medieval NGR SN29431022 COMMUNITY Laugharne Township CONDITION Near Destroyed STATUS None recorded EVIDENCE Building

SUMMARY

All that remains of Roche Castle today is a single stone tower with small stretches of abutting walls projecting from it to the northeast and southeast. The tower and walls were heavily covered with ivy at the time of the site visit but some architectural details were observable such as a fragment of arched vaulting and the chamber within the circular tower. The castle was in a ruinous state by the early 17th century when it is recorded as being robbed of stone for the construction of the nearby mansion at Broadway. The Ordnance Survey map of 1831 shows a wall linking two towers on the south-western side of a flat platform area. Subsequent building development on the site, especially during the 1960s, has presumably destroyed much of the fabric of the original castle and its foundations. The castle lies on a platform that is terraced into a gentle southeast facing slope, the platform is still recognisable despite the presence of modern buildings and the effects of later landscaping. The site lies on the 40m contour. RR March 2009.

DESCRIPTION

Internal dimensions 210 x 160 (feet). Spurgeon, 1981

SOURCES Ph Mention 1852 Arch.Camb 2nd Series,Vol.3,p.135-6,258-71 Ph Desc Text 1865 Arch.Camb 3rd Series,Vol.11,p.233-5 Ph Desc Text 1866 Arch.Camb 3rd Series,Vol.12,p.478-81

Pm Desc Text 1914 Arch.Camb 6th Series, Vol. 14, p. 441-6

Pm Mention 1920-1 TCASFC Vol.14,p.23

Pm Mention 1925 TCASFC Vol.18,p.28

Pm Mention 1935 History of Carmarthenshire Edition, JE Lloyd, Vol. I, p. 287

Pm Desc Text Butler, LAS 1962 Carm. Ant Vol. 4, No. 1 & 2, p. 9-13

Mm File CDC 1991 Planning application to erect dwelling at Willow

Vale, Broadway, Laugharne DRF

Ph Desc Text Curtis, M 1880 Ants. of Laugharne p. 91-2, Illust.

Mm List DAT 1985 CR 21548-18th c. cockpit,21549-18thc. cornmill

Mm GP DAT 1985 SMR 80-8,80-9,80-10,80-11,80-12

Mm List DAT 1985 SRF

Mm List DAT 1985 DRF Annotated sketch, copy of Butler's survey

Pm List Hogg & King, AHA & DJC 1967 Arch. Camb Vol. 116, p. 120, map p. 80

Ph List Lewis, S 1833 Topog. Dict. Wales Laugharne

Mm File Many 1988 P.A. Construction of a Bungalow, O.S. 4930, Wilton

Vale, Laugharne DRF

Pm Mention Matthews, AW 1919 TCASFC Vol.14, Pt. XXXVII, p. 23

Mm AP Vertical Meridian Airmaps 1955 220-210 37589-90

Mm List OS 1975 SN21 SE21

Mm AP Vertical RAF 1946 106G-UK-1625 1186-7

Pm List RCAHM 1917 Carm No.177,p.63

Mm List RCAHM 1976 9c,CM

Pm Map Rees, W 1932 S. Wales & Border in 14th c. SW Sheet

Pm Mention Spurgeon, CJ 1978 Arch.in Wales p.18-29, Discussion paper

Pm List Spurgeon, CJ 1981 Med. Moated Sites in NW Europe Moated Sites in Wales, Fig. 2.8, p. 24, 29, 37, 56

OTHER SOURCES

Ramsey, R. Page, M. & Shobbrook, A. 2009 Scheduling enhancement project 2009: medieval minor defended sites

Article Shiner, M 2016 Recent archaeological discoveries in Carmarthenshire

PRN 61945 NAME GARAGE TO ISLAND HOUSE, WOGAN STREET

TYPE Garage **PERIOD** Post-Medieval

NGR SN3013510760 COMMUNITY Laugharne Township

CONDITION Not Known **STATUS** *listed building 9673*

// EVIDENCE Building

SUMMARY

Grade II listed garage

DESCRIPTION

SOURCES OTHER SOURCES

PRN 6686 NAME STRAND HOUSE

TYPE Dwelling PERIOD Post-Medieval

NGR SN3015610534 COMMUNITY Laugharne Township

CONDITION Intact STATUS listed building 9667 II EVIDENCE Building

SUMMARY

18th C. detached roughcast 3 storey slate roof central panelled door with fanlight.

DESCRIPTION

SOURCES Ph Map Beddoe Hughes,E 1834 A Survey of Lands belonging to the Corporation of Laugharne in the County of Carmarthen,1834 Pm Desc Text CADW 1986 BSAHI Laugharne p.26 Pm Desc Text Jones,F 1987 Historic Carmarthenshire Homes 199 Mm List RCAHM 1976 10c,CM

OTHER SOURCES

Archaeological data, from the Regional Historic Environment Record, supplied by The Dyfed Archaeological Trust in partnership with Local Authorities, Cadw and the partners of ENDEX DAT, 2011 (and in part Crown, 2011).

Archaeology Wales

APPENDIX V:

AW Written Scheme of Investigations



Archaeology Wales Ltd

Rhos Helyg, Cwm Belan, Llanidloes, Powys SY18 6QF

T: 01686 440371

E: info@arch-wales.co.uk

www.arch-wales.co.uk

WRITTEN SCHEME OF INVESTIGATION

FOR AN ARCHAEOLOGICAL APPRAISAL AT LAUGHARNE SCHOOL, LAUGHARNE, CARMARTHENSHIRE

Prepared for:

Sauro Architectural Design, on behalf of Mr and Mrs Paul Thomas

Project No: 2505

13th March 2017



Archaeology Wales Limited The Reading Room, Town Hall, Great Oak Street Llanidloes, Powys SY18 6BN Tel: +44 (0) 1686 440371

Email: admin@arch-wales.co.uk

| Contents | | Page | |
|---------------------------|---|------|--|
| Sum | nmary | 3 | |
| 1. | Introduction and planning background | 3 | |
| 2. | Development Details & Site Description | | |
| 3. | Objectives | | |
| 4. | The proposed archaeological work | | |
| 5. | Method Statement for a desk-top data gathering (Stage 1) | 6 | |
| 6. | The Site Visit (Stage 2) | | |
| 7. | Production of illustrated report and Deposition of site archive (Stage 3) | | |
| 8. | Staff | | |
| Additional Considerations | | | |
| 9. | Health and Safety | 9 | |
| 9.1. | | | |
| 9.2. | | | |
| 10 . | = | | |
| 11. | Quarty Correction | 10 | |
| 11.1 | 1. Professional standards | 10 | |
| 11.2 | 2. Project tracking | 10 | |
| 12. | Arbitration | 10 | |
| 13 . | References | 10 | |

Figure 1. Site location

Figure 2. Detailed plan of the site, showing areas of proposed investigation

Summary

This Written Scheme of Investigation (WSI) details the proposal for an Archaeological Appraisal associated with 'Development Scheme of 42 Residential Units' at Land adjacent to Laugharne Voluntary Controlled Primary School, at Laugharne, Carmarthenshire, SA33 4SQ centred on NGR SN 229694 210526. It has been prepared by Archaeology Wales Ltd for Sauro Architectural Designs, on behalf of Mr and Mrs Paul Thomas, prior to the proposed submission of a planning application.

The site lies within the 'Taf and Tywi Estuary', a Registered Historic Landscape, and close to the centre of medieval Laugharne, with the castle located less than 300m to the northeast. To the west of the proposed development area there is evidence for medieval field systems and a prehistoric flint working site. To the east, a Bronze Age cist burial.

Dyfed Archaeological Trust, in their capacity as archaeological advisors for Carmarthenshire County Council, consider there to be potential for archaeological deposits which extend into the proposed development area, and therefore has advised that an Archaeological Appraisal is committed to accompany any planning application associated with the proposed development.

All work will be undertaken in accordance with the standards and guidelines of the Chartered Institute for Archaeologists (2014).

1. Introduction and planning background

This WSI details the proposal for an Archaeological Appraisal to be undertaken in association with the proposed development of 'Development Scheme of 42 Residential Units' at Land adjacent to Laugharne Voluntary Controlled Primary School, at Laugharne, Carmarthenshire, SA33 4SQ centred on NGR SN 229694 210526 (Figure 1 and 2).

This WSI has been prepared by Aurea Izquierdo Zamora, Project Manager, Archaeology Wales Ltd (henceforth - AW) at the request of Sauro Architectural Design.

Dyfed Archaeological Trust Heritage Management Division (henceforth, DAT-HM), in their capacity as archaeological advisors for Carmarthenshire County Council (henceforth, CCC) has been consulted on the historic environment potential of the potential development area.

Accordingly, the regional Historic Environment Record, which contains over 50,000 entries of archaeological and historical interest, was consulted for the purposes of the Town and Country Planning (General Permitted Development) Order 1995. As a result, it was advised that insufficient information on the potential historic

environment resource is currently available to determine the application. Consequently, an appraisal of the historic environment will to determine if there is a historic environment dimension and constraint to a planning proposal.

On this basis, DAT-HM recommended that an Archaeological Appraisal is required to provide further information required by the planning process. This recommendation is in line with Planning Policy Wales, Section 6.5.2, Welsh Office Circular 60/96 – Planning and the Historic Environment – Archaeology, paragraphs 11 and 12.

This work will inform whether further assessment or evaluation will be required as part of the planning process.

All work will conform to the Standard and Guidance for Archaeological Desk Based Assessment (CIfA 2014) and be undertaken by suitably qualified staff to the highest professional standards. AW is a Registered Organisation with the CIfA.

2. Development Details & Site Description

The proposed 'Development Scheme of 42 Residential Units' is on pre-planning application phase. The proposed development area (henceforth, the 'site') is located within the southwest outskirts of Laugharne, Carmarthenshire, at a land adjacent to Laugharne Voluntary Controlled Primary School (Figure 2).

The parcel that comprises the site has an irregular shape, roughly orientated in a north to south axis, with measured area of 2.4ha. It is located at approximately 40m aOD, and centred on NGR SN 229694 210526. The site is bounded to the north by the Rugby Football Ground, to the east by Laugharne Voluntary Controlled Primary School and other residential development, to the south by the road A4066 and to the west by a local road that gives access to Mackerel Lake. The immediate vicinities are characterized by the core of Laugharne to the northeast, and cropped fields for agriculture in the surrounding areas (Figure 2).

The site, along with the rest of Laugharne, lies within the Registered Historic Landscape of 'Taf and Tywi Estuary', listed due to its Outstanding Historic Interest in Wales by Cadw and ICOMOS (1998). This littoral area lies across the north-east side of Carmarthen Bay, and comprises the east and west sides of the estuary mouths of the Rivers Taf, Tywi and Gwendraeth, with large areas of low lying marsh land. The whole area contains diverse evidence of activity from the prehistoric to the recent past and includes the Hugden medieval open field system on the low coastal ridge west of Laugharne (Dyfed Archaeological Trust 2017).

The site is also located close to the Laugharne Conservation Area, characterized mainly by the medieval core of the town (Carmarthenshire County Council 1972), with the Laugharne Castle (Scheduled Ancient Monument CM003) located less than 300m to the northeast.

To the west of the site there is evidence for medieval field systems and Roche Castle at Macrels (PRN 5070), today a single stone tower with small abutting walls and a Neolithic worked stone axe at Rochesland (PRN 11078). To the east of the site, a Bronze Age cist burial was recorded at Orchard Park (PRN 2171), although no archaeological traces of a monument exist in the area.

The records held at the regional HER suggest there to be potential for archaeological deposits which might extend into the proposed development area, and as such Dyfed Archaeological Trust consider that an Archaeological Appraisal is committed to accompany any planning application associated with the proposed development.

3. Objectives

The key objective of the archaeological appraisal is to provide a rapid and informed answer to the question whether there is a historic environment dimension that needs to be considered as part of the planning process, and whether this requirement should be clarified through further assessment or investigation.

The Archaeological Appraisal will assess the impact of the development proposals on the historic environment by means of a desk-top study and site visit. This will help inform future decision making, design solutions and potential mitigation strategies.

The appraisal will consider the potential of all aspects of the historic environment, as defined below in Section 4, no matter what form or period, including the potential for palaeoenvironmental deposits.

4. The proposed archaeological work

The historic environment appraisal is required to assess the whole of the indicated development area and should also consider the potential for historic assets outside this area, the significance of which may extend into the immediate search area. The resulting report should provide information which is sufficiently detailed to protect historic environment interests and allow for informed decisions to be made in the ongoing planning processes.

This work should include the following key elements which should be carried out in the following order:

- a. Consult and interrogate the Regional Historic Environment Record including the detailed further information files and other readily available sources of information, including the National Monuments Record and early OS and Tithe maps, aerial photographs, etc (Stage 1).
- b. Make a visit to the site to assess the presence/absence and condition of historic assets and their potential (Stage 2).
- c. Archive and Reporting (Stage 3).

5. Method Statement for a desk-top data gathering (Stage 1)

In terms of search for a historic environment or archaeological appraisal only readily available material will be consulted. All the relevant material contained in the Historic Environment Record held by the Dyfed Archaeological Trust in Llandeilo will be accessed by completion of an Enquiries Form. Data held by other organisations will also be consulted. The assessment will consider the following:

- a) The nature, extent and degree of survival of archaeological sites, structures, deposits and landscapes within the study area through assessment of various readily available primary sources:
- 1. Collation and assessment of all Designated areas (Historic Landscapes, Conservation Areas, Scheduled Ancient Monuments, Registered Parks & Gardens, Registered Battlefields,
- 2. Collation and assessment of all relevant information held in the regional HER, including listed building records, within a 500m radius of the assessment area.
- 3. Assessment of all available excavation report and archives including unpublished and unprocessed material affecting the site and its setting.
- 4. Assessment of all relevant extant aerial photographic (AP) evidence. This will include those held by the regional HER and the RCAHMW, Aberystwyth.
- 5. All sources indexed in the County Archive
- 6. Heritage Gateway sources
- 7. Map regression analysis using all relevant cartographic sources e.g. All editions of the Ordnance Survey County Series, Tithe and early estate maps (as available).
- 8. Place name evidence
- 9. Internet sourced satellite imagery
- 10. Historic documents (e.g. Charters, registers, estate papers).
- b) The significance of any remains in their context both regionally and nationally and in light of the findings of the desk based study.

6. The Site Visit (Stage 2)

The site visit will be a visual walked search of the entire development area. The ground surface will be visually inspected for all earthworks, structures and finds. The location of any environmental archaeological deposits, or areas which may have a potential for such deposits, will also be taken into account along with the more traditional 'visible' archaeology.

Each individual find or site location will have an accurate NGR reference attached. Where a close cluster of related features is identified a single NGR for the centre of the cluster will be used, and each constituent feature separately described in the text.

The character, function, condition, vulnerability, potential dating and relationship to other features of each identified site or find will be described fully. The importance of the site or find will be assessed in terms of local, regional or national significance.

A sketch survey of each identified site layout will be made with accompanying metric measurements.

Written, drawn and photographic records of an appropriate level of detail will be maintained throughout the course of the project. Digital photographs, including metric scales, will be taken using cameras with resolutions of 14 mega pixels or above. Photographs will be taken in RAW format.

Illustrations will be drawn to a scale of 1:50, 1:20 and 1:10 as required, and these will be related to Ordnance Survey datum and published boundaries where appropriate.

7. The production of an illustrated report and the deposition of the site archive (Stage 3)

A report will be produced which synthesises the results of stages 1 and 2 and thereby assesses the total archaeological resource within the development area.

The results will be presented in such a way that data and supporting text are readily cross-referenced. The regional HER Officer will be contacted to ensure that any sites or monuments not previously recorded in the HER are given a Primary Record Number (PRN) and that data structure is compatible with the HER. The historical development of the site will be presented in phased maps and plans comprising clearly, the outline of the site.

Within the report an attempt will be made to indicate areas of greater or lesser archaeological significance and the sites will be ranked in level of overall archaeological importance (locally, regionally and nationally).

All relevant aerial photographs and historic maps will be included and be fully referenced. Any site photographs included in the report will be appropriately captioned and clearly located on a suitably scaled site plan.

The report will be used to inform future decision making regarding further stages of archaeological work (Field Evaluation, Watching Brief etc), the development construction and processes used. The report will specifically include the following:

- a) A concise non-technical summary of the appraisal results.
- b) At least one plan showing the site's location in respect to the local topography.
- c) The report will also include all the sources consulted.

- d) Where necessary, the report will also contain suitably selected plans and sections of significant archaeological features. All plans and sections should be related to Ordnance Datum.
- e) Written descriptions of all archaeological features observed during the site visit.
- f) Statement of the local and regional context of the historic assets identified. Consideration, where appropriate, of the national Research Agenda.
- g) An assessment of the relative value or significance of each recognised historic asset. This work should be carried out to an agreed methodology submitted with the detailed specifications.
- h) An impact appraisal of the proposed development on the potential archaeological resource should be presented for consideration.
- i) A copy of the Archaeological Appraisal brief.
- j) A gazetteer of all located sites and finds with full dimensional and descriptive detail including grid reference and period

Once completed, a copy of the report will be submitted to Sauro Architectural Design, and subsequently submitted to CCC for the consideration of DAT-HM. A further copy of the report should be provided to the DAT-HM for deposition within the Regional Historic Environment Record (HER).

Where appropriate, a summary report on any new significant archaeological discovery should be submitted for publication to a national journal (e.g. Archaeology in Wales) no later than one year after the completion of the work.

Although there may be a period during which client confidentiality should be maintained, the report and the archive should normally be deposited in the appropriate repository not later than six months after completion of the work

Any further stages of archaeological work, after the submission of the report for stages one and two outlined above, will be the subject of an additional DAT curatorial brief against which a further AW specification will be drawn up.

The site archive

A project archive will be prepared in accordance with the National Monuments Record agreed structure and be deposited with the County Museum on completion of site analysis and report production. It will also conform to the guidelines set out in 'management of research projects in the historic environment' (English Heritage, 2006).

Arrangements will be made for deposition of the physical archive with the County Museum before work starts.

The digital archive will be deposited with the Archaeological Data Service.

Although there may be a period during which client confidentiality will need to be maintained, the report and the archive will be deposited not later than six months after completion of the work.

Other significant digital data generated by the survey (ie AP plots, EDM surveys, CAD drawings, GIS maps, etc) will be presented as part of the report on a CD/DVD. The format of this presented data will be agreed with the curator in advance of its preparation.

8. Staff

The project will be managed by Aurea Izquierdo Zamora (AW Project Manager) and the fieldwork undertaken by Phil Poucher (AW Project Manager). Any alteration to staffing before or during the work will be brought to the attention of DAT-HM and Sauro Architectural Design.

Additional Considerations

9. Health and Safety

9.1. Risk assessment

Prior to the commencement of work AW will carry out and produce a formal Health and Safety Risk Assessment in accordance with *The Management of Health and Safety Regulations* 1992. A copy of the risk assessment will be kept on site and be available for inspection on request. A copy will be sent to the client (or their agent as necessary) for their information. All members of AW staff will adhere to the content of this document.

9.2. Other guidelines

AW will adhere to best practice with regard to Health and Safety in Archaeology as set out in the FAME (Federation of Archaeological Managers and Employers) health and safety manual *Health and Safety in Field Archaeology (2002)*.

10. Insurance

AW is fully insured for this type of work, and holds Insurance with Aviva Insurance Ltd and Hiscox Insurance Company Limited through Towergate Insurance. Full details of these and other relevant policies can be supplied on request.

11. Quality Control

11.1. Professional standards

AW works to the standards and guidance provided by the *Chartered Institute for Archaeologists*. AW fully recognise and endorse the Chartered Institute for Archaeologists' *Code of Conduct, Code of Approved Practice for the Regulation of Contractual Arrangements in Field Archaeology* and the *Standard and Guidance for archaeological watching briefs* currently in force. All employees of AW, whether corporate members of the Chartered Institute for Archaeologists or not, are expected to adhere to these Codes and Standards during their employment.

11.2. Project tracking

The designated AW manager will monitor all projects in order to ensure that agreed targets are met without reduction in quality of service.

12. Arbitration

Disputes or differences arising in relation to this work shall be referred for a decision in accordance with the Rules of the Chartered Institute of Arbitrators' *Arbitration Scheme for the Institute for Archaeologists* applying at the date of the agreement.

13. References

Dyfed Archaeological Trust, 2017: *Taf and Tywi Estuary (by character area)*. http://www.dyfedarchaeology.org.uk/HLC/CarmarthenBayMap.htm. Retrieved 13.3.2017.

Carmarthenshire County Council, 1972: Laugharne Conservation Area: Appraisal and Recommendations. Civic Amenities Act, 1967.

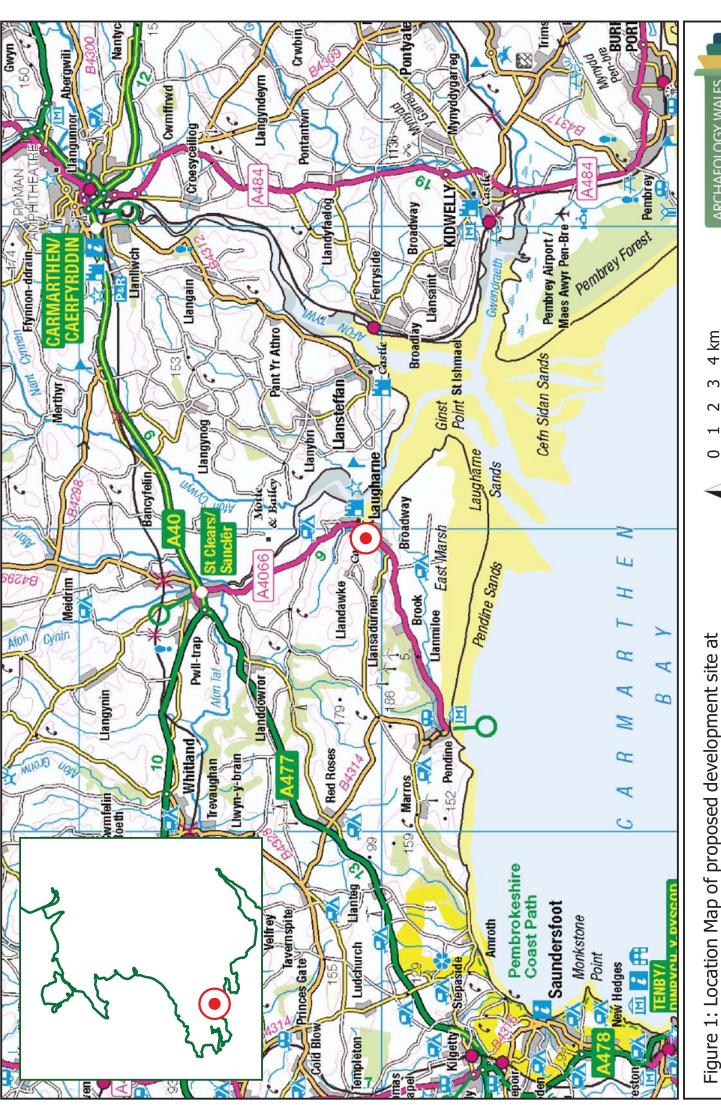


Figure 1: Location Map of proposed development site at Laugharne, Carmarthenshire; scale 1:125,000

ARCHAEOLOGY WALES

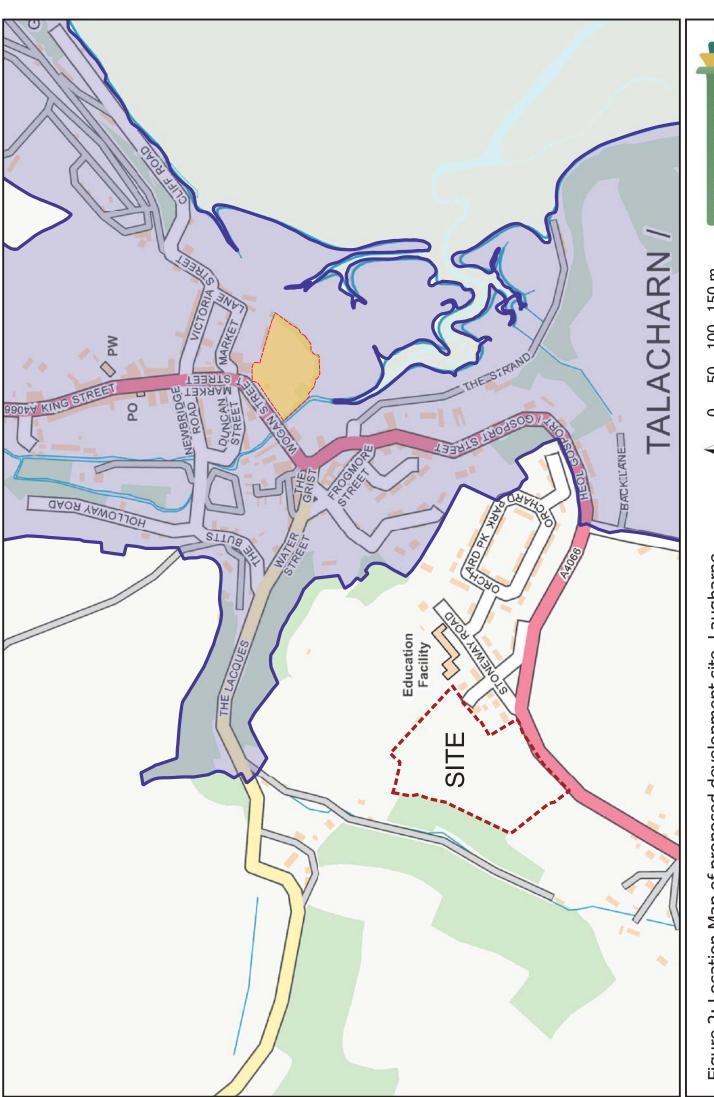



Figure 2: Location Map of proposed development site, Laugharne Conservation Area (blue) and Castle (orange); scale 1:5,000





ARCHIVE COVER SHEET

Land adjacent to Laugharne School, Laugharne, Carmarthenshire, Dyfed.

| Site Name: | Laugharne School, Laugharne | |
|---------------------------------|----------------------------------|--|
| Site Code: | LSL/17/APP | |
| PRN: | - | |
| NPRN: | - | |
| SAM: | - | |
| Other Ref No: | - | |
| NGR: | SN 2969410526 (229694 210526) | |
| Site Type: | Private Green Field | |
| Project Type: | Archaeological Appraisal | |
| Project Manager: | Aurea Izquierdo Zamora (AW) | |
| Project Dates: | March-April 2017 | |
| Categories Present: | Report, photographs, maps, plans | |
| Location of Original Archive: | AW | |
| Location of duplicate Archives: | RCHAMW | |
| Number of Finds Boxes: | - | |
| Location of Finds: | - | |
| Museum Reference: | - | |
| Copyright: | AW | |
| Restrictions to access: | None | |

Archaeology Wales

Archaeology Wales Limited
The Reading Room, Town Hall, Llanidloes, SY18 6BN
Tel: +44 (0) 1686 440371