

Plate 1 *above*: Workhouse viewed from the southwest








Plate 3 *above*: Holywell Union Workhouse façade built 1838-40 and the 1902 Nurses' Residence on the right. View from the northeast



Plate 4 *below*: Workhouse entrance



Plate 5 below: 1902 Extension, Nurses' Residence, classical facade



Plate 7 *below right*: Buttress detail





Plate 8 left: 1902 open pedimented porch

Plate 9 *right*: 1902 rear window detail

Plate 10 below: 1902 Rear elevation of Nurses' Residence, view across Chapel Yard





Plate 11 *above*: View across Chapel Yard towards the rear of the Nurses' Residence and the 1884 Chapel

Plate 12 below: Entrance off Brynford Road into Chapel Yard





Plate 13 above: View from the north across Chapel Yard

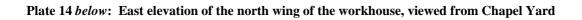






Plate 15 *above*: Cross wing of the north wing of the workhouse, view from the north

Plate 16 *below*: Cross wing, as above, view from the west from the northwest yard, known as the Bell Yard





Plate 17 above: West elevation of the Workhouse north wing, view across the Bell Yard

Plate 18 below: Bell Yard and the north elevation of the west wing





Plate 19 above: Cross wing of the Workhouse west wing, north and west elevation

Plate 20 *below*: As above, south and west elevation with modern buildings and chimney in the background





Plate 21 *above*: Workhouse West and South wings extending from the central octagon

Plate 22 below: Central Octagon





Plate 23 above: Toilet / bathroom addition to the west elevation of the Workhouse south wing

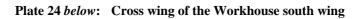






Plate 25 *above*: Workhouse viewed from the south

Plate 26 *below*: View over the Pump Yard towards the east wing that connects the Octagon to the Administration Block





Plate 27 *above*: Pump Yard, viewed from the north towards the single storey building with Pump outside

Plate 28 *below left*: Cast iron pump

Plate 29 *below right*: South cross wing east elevation from Pump Yard





Plate 30 *above*: East elevation of the Workhouse south wing extending south from the Octagon

Plate 31 *below*: Pump Yard with lean-to additions to the 'curtain wall' that fronts Old Chester Road





Plate 32 *above*: View across Old Chester Road towards the hospital works department, part of the former Vagrants' Wards complex

Plate 33 *left*: Workshop entrance



Plate 34 *right*: Workshop door



Plate 35 above: Former hospital Pharmacy building, previously the Assistant Master's House



Plate 36 *below*: Enclosing east wall of the Pump Yard, connecting the main Administration Block to the Assistant Master's House



Plate 37: The 1884 Chapel designed by John Douglas, west elevation



Plate 38 *above*: Chapel east elevation



Plate 39 below left: Chapel east window

Plate 40 *below right*: Chapel south door







Plate 41 *above*: Chapel Yard Pump

Plate 42 *above*: Workhouse window sample

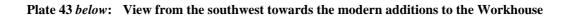






Plate 44 *above*: The 1838-40 Workhouse Administration Block, entrance hall

Plate 45 *right*: Fanlight lattice detail



Plate 46 below: Entrance Hall north doors







Plate 47: Main hall panelled door to front office

Plate 48: Admin, panelled door



Plate 49 *below*: Front office fireplace





Plate 50: Admin. ground to first floor staircase

Plate 51: First floor corridor from Admin. to the Octagon



Plate 52 below: Workhouse, small room sample



Plate 53 *above*: Ward 6B, Workhouse second floor, view from the east

Plate 54 below: Ward 6A, Workhouse second floor, view from the south







Plate 55: Workhouse first floor, door sample

Plate 56: Ward 6B, second floor, former fireplace





Plate 57:

Towel rail fitting

Plate 58: Radiator sample



Plate 59 *above*: Octagon top / third floor; handrail at top of wooden dog-leg steps

Plate 60 below: Octagon third floor water tanks, view from south







Plate 61: Octagon third floor southwest door

Plate 62: Workhouse north wing, ground floor



Plate 64: Workhouse flat staircase





Plate 65 & Plate 66 *above*: Stone steps rear of Workhouse Admin. Block



Plate 68: Nurses' Residence door sample





Plate 70 left:

Nurses' Residence staircase

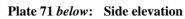






Plate 72 *above*: Nurses' Residence function room, view from the south



Plate 73 below: as above, view from the north

1913 Infirmary



Plate 74 above: Infirmary viewed from Old Chester Road

Plate 75 below: Central Block with 1913 datestone





Plate 76 above:

Front / west elevation, view from the northwest

Plate 77: North side Octagonal Bay

Plate 78: Front / west entrance







Plate 79 above:North elevationPlate 80 below:South elevation





Plate 81 *left*: Foundation stone



Plate 82 *left*:

1913 date stone

Plate 83 *below*: Infirmary viewed from the northeast








Plate 84 & Plate 85 *above*: Staircase from ground to first floor



Plate 87: First floor door







Plate 88: First floor room

Plate 90: Second floor roof access



Plate 89: Second floor corridor



Plate 91: First floor lift access



Plate 92 *above*: First floor north ward

Plate 93 *below*: First floor south ward





Plate 94 *left*:

First floor partition between main ward and the single ward in the octagonal bay

Plate 95 below:

Towel rail sample



Plate 96 *below*: Single storey building / stores located south of the Infirmary





Plate 97 *above*: Single storey building / stores located northwest of the Infirmary



Plate 98 *above:* Rising land to the west of the Workhouse, included in development proposals. View from the southeast



Plate 99 *left:*

View from the northeast



Plate 100 *above*: View down Brynford Road towards the Tank recorded on Fig. 1. The earthworks on the right are the remains of spoil tips resulting from leadmining

Plate 101 *below*: Spoil tips viewed from the northeast

