

Report by: Trysor

For: University of Wales Trinity Saint David

November 2015



By

Jenny Hall, MCIfA & Paul Sambrook, MCIfA Trysor

## Trysor Project No. 2015/497

For: University of Wales Trinity Saint David

## November 2015

38, New Road Gwaun-cae-Gurwen Ammanford Carmarthenshire SA18 1UN <u>www.trysor.net</u> enquiries@trysor.net





Cover photograph: From the eastern side of the proposed development area, looking west towards recent buildings in the western part of the field.

RHIF YR ADRODDIAD - REPORT NUMBER: Trysor 2015/497

DYDDIAD 27<sup>ain</sup> Tachwedd 2015 DATE 27<sup>th</sup> November 2015

Paratowyd yr adroddiad hwn gan bartneriad Trysor. Mae wedi ei gael yn gywir ac yn derbyn ein sêl bendith.

This report was prepared by the Trysor partners. It has been checked and received our approval.

JENNY HALL MCI fA Jenny Hall

PAUL SAMBROOK MCI FA Paul Sambrook

Croesawn unrhyw sylwadau ar gynnwys neu strwythur yr adroddiad hwn.

We welcome any comments on the content or structure of this report.

38, New Road, Gwaun-cae-Gurwen Ammanford Carmarthenshire SA18 1UN 01269 826397 Tyllwyd Eglwyswrw Crymych Pembrokeshire SA41 3TD 01239 891470

www.trysor.net

enquiries@trysor.net

Trysor is a Registered Organisation with the Chartered Institute for Archaeologists and both partners are Members of the Chartered Institute for Archaeologists, <u>www.archaeologists.net</u>

Jenny Hall (BSc Joint Hons., Geology and Archaeology, MCIfA) had 12 years excavation experience, which included undertaking watching briefs prior to becoming the Sites and Monuments Record Manager for a Welsh Archaeological Trust for 10 years. She has been an independent archaeologist since 2004 undertaking a variety of work that includes upland survey, desk-based appraisals and assessments, and watching briefs.

Paul Sambrook (BA Joint Hons., Archaeology and Welsh, MCIfA, PGCE) has extensive experience as a fieldworker in Wales. He was involved with Cadw's pan-Wales Deserted Rural Settlements Project for 7 years. He also undertook Tir Gofal field survey work and watching briefs. He has been an independent archaeologist since 2004 undertaking a variety of work including upland survey, desk-based appraisals/assessments, and watching briefs.

#### Contents

1. Summary	1
2. Copyright	2
3. Introduction	2
4. The Proposed Development	2
5. Methodology	4
6. The Development Site	5
7. Archaeological Overview	6
8. Historical Overview	8
9. Impact Assessment	10
10. Impact on Historic Environment Aspects	19
11. Conclusion	23
12. Reporting	24
13. References	24
14. Reliability and Limitations of Sources	25
Appendix A: Specification for historic environment assessment	34
Appendix B: Gazetteer of historic assets within 1km	40

#### 1. Summary

- 1.1 This historic environment assessment has been undertaken by Trysor to examine likely impacts on the historic environment from a proposed development on a piece of land to the north of College Road, Carmarthen.
- 1.2 A field visit was undertaken to examine the development and record any previously unknown historic assets. Information was also gathered on the indirect, visual impacts on historic assets within the wider landscape.
- 1.3 The assessment has studied the impacts on all recorded historic assets within an area measuring 1km in radius, focused on SN3982020485, the centre of the location of the proposed development. The regional Historic Environment Record and the National Monuments Record were consulted, as well as readily available historical mapping.

1.3.1 There are no Scheduled Ancient Monuments in the 1km assessment area.

1.3.2 Two Listed Buildings within a 1km radius would experience a Very Low or Low indirect, visual impact from the development.

1.3.3 There are no Registered Parks & Gardens in the 1km assessment area.

- 1.5 Within 5km of the development there are three Conservation Areas. These will not be affected by the development.
- 1.6 There are no buried archaeological features at the proposed development site.
- 1.7 No archaeological mitigation is thought necessary in association with the proposed development.

### 2. Copyright

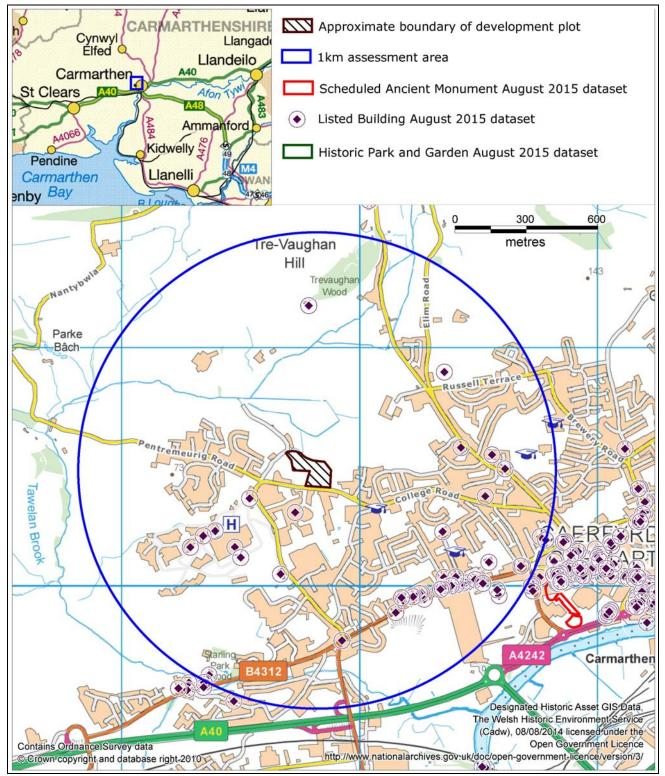
2.1 Trysor holds the copyright of this report. Further copies may be made of this report without gaining permission to reproduce but it must be noted that Figures 4 and 5 include other copyrighted material and should not be copied.

#### 3. Introduction

- 3.1 Catrin Evans of University of Wales Trinity Saint David, Carmarthen, commissioned Trysor heritage consultants to write an Historic Environment Assessment for the development of the remaining field to the north of College Road, Carmarthen.
- 3.2 Trysor used the Chartered Institute for Archaeologists *Standard and Guidance for Historic Environment Desk-based Assessment* (CIfA, 2014) to write this specification. The specification, see Appendix A, was approved by the Development Control Archaeologist at Dyfed Archaeological Trust.

#### 4. The proposed development

- 4.1 The development site is a field, centred on SN3982020485, and lies to the north of College Road, north of the main campus of University of Wales Trinity St David, in Carmarthen. The field is irregular in plan and approximately 1.5 hectares in size.
- 4.2 It is proposed that a building will be built in the eastern part of the field with an access road to its west. The exact design of the building is still being developed but Trysor have been told to allow for a 3 storey building, approximately 16 to 17 metres high.
- 4.3 The building will house offices for between 15 to 20 creative sector companies including S4C, who are relocating their headquarters from Cardiff to Carmarthen. There will also be an auditorium, café and networking space within the building for staff, students, companies and the public to use.



*Figure 1: Location of the proposed development, showing the 1km radius assessment area* 

#### 5. Methodology

- 5.1 A study area of 1km radius centred on SN3982020485, the centre of the proposed development site was chosen for the initial assessment of all recorded historic assets.
- 5.2 Data from the regional Historic Environment Record held by Dyfed Powys Archaeological Trust was acquired for the 1km assessment area.
- 5.3 Historic mapping was consulted. The maps used included 19<sup>th</sup> and 20<sup>th</sup> century 1:2500 scale Ordnance Survey mapping.
- 5.4 A site visit was made to the proposed development site, and the surrounding area. Visible archaeological features within the area directly affected by proposal were searched for, and any other historic assets on which there may be a direct impact recorded. The wider landscape was also studied taking note of topography, vegetation and structures.
- 5.5 The aerial photographs on Google Earth, dating to 2006, 2009, 2010 and 2015, were used to inform the assessment as well as the more recent aerial photographs on the People's Collection and the historic photos online from the Central Register of Aerial Photography for Wales.
- 5.6 Elevation profiles, in conjunction with photos from the site visit, were used assess to intervisibility, views and impact on setting as well as a ZTVs created by Trysor.
- 5.7 Modern mapping was used to assess current public access.
- 5.8 All information gathered during the desktop assessment and site visit was entered into a bespoke database created in Access 2003 to form an assessment dataset.
- 5.9 The dataset is the source of the material output in this report, including the GIS mapping which illustrates the location of sites in the area, and the tables and appendices which provide detailed information on the sites within the study area.
- 5.10 Each of the records in the final assessment 1km dataset was assessed for Period, Rarity, Documentation, Group Value<sup>1</sup>, as well as Evidential Value, Historical Value, Aesthetic Value, Communal Value<sup>2</sup>. Once these had been considered the significance of each site was determined and scored in accordance with the categories adopted by the Welsh Archaeological Trusts i.e. Nationally Important, Regionally Important, Locally Important, Minor and Features Needing Further Investigation

<sup>&</sup>lt;sup>1</sup> Period, Rarity, Documentation and Group Value are criteria defined in the Welsh Office Circular 60/96, 1996.

<sup>&</sup>lt;sup>2</sup> Evidential Value, Historical Value, Aesthetic Value and Communal Value are criteria defined in Cadw's Conservation Principles publication, 2011.

(Unknown), see Figure 2. Full details of this exercise are given in Appendix B.

- 5.11 Sites of Minor Importance, or Locally Important but in a very poor condition/destroyed, were not assessed further unless there would be a direct impact on them.
- 5.12 The Direct and Indirect impact on the remaining historic assets was assessed taking into account both physical and non-physical impacts. Each impact was assessed within the scale Very Low, Low, Moderate, High and Very High, taking into account the significance of the site and the nature of the impact.

### 6. The Development Site

- 6.1 The proposed development site is situated in a pasture field at the northwestern edge of modern Carmarthen town. The southern side of the field lies at an altitude of just below 40 metres above sea level, sloping away to less than 35 metres at its northern boundary. During the 19<sup>th</sup> century the field formed part of the small farmstead of Ysgubor Stor (also known as Ysgubor Stone) but in modern times has been in the ownership of Trinity College, Carmarthen. Originally known as Park Mawr, the field has already been partially developed in recent years with a new college building being constructed in its southwestern corner.
- 6.2 The development site is underlain by mudstones of the Tetragraptus Beds, which date to the Ordovician period and were deposited in deep sea conditions some 467 to 479 million years ago. These beds include fossils which include now extinct deep sea graptolites, particularly Tetragraptus.

#### 7. College Road, Carmarthen: Archaeological Overview

7.1 There are no records of attested sites or artefacts or sites associated with any archaeological period earlier than the Medieval period included in the HER within a 1km radius of the proposed development site.

7.1.1 The rich Roman and Medieval heritage of the town would not be affected by the development as the historic core of the town lies outside the 1km radius of the assessment area. The development site was, historically, situated in a rural landscape, outside the boundaries of Carmarthen town and away from the main area of urban and economic activity before the modern period.

7.2 A relatively small number of records relating to Medieval activity are recorded within 1km of the proposed development. Amongst these are records for the findspot of a gold finger ring found near Pentremeurig farm in 2003 (PRN 47590), some 600 metres northwest of the development site. This ring was a solitary find of an object which was likely to have been lost accidentally, not buried for concealment and therefore of no archaeological significance to the development site.

7.2.1 Only one partially surviving feature of medieval interest is recorded within 1km, which is a diverted section of the Tawelfan Brook (ID number 1), to the east of the development site. This water course was diverted from the stream at Trevaughan in medieval times and channelled water to supply a series of mills in Carmarthen town. As recently as the end of the 19<sup>th</sup> century its water was still used at the Upper and Lower Woollen Factories (PRNs 95 & 93), some 750 metres to the east of the proposed development. No trace of these mills or their millponds survive in the modern landscape, and most of the canalised branch of the Tawelfan has also now been lost, due to the northwards spread of urban development associated with the growth of Carmarthen during the past century.

7.3 The Post Medieval and Modern periods (AD1539 to the present day) dominate the HER within the 1km radius assessment area, reflecting the growth of Carmarthen town since the 18<sup>th</sup> century.

7.3.1 Most of the historic assets recorded within 1km of the development site are dwellings which date from the 18<sup>th</sup> or 19<sup>th</sup> centuries, many being listed buildings of late Georgian or Victorian date. A significant number of minor gentry houses are recorded, such as Fountain Hall, Lime Grove Mansion and Job's Well House (ID numbers 9, 8 & 28). Many of these were originally built in the semi-rural landscape to the north of Carmarthen town in the 19<sup>th</sup> century, but which now stand in suburban areas due to the expansion of the town from the later 19<sup>th</sup> century onwards.

7.3.2 The Post Medieval northwards expansion of Carmarthen is also reflected in a number of interesting religious buildings found within 1km of the development site. These include from the mid-19<sup>th</sup> century St. Mary's Catholic Church (ID number 4) and All Saints Church (ID number 5), the latter being built of the stones of the former Gaol Chapel, which was dismantled when the gaol was closed in 1939. Both St. David's Hospital and Trinity College were provided with their own chapels in the 19<sup>th</sup> century. The hospital chapel (ID number 40) is listed for its striking polychrome brick interior and was built by patients during the 1880s. The college chapel (ID number 26) was expanded in the 1930s and still serves the college to the present day.

7.3.3 Close to the development site are found two of Carmarthen's most historic institutions. Trinity College (ID number 12) lies immediately to the south of the site, on the opposite side of College Road. The college was built as a teacher training college in the late 1840s but has grown considerably in recent decades to be one of Wales' leading teacher training colleges. It is now the Carmarthen campus of the modern University of Wales Trinity St. Davids. Immediately to the west of the college campus is the much larger complex of the historic St. David's Hospital (ID number 11), which was founded in 1865 as the "Joint Counties Lunatic Asylum" to serve Carmarthenshire, Pembrokeshire and Cardiganshire. It developed into a large psychiatric hospital in the 20<sup>th</sup> century and housed up to 1,200 patients by the later 20<sup>th</sup> century. The hospital closed in the early 21<sup>st</sup> century and is now largely used as offices by Carmarthenshire County Council, with some buildings retained by the NHS and continuing to offer specialist mental health services.

#### 8. College Road, Carmarthen: Historical overview

#### 8.1 Map evidence

8.1.1 The area of the proposed development site is shown on the Ordnance Survey's Original Surveyors Drawings Carmarthen sheet, surveyed in 1811. This was the first detailed map series of the whole country. It does not show field systems in detail but does differentiate between enclosed farmland, unenclosed land and woodland. This map clearly shows that the development site lay within the enclosed, farmed landscape. It is not clear whether the adjacent dwelling of Ysgubor Stone (known as *Ysgubor Stor* in the first half of the 19<sup>th</sup> century) is shown, but a small enclosure is shown at the location of the original house which may represent a boundary of the garden within which the house stood.

8.1.2 When the Ordnance Survey published their 1 inch to 1 mile scale First Series map for the area in 1831 (Sheet 41), based on the 1811 survey, a similar picture is shown. This map clearly shows and names the dwelling of *Ysgubor Stor*, which owned the development site in the mid-19<sup>th</sup> century.

8.1.3 The St. Peter's parish tithe map of 1838 is the first detailed map which shows the layout of the field system in the area, with each field numbered. The map is accompanied by the tithe apportionment, prepared in 1837, which records the extent, land use, name, ownership and tenancy of each parcel of land. The development site is numbered as field parcel 1150, which was part of *Ysgubor Stor*, a 34 acre farm holding. The name of the field is recorded as *Parc Mawr* (Big Field). This field, as well as adjacent fields, are recognisable in the modern landscape.

8.1.4 The 1890 First Edition 1:2500 scale Ordnance Survey map shows Parc Mawr and its adjacent fields had changed little since the time of the parish tithe map. The original dwelling at Ysgubor Stone (which is the version of the name recorded on this and subsequent Ordnance Survey maps), had by this time been replaced by the present house. The original house had been retained as an outbuilding however and still appears to stand today.

8.1.5 Subsequent Ordnance Survey maps, including the 1906, 1936 and 1969 1:2500 maps, show little change to the landscape around Parc Mawr or within the field itself until very recent times. By 2009 a new college building had been built in the adjacent field to the west and more recently a second, new college building has been constructed in the southwestern quadrant of Parc Mawr itself. The proposed development would see the southeastern quadrant of Parc Mawr infilled, creating a line of modern development along the northern side of College Road.

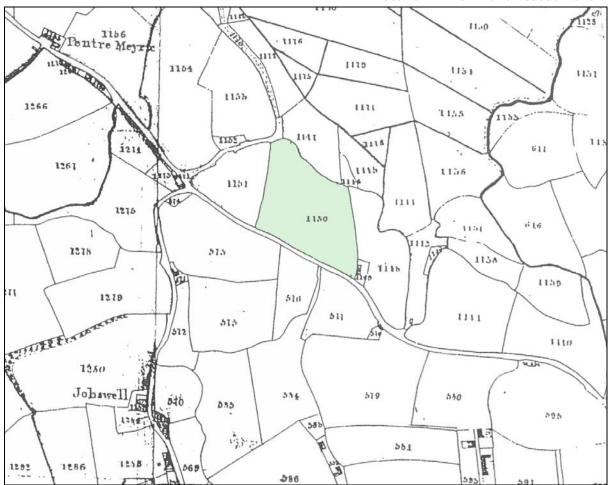
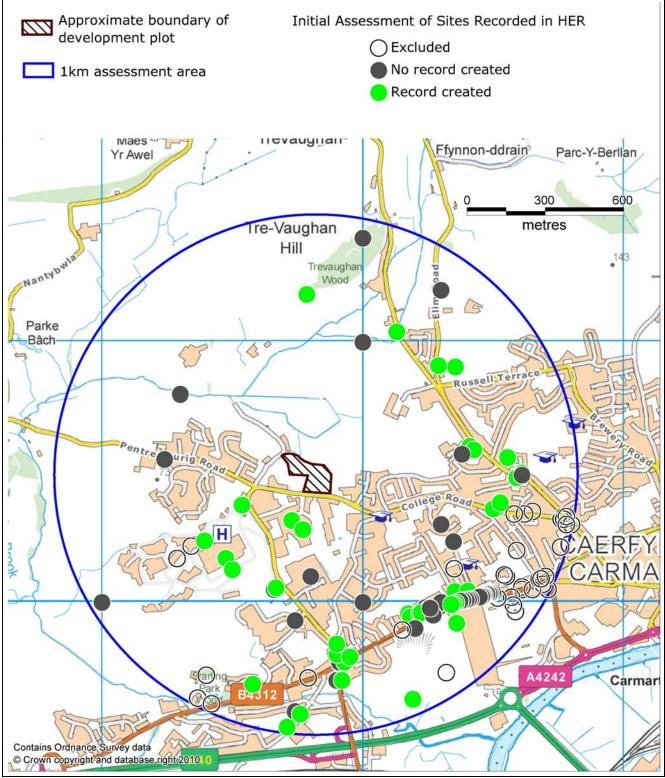


Figure 2; Parc Mawr (field parcel 1150), highlighted in green, as shown on the 1837 parish tithe map.

#### 9. Impact Assessment

- 9.1 The HER enquiry for the under 1km radius area yielded 133 records for historic assets.
- 9.2 The proposed development site and its environs were visited on 12th October 2015. The area is a pasture field and the visit was undertaken on a clear day, with good visibility.
- 9.3 Of the initial 133 records in the HER for the 1km assessment area, 35 records were excluded as the historic assets they were for lay within an area not intervisible with the development site, see Figure 3. A further 55 records were removed for other reasons including being duplicates of other records, having inaccurate or imprecise NGRs and the historic asset actually lie outside the study area. Full details are given in Section 14.
- 9.4 Three new records were created in the project database by Trysor.
- 9.5 After the site visit, the historic map search, and the rapid assessment of the readily available data the final dataset for the 1km radius assessment area contained 46 records.
- 9.6 The significance of the historic assets represented by these records were assessed and graded in accordance with the categories adopted by the Welsh Archaeological Trusts i.e. Nationally Important, Regionally Important, Locally Important, Minor and Features Needing Further Investigation (Unknown).
- 9.7 Within the 18 records there are no Scheduled Ancient Monuments or registered Historic Parks and Gardens. There are twenty nine Listed Buildings.
- 9.8 Historic assets that were graded as being of Minor Importance, or Locally Important but very damaged or destroyed, were not further assessed unless there would be a direct, physical impact, see Table 1 and Appendix B and Figure 4.



*Figure 3: Sites excluded from further assessment as no intervisibility shown on the ZTVs generated by Trysor.* 

ID Number	Site Name	Site Type
2	ST DAVIDS	MILL POND
3	BARRACKS THE	MAGAZINE; BARRACKS
16	RHYD Y BONT	BRIDGE
20	CARMARTHEN CEMETERY CHAPEL	GATE
27	TAWELAN BROOK	FLOOD DEFENCE

Table 1: Sites assessed as of Minor Importance or Locally Important but in poor condition or destroyed. These were not further assessed.

9.9 The Direct and Indirect impact on the remaining historic assets was assessed taking into account both physical and non-physical impacts. Each impact was assessed within the scale Very Low, Low, Moderate, High and Very High, taken into account the significance of the site and the nature of the impact. A full table is found in Appendix B but a summary is tabulated in Table 2 below and illustrated in Figure 5. These impacts are further discussed in Section 10.

I D Number	Site Name	Site Type	Level of Direct Impact	Level of Indirect Impact	Level of Impact on Setting
21	TREVAUGHAN HOUSE	DWELLING	None	Low	None
44	TYNEWYDD	FARMHOUSE	None	Very Low	Very Low
45	YSGUBOR STOR; YSGUBOR STONE	COTTAGE	None	Very Low	Very Low
1	TAWELAN MILL STREAM	MILL RACE	None	Very Low	None
26	TRINITY COLLEGE	CHAPEL	None	Very Low	None
4	ST MARY'S	CHURCH	None	None	None
5	ALL SAINTS	CHURCH	None	None	None
6	PICTON'S MONUMENT	COMMEMORATI VE MONUMENT	None	None	None
7	PICTON TERRACE NOS.12-21	TERRACE	None	None	None
8	LIME GROVE MANSION	DWELLING	None	None	None
9	FOUNTAIN HALL	DWELLING	None	None	None
10	GREEN HALL	DWELLING	None	None	None
11	ST DAVID'S HOSPITAL; JOINT COUNTIES LUNATIC ASYLUM FOR CARMARTHENSHIRE CARDIGANSHIRE AND PEMBROKESHIRE	PSYCHIATRIC HOSPITAL	None	None	None
12	TRINITY COLLEGE	COLLEGE	None	None	None
13	OLD TOLL HOUSE	TOLL HOUSE	None	None	None
14	FRIEND'S ARMS; JOHNSTOWN	PUBLIC HOUSE	None	None	None
15	ROYAL OAK, MONUMENT HILL	PUBLIC HOUSE	None	None	None

Historic Environment Assessment					
I D Number	Site Name	Site Type	Level of Direct Impact	Level of Indirect Impact	Level of Impact on Setting
17	No.1, PICTON PLACE	HOUSE	None	None	None
18	UNION STREET NO.24	DWELLING	None	None	None
19	CEMETERY CHAPEL	CHAPEL	None	None	None
22	WHITE MILL WOOLLEN FACTORY; FELINWEN	WOOLLEN MILL	None	None	None
23	JOB'S WELL COTTAGES	TERRACE	None	None	None
24	GLAN BRYN VILLA	HOUSE	None	None	None
25	SALEM	SUNDAY SCHOOL	None	None	None
28	JOB'S WELL	DWELLING	None	None	None
29	STARLING PARK HOUSE	MANSION	None	None	None
30	THE LODGE AT ST DAVID'S HOSPITAL	LODGE	None	None	None
31	GWYNFRYN SERVICE RANGE	HOUSE	None	None	None
32	BROOK HOUSE	HOUSE	None	None	None
33	GATEPIERS, GATES AND RAILINGS TO S OF ST DAVID'S HOSPITAL	HOSPITAL GATES	None	None	None
34	GWYNFRYN	HOUSE	None	None	None
35	NO 8 AND FRONT RAILINGS	HOUSE	None	None	None
36	NO 9 AND FRONT RAILINGS	HOUSE	None	None	None
37	PENRHYN AND RAILINGS	UNKNOWN	None	None	None
38	RADNOR HOUSE AND FRONT RAILINGS	HOUSE	None	None	None
39	THE GRANGE	HOUSE	None	None	None
40	CHAPEL AT ST DAVID'S HOSPITAL	CHURCH	None	None	None
41	NO 27 INCLUDING RAILINGS AND GATES AND REAR GARDEN WALL	HOUSE; GARDE N WALLS; RAILIN GS; GATE	None	None	None
42	NO 28 INCLUDING RAILINGS	HOUSE;GARDE N	None	None	None
43	NO 29 PICTON TERRACE, INCLUDING GARDEN WALL, RAILINGS AND GATES	HOUSE; GARDE N WALL; RAILING S; GATES	None	None	None
46	PICTON TERRACE	TERRACE	None	None	None

Table 2: Impact on historic assets in the assessment area around the proposed development site

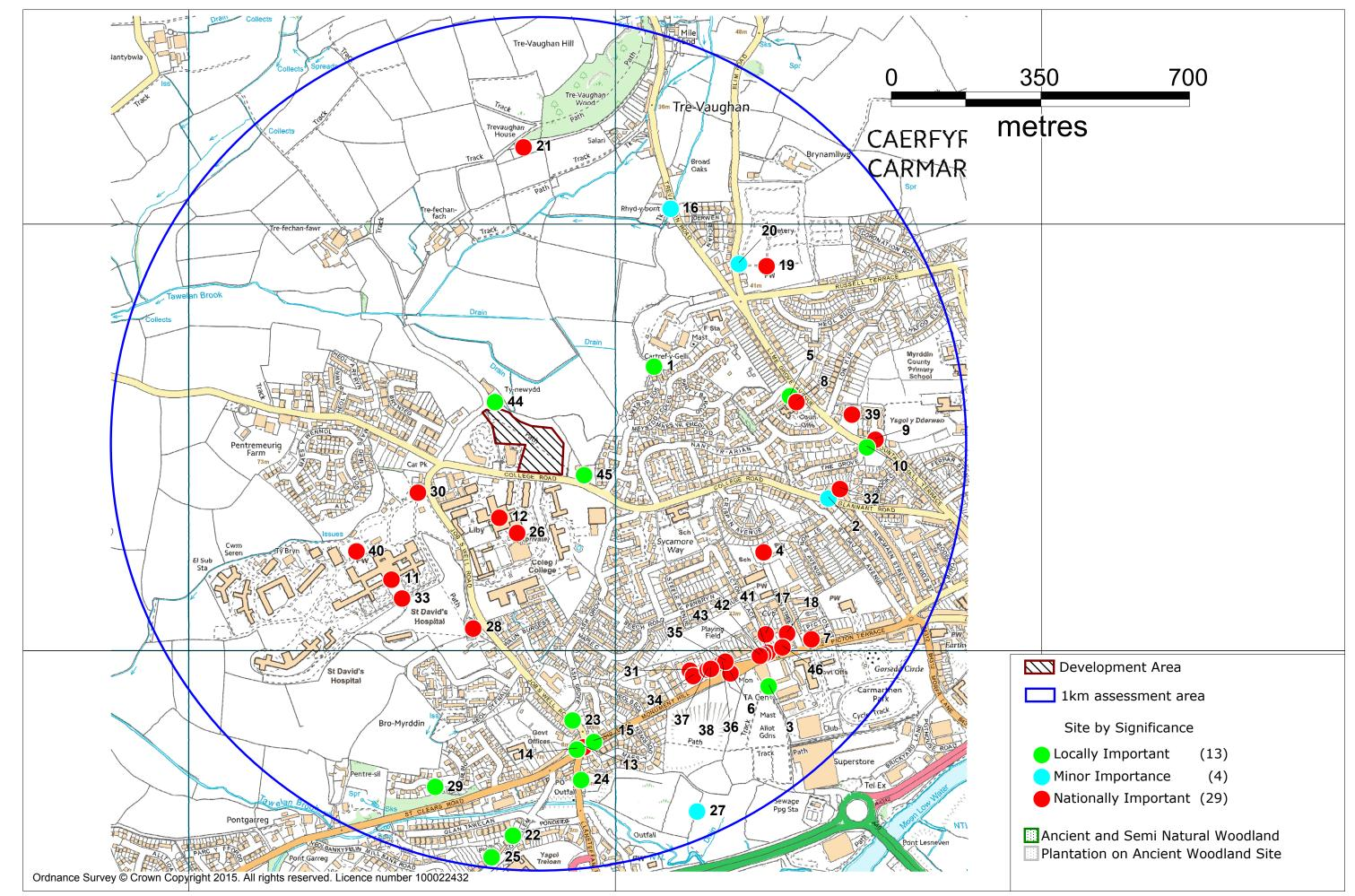
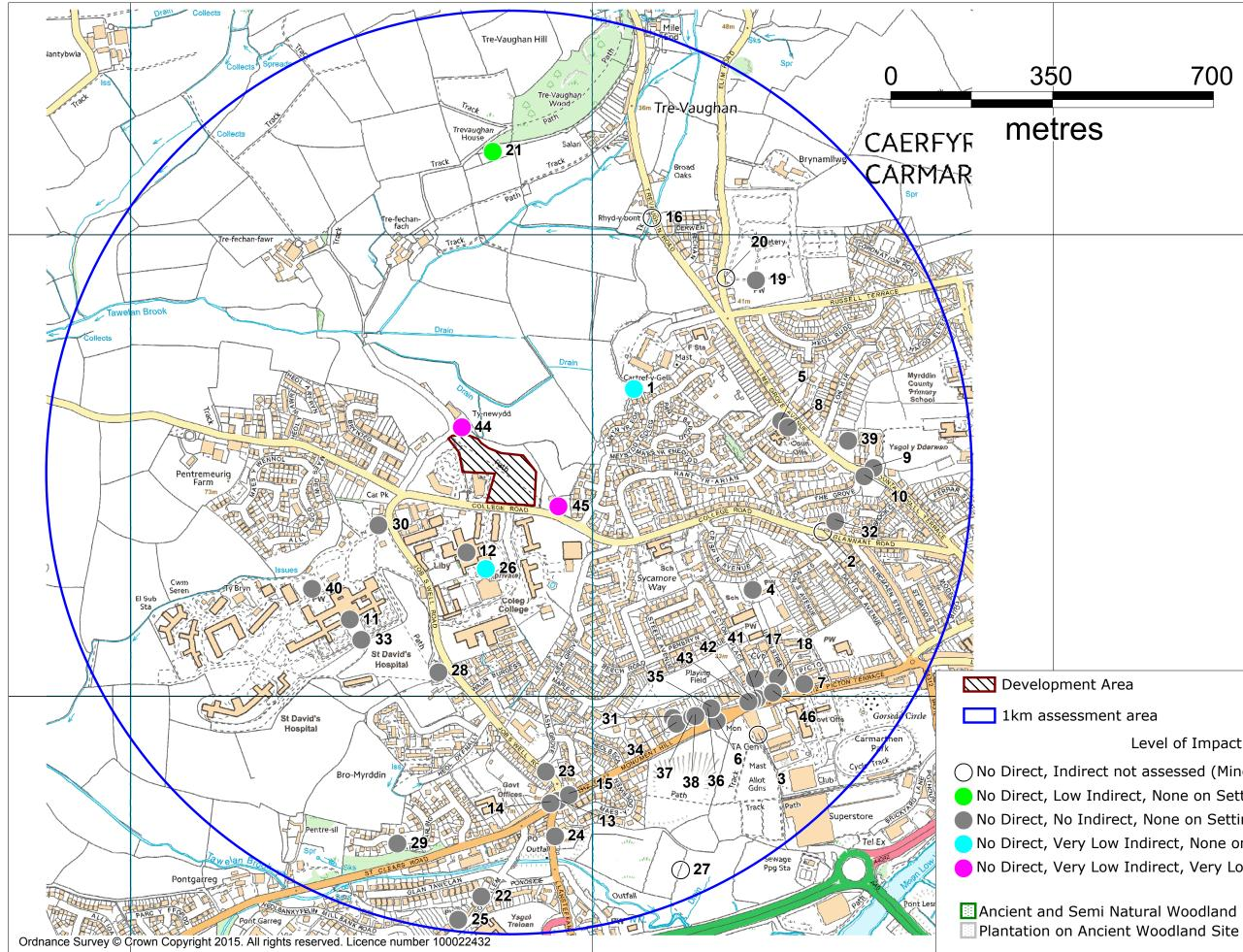


Figure 4: The 1km assessment area showing significance of historic assets, labelled with Project ID number



*Figure 5: The 1km assessment area showing the level of impact on historic assets, labelled with Project ID number* 

# 700

Level of Impact	
t not assessed (Minor/Local destroyed)	(5)
lirect, None on Setting	(1)
rect, None on Setting	(36)
w Indirect, None on Setting	(2)
w Indirect, Very Low on Setting	(2)

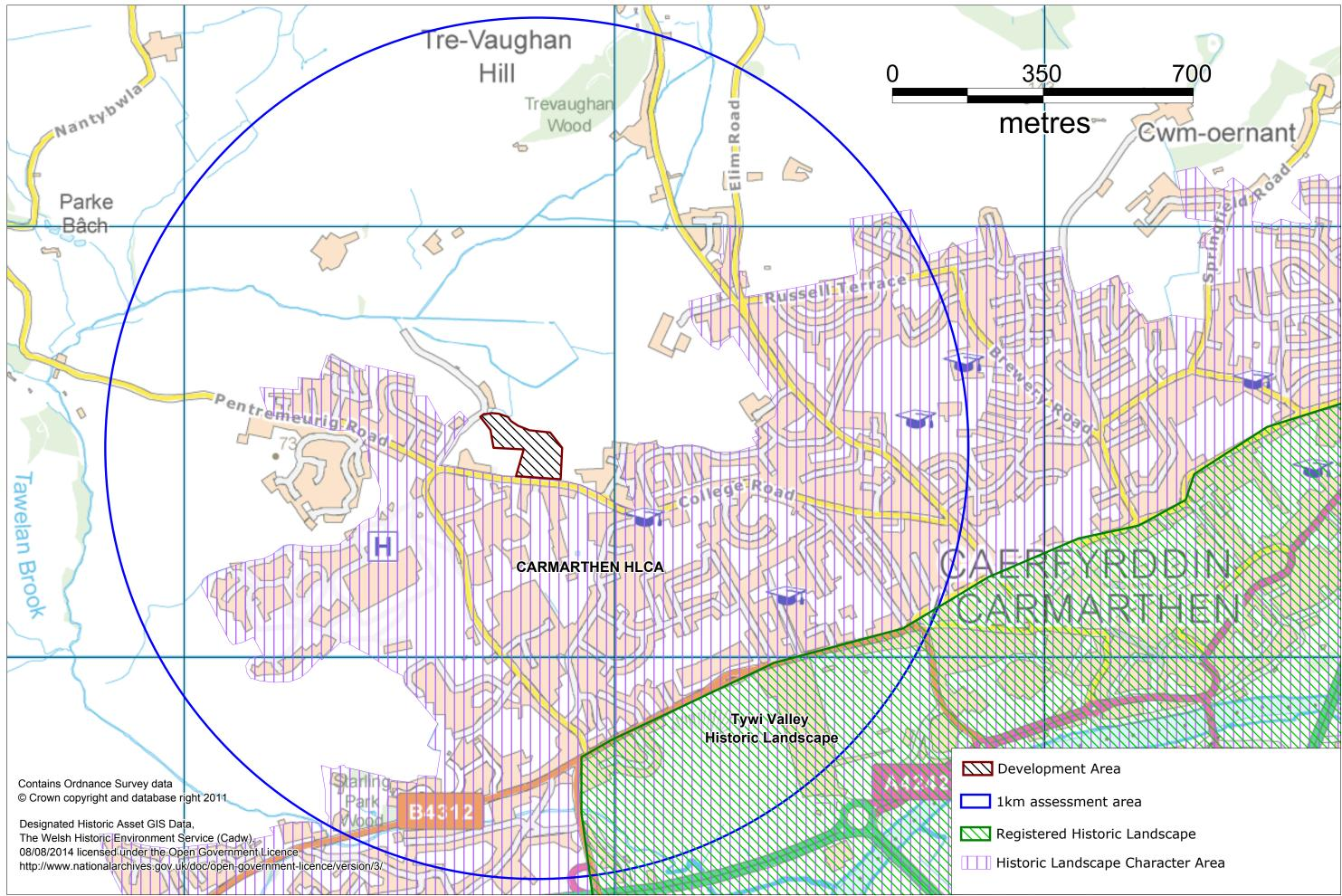


Figure 6: The 1km assessment area showing the Tywi Valley Historic Landscape, using data supplied by Cadw June 2014

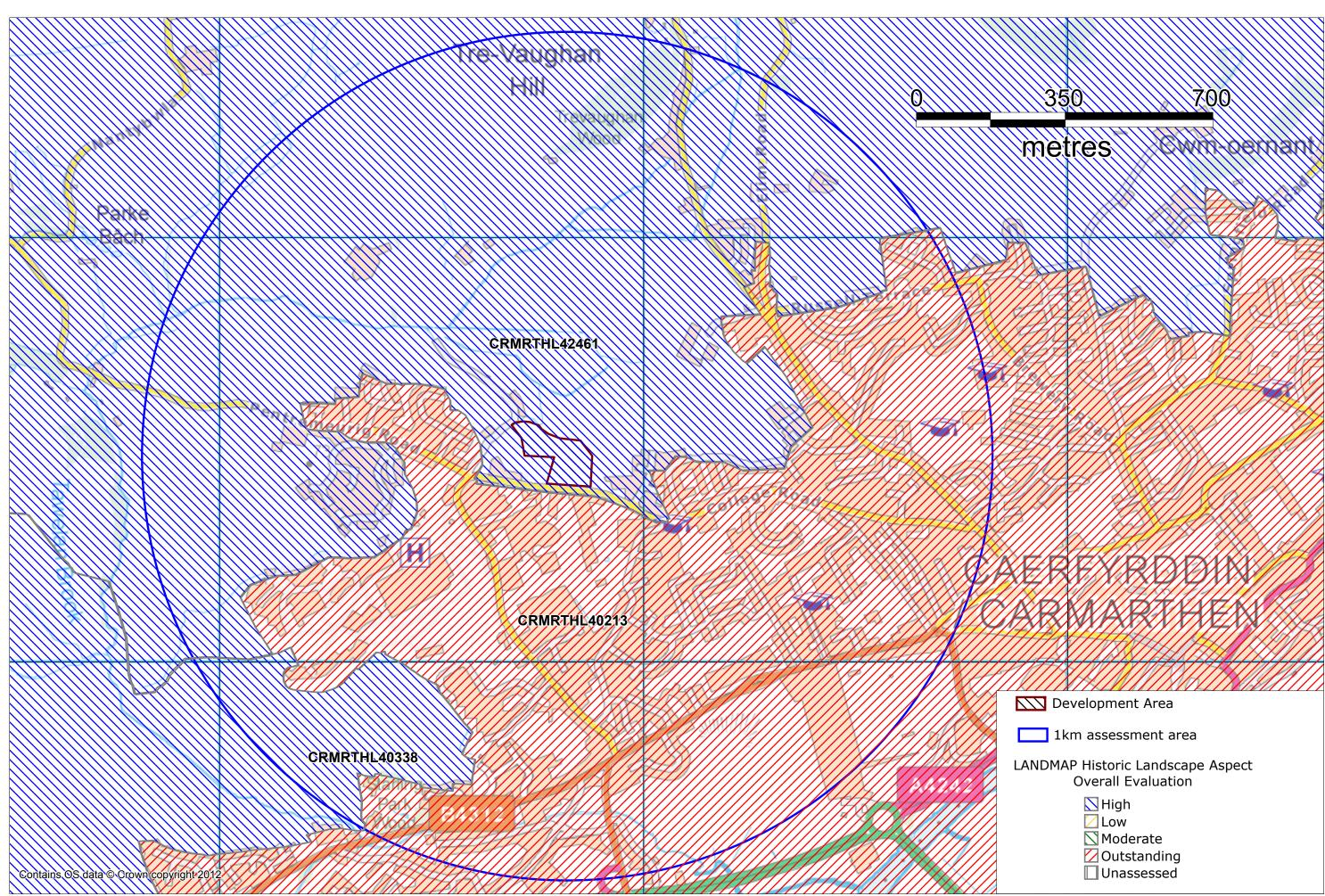
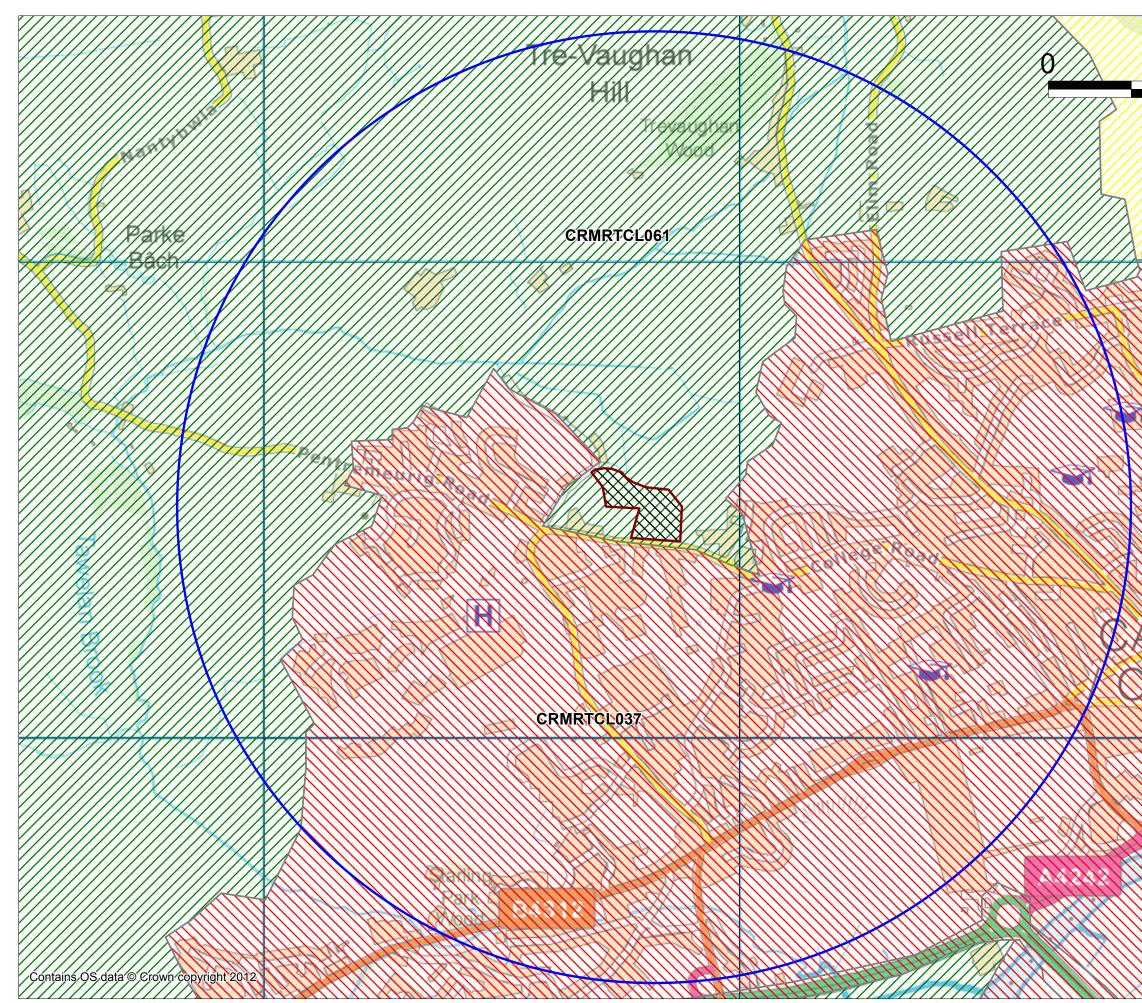
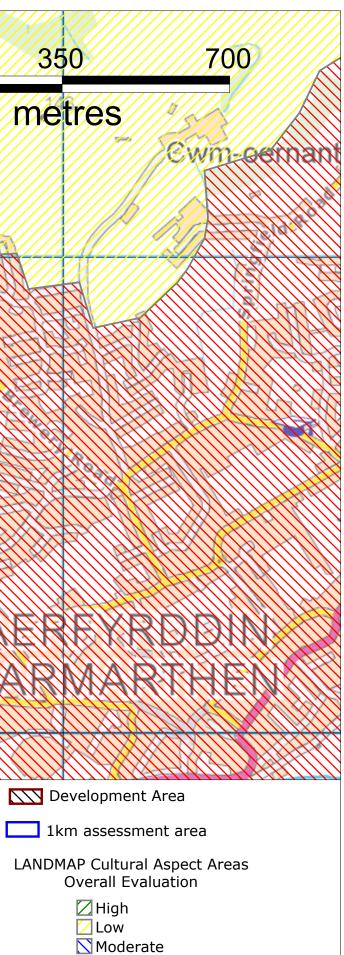


Figure 7: The 1km assessment area showing the LANDMAP Historic Landscape aspect, labelled with LANDMAP Aspect Area Number



*Figure 8: The 1km assessment area showing the LANDMAP Cultural Landscape aspect areas, labelled with LANDMAP Aspect Area Number* 

Land North of College Road, Carmarthen Historic Environment Assessment



Outstanding

#### **10. Impact on Historic Environment Aspects**

**10.1** Following the impact assessment aspects of the historic environment around the proposed development site have been considered as outlined in the specification agreed by the Dyfed Archaeological Trust Heritage Management Section (see Appendix A).

#### **10.2 Scheduled Ancient Monuments and their settings**

10.2.1 There are no Scheduled Ancient Monuments within the 1km assessment area.

#### 10.3 Listed Buildings and their settings

10.3.1 There are 29 Listed Buildings within the revised 1km assessment area. Only two of these historic assets would experience any impact from the development, but the impact would be a Low or Very Low, indirect, visual impact. See Table 3, Figure 5 and Appendix B for details.

I D Number	Site Name	Site Type	Level of Direct Impact	Level of Indirect Impact	Level of Impact on Setting
21	TREVAUGHAN HOUSE	DWELLING	None	Low	None
26	TRINITY COLLEGE	CHAPEL	None	Very Low	None
4	ST MARY'S	CHURCH	None	None	None
6	PICTON'S MONUMENT	COMMEMORATI VE MONUMENT	None	None	None
7	PICTON TERRACE NOS.12-21	TERRACE	None	None	None
8	LIME GROVE MANSION	DWELLING	None	None	None
9	FOUNTAIN HALL	DWELLING	None	None	None
11	ST DAVID'S HOSPITAL	PSYCHIATRIC HOSPITAL	None	None	None
12	TRINITY COLLEGE	COLLEGE	None	None	None
13	OLD TOLL HOUSE	TOLL HOUSE	None	None	None
17	No.1, PICTON PLACE	HOUSE	None	None	None
18	UNION STREET NO.24	DWELLING	None	None	None
19	CEMETERY CHAPEL	CHAPEL	None	None	None
28	JOB'S WELL	DWELLING	None	None	None
30	THE LODGE AT ST DAVID'S HOSPITAL	LODGE	None	None	None
31	GWYNFRYN SERVICE RANGE	HOUSE	None	None	None
32	BROOK HOUSE	HOUSE	None	None	None
33	GATEPIERS, GATES AND RAILINGS TO S OF ST DAVID'S HOSPITAL	HOSPITAL GATES	None	None	None
34	GWYNFRYN	HOUSE	None	None	None
35	NO 8 AND FRONT RAILINGS	HOUSE	None	None	None
36	NO 9 AND FRONT RAILINGS	HOUSE	None	None	None

HISTORIC EITVII OIIITIETIT ASSESSITIETIT					
I D Number	Site Name	Site Type	Level of Direct	Level of Indirect Impact	Level of Impact on
			Impact		Setting
37	PENRHYN AND RAILINGS	UNKNOWN	None	None	None
38	RADNOR HOUSE AND FRONT RAILINGS	HOUSE	None	None	None
39	THE GRANGE	HOUSE	None	None	None
40	CHAPEL AT ST DAVID'S HOSPITAL	CHURCH	None	None	None
41	NO 27 INCLUDING RAILINGS AND GATES AND REAR GARDEN WALL	HOUSE; GARDEN WALLS; RAILING S; GATE	None	None	None
42	NO 28 INCLUDING RAILINGS	HOUSE; GARDEN	None	None	None
43	NO 29 PICTON TERRACE, INCLUDING GARDEN WALL, RAILINGS AND GATES	HOUSE; GARDEN WALL; RAILINGS ; GATES	None	None	None
46	PICTON TERRACE	TERRACE	None	None	None

Table 3: List of Listed Buildings within 1km which would experience an impact

#### 10.4 Previously Recorded Non-Designated Historic Assets and Buildings and their settings

10.4.1 There are no significant impacts on Non-designated Historic Assets and Buildings within 1km of the development site. There would be a Very Low, indirect, visual impact on one historic asset, with no impact on its setting. Further details in Table 4, Appendix B and Figure 5.

I D Number	Site Name	Site Type	Level of Direct Impact	Level of Indirect Impact	Level of Impact on Setting
1	TAWELAN MILL STREAM	MILL RACE	None	Very Low	None

Table 4: List of non-designated historic assets and buildings within 1km which would experience an impact

### 10.5 Newly identified sites of historic importance

10.5.1 Two newly recorded sites of historic importance were noted for this assessment at or near the development site. These are the post-medieval dwellings of Tynewydd and Ysgubor Stone, which border the development site (ID numbers 44 & 45).

#### 10.6 Registered Parks & Gardens and their essential settings.

10.6.1 There are no Registered Parks and Gardens within the 1km of the development area.

#### **10.7 Registered Historic Landscapes**

10.7.1 The development site does not lie within a Registered Historic Landscape.

10.7.2 Cadw's definition of the Tywi Valley Historic Landscape extends only as far north as Picton Terrace, 650 metres to the southeast of the development site.

10.7.3 The Dyfed Archaeological Trust have defined a much broader area for the Tywi Valley Historic Landscape, including a Carmarthen Historic Landscape Character Area which covers the whole of the built area of Carmarthen town as it existed in 1999. The northern border of this Character Area lies immediately to the south of the development site, on the opposite side of College Road.

10.7.4 The Cadw definition of the Tywi Valley Historic Landscape is currently recognised as the definitive boundary.

#### **10.8 Non-registered Historic Landscapes**

The development site does not lie in a Special Landscape Area.

#### 10.9 LANDMAP and landscape characterisation information

10.9.1 The proposed development would stand in the Newchurch LANDMAP Historic Landscape Aspect Area (CRMRTHL42461), see Figure 7, which is described as;

"Newchurch comprises dispersed farms, including some large holdings, hamlets, in a landscape of small fields and scattered woodland. Most significant archaeological element(s): Extant buildings - churches, chapels, mills, etc, Iron Age hillforts, Small industrial sites."

10.9.2 The overall evaluation of this Aspect Area is High. The justification for this is stated as *"This area scores highly in most categories but its potential and rarity scores are moderate... It is a typical example of a Carmarthenshire agricultural landscape."* 

10.9.3 The proposed development would stand in the extensive Rural Carmarthenshire LANDMAP Cultural Landscape Aspect Area (CRMRTCL061), see Figure 8, which is described as;

"Multi-faceted appearance but largely homogenous cultural use in the form of farming. The county of Carmarthenshire is so large, and indeed so topographically, culturally and socially diverse as between its various components, that it is not possible within resources to characterise all its cultural features other than those which have a special resonance. However, on the basis that historically, and currently, the principal cultural activity is farming, and recognising that the landscape changes from coastal flats to rugged and inaccessible high points riven by mountain river and stream valleys with undulating landscapes of soothing attractiveness, this catch-all designation appears to be appropriate." 10.9.4 The overall evaluation of this aspect area is High, "... for the varying topography of each of the areas being emblematic of the beauties of the countryside, and for the survival of its principal cultural activity of farming."

#### **10.10 Conservation Areas**

10.10.1 The development site does not lie within a conservation area.

10.10.2 There are 3 conservation areas within 1km of the centre of the development site, Pontgarreg & St Davids Hospital, Picton Terrace/Penllwyn Park and Parc Maen/St Davids Street. The proposed development would not be intervisible with these areas or affect their settings.

#### **10.11 Tir Gofal interests or requirements**

10.11.1 No Tir Gofal interests were identified.

#### 10.12 Buried archaeological potential

10.12.1 There is no evidence of buried archaeological potential at the development site, based on the field visit, historic mapping and aerial photographic research.

#### 10.13 Palaeoenvironmental potential

10.13.1 No palaeoenvironmental potential was identified at the development site.

#### 10.14 Hedgerows and field patterns

10.14.1 The proposed development site will lie within a pasture field which is currently defined by earth banks and hedgerows on three sides. The original western boundary is now mostly detached from the field due to the presence of a modern college to the west of the development sire. A modern fence separates the development side from this adjacent parcel.

#### 10.15 Ancient woodland

10.15.1 There are no areas of Ancient and Semi-natural Woodland within the 1km assessment area

#### 10.16 Place-names

10.16.1 There are no placenames of archaeological or historical significance surrounding the proposed development site.

#### 10.17 Cumulative impact

10.17.1 The proposed building would be one of a series of large, new buildings along the northern side of College Road, on land owned by the University.

#### 10.18 National Park

10.18.1 There are no National Parks close to the assessment area.

#### 11. Conclusion

- 11.1 There would not be a direct, physical impact on any recorded historic assets.
- 11.2 There would not be a significant indirect, visual impact on the historic environment, or on individual historic assets from the proposed development within the 1km radius assessment area.

11.2.1 Three non-statutorily protected historic assets within a 1km radius would experience a Very Low or Low indirect, visual impact from the development.

11.2.2 Two Listed Buildings within a 1km radius would experience a Very Low or Low indirect, visual impact from the development.

11.2.3 There are no Scheduled Ancient Monuments within a 1km radius of the development.

- 11.3 The proposed development site is situated on land which has been used a pasture land since at least the early 19<sup>th</sup> century. Historically it has been situated well outside the boundaries of Carmarthen town in a rural setting. There is no evidence of any activity at this location which would raise the possibility of buried archaeology at the development site.
- 11.4 No archaeological mitigation is thought necessary in association with the proposed development.

### 12. Reporting

12.1 Copies of this report will be provided to the client, The National Monument Record and the Regional Historic Environment Record.

#### 13. References

#### 13.1 Map sources

Ordnance Survey, 1811, 2" to 1 mile Original Surveyors drawing, Carmarthen Sheet St. Peter's Parish Tithe Map, 1838 St. Peter Parish Tithe Apportionment, 1837 Ordnance Survey, 1831, 1" to 1 mile scale, First Series, sheet 41 Ordnance Survey, 1890, 1:2500 Scale First Edition Ordnance Survey, 1906, 1:2500 Scale Second Edition Ordnance Survey, 1936, 1:2500 Scale Ordnance Survey, 1969, 1:2500 Scale

#### 13.2 Web-based materials

RCAHMW, Historic Wales Portal Research Framework for the Archaeology of Wales, www.archaeoleg.org.uk

#### **13.3 Published sources**

Cadw, 2011, Conservation Principles for the sustainable management of the historic environment of Wales,

Cadw & CCW, 2007, Guide to the Good Practice on using the Register of Landscapes of Historic Interest in Wales in the planning and development process.

James, T, 1980, *Carmarthen: An Archaeological and Topographical Survey* Welsh Office, 1996, *Planning and the Historic Environment: Archaeology* Welsh Office Circular 60/96

#### 13.4 Unpublished sources

Trysor, 2015, Specification for an Historic Environment Assessment for Area 1, North of Main UWTSD Campus In Carmarthen

### 13.5 Data Sources

Dyfed Archaeological Trust, Historic Environment Record, data received 22/10/2015

Cadw, Listed Building all-Wales dataset, supplied August 2015

Cadw, Parks and Gardens all-Wales dataset, supplied August 2015

- Cadw, Scheduled Ancient Monument all-Wales dataset, supplied August 2015
- Cadw, Registered Historic Landscapes dataset, supplied June 2014
- Cadw, Historic Landscape Characterisation dataset, supplied June 2014

Note: We have been told specifically by Cadw not to use Historic England, 2015, *The Setting of Heritage Assets Historic Environment Good Practice Advice in Planning Note 3* as it directly relates to NPPF in England and therefore is not suitable for use in Wales .

#### 14. Reliability & Limitations of Sources

- 14.1 In line with the requirements of the CIfA Standards & Guidance notes for undertaking Desk-based Assessments (CIfA, 2014, Point 3.3.6), the following observations on the usefulness and reliability of the sources used have been made.
- 14.2 The cartographic sources used include a range of Ordnance Survey maps produced during the 19<sup>th</sup> and 20<sup>th</sup> centuries, all of which provided clear and accurate representations of the evolving landscape of the assessment area. The earliest map source was the 1811 Ordnance Surveyors Original Surveyors Drawings, of which a good digital copy is available through the British Museum website.
- 14.3 The main source of data for the assessment was the Dyfed HER. The National Monuments Record for Wales was also used.

14.3.1 HER data supplied by the Dyfed Archaeological Trust included many recorded which had imprecise grid-references, and a number of sites which were poorly located. For example, the record for Carmarthen Roman town locates it well to the west of its actual location as its grid-reference in the HER is only a 4-figure reference. Where necessary these grid-references were amended in the project dataset and the Dyfed HER will be supplied accurate grid-reference where they have been created, in notes tabulated below;

PRN	NAME	ТҮРЕ	Record created?	Trysor comments
45	TAWELAN MILL STREAM	Mill Race	Record created	
46	REDCORSE MILL?	Water Mill	No record created	Documentary sources only
64	ST BARBARA'S CHAPEL	Chapel	No record created	Documentary source only, location not known
69	MORIDUNUM DEMETARUM	Town	No record created	Outside study area, poor location, needs more accurate NGR
93	LOWER WOOLLEN FACTORY; VELINGANOL; CARMARTHEN PAPER MILL	Woollen Mill, Paper Mill, Corn Mill	Excluded	
94	ST DAVIDS	Mill Pond	Excluded	
95	UPPER WOOLLEN FACTORY	Woollen Mill	Excluded	
96	ST DAVIDS	Mill Pond	Record created	Minor

			Record	Trysor
PRN	NAME	ТҮРЕ	created?	comments
	BARRACKS THE	Magazine,Barra	Record created	The 19th century
		cks		barracks was
104		0110		completely
101				replaced in the
				1970s
	CARMARTHEN PARK	Cycle Track	No record	NGR is wrong
105			created	should be
				SN4059719880
10/	ST MARY'S	Church	Record created	Duplicated by PRN
106				61927
107	ST DAVID'S	Church	Excluded	
131	ALL SAINTS	Church	Record created	
100	PICTON'S	Commemorativ	Record created	Duplicated by PRN
138	MONUMENT	e Monument		61852
	UNION STREET	Chapel	Excluded	
143	CHAPEL; HOEL			
	UNDEB CHAPEL			
144	ST DAVIDS AVENUE	Ropewalk	Excluded	
	PICTON TERRACE	Terrace	Record created	Overall number for
154	NOS.12-21			Terrace
177	WATER STREET	Toll House	Excluded	
	LIME GROVE	Dwelling	Record created	
183	MANSION	5		
184	FOUNTAIN HALL	Dwelling	Record created	
185	GREEN HALL	Dwelling	Record created	
	ST DAVID'S	Psychiatric	Record created	
	HOSPITAL; JOINT	Hospital		
	COUNTIES LUNATIC			
	ASYLUM FOR			
200	CARMARTHENSHIRE			
	CARDIGANSHIRE			
	AND			
	PEMBROKESHIRE			
201	TRINITY COLLEGE	College	Record created	
	OLD TOLL HOUSE	Toll House	Record created	Better NGR is
217				SN3992519777,
217				duplicated by PRN
				20339
229	LAMMAS STREET	Dwelling	Excluded	
229	NO.61	_		
235	WATER ST. MASTER	Milestone	Excluded	
230	MILESTONE			
205		Deleted	No record	Deleted record
295			created	
201	ANTELOPE; PICTON	Public House	Excluded	
301	<b>TERRACE NO 2</b>			
	FOX AND	Public House	Excluded	
349	TERRIER; WATER			
	STREET			
251	FRIEND'S	Public House	Record created	Better NGR is
351	ARMS; JOHNSTOWN			SN3991019772

Historic Environment Assessment					
PRN	NAME	ТҮРЕ	Record created?	Trysor comments	
357	GOLDEN KEY; ANTELOPE; PICT ON TERRACE NO 2	Public House	Excluded		
366	HATTER'S ARMS; NEAR WATER STREET GATE	Public House	Excluded		
367	HOLLY BUSH; NEAR WATER STREET GATE	Public House	Excluded		
388	MILFORD ARMS 87 LAMMAS STREET	Public House	Excluded		
390	MORGAN ARMS; WATER STREET NO 37	Public House	Excluded		
404	RAILWAY TAVERN; LAMMAS STREET NO 75	Public House	Excluded		
413	ROYAL OAK; MONUMENT HILL	Public House	Record created		
424	SQUARE AND COMPASS; WATER STREET NO 43	Public House	Excluded		
437	THREE HORSE SHOES; MAGAZINE ROW NO 8	Public House	Excluded		
440	THREE TUNS;LAMMAS STREET	Public House	Excluded		
3382	SARN HELEN (S); SARN ELEN (S); VIA OCCIDENTALIS	Road	No record created	Outside study area, needs a better NGR	
9868	CASTLE CRISPIN	Hillfort	No record created	Place name and now built over	
10546	CARMARTHEN	Town	NO record created	Overall number not necessary for this project	
10609	WAUNIAGO	Ridge and Furrow	No record created	Minor, destroyed	
10611	TRE- FECHAN; TREVAUGH AN	Settlement	No record created	Documentary only	
10613	PARC Y CASTELL	Unknown	No record created	Place name only	
10619	WHITE MILL	Water Mill	No record created	Documentary source only, location not know	

Historic Environment Assessment					
PRN	NAME	ΤΥΡΕ	Record created?	Trysor comments	
10629	ABERGWILI	Battle Site	No record created	Outside study area - poor location, should be in Abergwili	
11003	GREEN COLLECTION THE	Findspot	No record created	Findspot, unlocated, possibly on the Carmarthen to Cynwyl Elfed road	
11859	DRINNON STREAM	Findspot	No record created	Unknown location	
11950	CARMARTHEN	Findspot	No record created	Findspot, Poor location	
11951	CARMARTHEN	Findspot	No record created	Findspot, Poor location	
12914	CARMARTHEN ROMAN FORT	Findspot	No record created	Outside study area, poor location, needs more accurate NGR	
13599	ALLOTMENT GARDENS PICTON TERRACE	Findspot	Excluded		
16451	RHYD Y BONT	Bridge	Record created	Minor	
17463	ROYAL OAK COMMON	Gallows	No record created	Documentary source only, location not known	
20246		Wall	Record created	Site type needs changing to HOUSE	
20247	PICTON TERRACE NOS.22-29	Terrace	No record created	Covered by other records, NGR needs amending	
20289	MODEL VCP SCHOOL	School	Excluded	<u> </u>	
20307	UNION STREET NO.24	Dwelling	Record created		
20316	BANDSTAND	Pavilion	Excluded		
20321	CEMETERY CHAPEL	Chapel	Record created		
20322		Gate	Record created	Destroyed, replaced by modern gate piers	
20335	TREVAUGHAN HOUSE	Dwelling	Record created		
20339	ST.CLEARS ROAD NO.1	Dwelling	No record created	Duplicate of PRN 217	

			Historic Environme Record	Trysor
PRN	NAME	TYPE	created?	comments
20340	ST.CLEARS ROAD NO.18; WOODBINE COTTAGE; WOODBIN E HOUSE	Dwelling	Excluded	This is recorded as a Listed Building in the HER but there is not a record for it in the August 2015 Listed Building dataset. Very modernised, maybe delisted
20341	PETERWELL	Dwelling	Excluded	
20409	SIR THOMAS POWELL'S GRAMMAR SCHOOL	School	No record created	Outside study area, poor location, needs more accurate NGR
20440		Findspot	No record created	Jumbled record , findspots all over Caramarthen
20515	QUAY THE	Warehouse,Mee ting House	No record created	Outside study area, poor location
20635	JOBS WELL	Well	No record created	Their location is unknown but will not be in development area
20832	MORAVIAN CHAPEL	Nonconformist Meeting House	No record created	Not located, probably outside study area
23232	FFYNNONDRAIN POORHOUSE	Workhouse	No record created	Only 4 figure NGR, Ffynnondrain lies to the north, outside the study area
23251	ABERGWILI SCHOOLS	School	No record created	Outside study area - poor location
23534	WHITE MILL WOOLLEN FACTORY	Woollen Mill	Record created	
23535	PENTRE-SIL	Gravel Pit	Excluded	
23537	JOBS WELL GAS WORKS	Gas Works	No record created	Documentary source only, gasworks removed by 1964
23538	JOB'S WELL COTTAGES	Terrace	Record created	Actually seems to be three houses not four, what looks like a fourth one on OS mapping is actually lean to the south. There were only ever three gardens

		I	Historic Environment Assessment		
PRN	NAME	ТҮРЕ	Record created?	Trysor comments	
23539	GLAN BRYN VILLA	Cottage	Record created		
23548		Sunday School	Record created		
24203	CARMARTHEN FURNACE BANK	Bank (financial)	No record created	Not located, probably outside study area	
24207	CARMARTHEN BANK; WATERS JONES AND CO.	Bank (financial)	No record created	Not located, probably outside study area	
24939		Deleted	No record created	Deleted record , duplicate of 184	
25073	JOB'S WELL; FFYNNON JOB	Dwelling	No record created	Demolished to make way for 39912. 25073 is not a Listed Building, and it is not intact	
25629	PENTRE MEURIG	Dwelling	No record created	The farmhouse this seems to refer to lay t the north of road and has now gone, being replaced by a modern housing estate	
25699	TRINITY COLLEGE	Chapel	Record created		
30029	TAWELAN BROOK	Flood Defence	Record created	Minor	
39911	JOB'S WELL	Bath House	No record created	Their location is unknown but will not be in development area	
39912	JOB'S WELL	Dwelling	Record created		
43087	THE DIOCESAN HIGH SCHOOL FOR GIRLS; LIME GROVE HIGH SCHOOL	School	No record created	Assessed under PRN 183	
44752	STARLING PARK HOUSE	Mansion	Record created		
47590	PENTREMEURIG FARM	Findspot	No record created	Find spot	
60950	THE LODGE AT ST DAVID'S HOSPITAL	Nhs Lodge	Record created		
61612	LISTED BUILDING IN CARMARTHEN COMMUNITY	Flats	Excluded		
61620	LISTED BUILDING IN CARMARTHEN COMMUNITY	House	Record created		
61658	BLOCK W OF FORMER LAUNDRY, ST DAVID'S HOSPITAL	Unknown	Excluded		

	Historic Environment Assessme					
PRN	NAME	ТҮРЕ	Record created?	Trysor comments		
61659	BROOK HOUSE	House	Record created			
61661	CAST-IRON DRINKING FOUNTAIN IN CARMARTHEN PARK	Drinking Fountain	Excluded			
61663	CORRIS, INCLUDING FRONT RAILINGS AND GATES	House	No record created	Overall PRN 154 used.		
61666	FORMER LAUNDRY AT SAINT DAVID'S HOSPITAL	Unknown	Excluded			
61668	GATE TO CARMARTHEN PARK FROM PICTON TERRACE	Gateway	Excluded			
61669	GATEPIERS, GATES AND RAILINGS TO S OF ST DAVID'S HOSPITAL	Hospital Gates	Record created			
61672	GWYNFRYN	House	Record created			
61696	NO 8 AND FRONT RAILINGS	House	Record created			
61698	NO 9 AND FRONT RAILINGS	House	Record created			
61700	PENRHYN AND RAILINGS	Unknown	Record created			
61703	PRESELI	Unknown	Excluded			
61704	RADNOR HOUSE AND FRONT RAILINGS	House	Record created			
61708	THE GRANGE	House	Record created			
61830	CHAPEL AT ST DAVID'S HOSPITAL	Nhs Hospital Chapel	Record created			
61852	THE PICTON MONUMENT	Monument	No record created	Duplicate of PRN 138		
61853	MILESTONE	Milestone	Excluded			
61863	CHURCH OF ST DAVID/EGLWYS DEWI SANT	Church	Excluded			
61867	CASTLE HOUSE, INCLUDING RAILINGS AND GATES	House & Forecourt Wall,railings and Gate	No record created	Overall PRN 154 used.		
61868	TY CLYD, INCLUDING FRONT RAILINGS AND GATES	House & Garden Walls & Railings and Gate	No record created	Overall PRN 154 used.		
61869	NO 15 INCLUDING GATE AND RAILINGS	House & Gates and Railings	No record created	Overall PRN 154 used.		

Historic Environment Assessment					
PRN	NAME	ТҮРЕ	Record created?	Trysor comments	
61870	NO 16 INCLUDING RAILINGS AND GATE	House & Garden Wall & Railings	No record created	Overall PRN 154 used.	
61871	NO 17 INCLUDING GATE AND RAILINGS	House,garden Wall & Railings	No record created	Overall PRN 154 used.	
61872	NO 18 INCLUDING RAILINGS AND GATE	House,garden Wall & Railings	No record created	Overall PRN 154 used.	
61873	NO 19 INCLUDING RAILINGS AND GATE	House,garden Wall & Railings	No record created	Overall PRN 154 used.	
61874	GER-Y-PARC, INCLUDING RAILINGS AND GATE	House & Garden Walls & Railings	No record created	Overall PRN 154 used.	
61875	SWN-Y-GWYNT, INCLUDING RAILINGS AND GATES	House & Railings	No record created	Overall PRN 154 used. The NGR for this one puts it in the middle of Union Street, not on the hosue	
61876	NO 22 INCLUDING WALL, RAILINGS AND GATE	House & Wall and Railings	No record created	Overall number created for the block of houses	
61877	NO 23 INCLUDING RAILINGS AND GATE	House & Walls and Railings	No record created	Overall number created for the block of houses	
61878	LLWYN CELYN, INCLUDING RAILINGS AND GATES	House,garden Wall & Railings	No record created	Overall number created for the block of houses	
61879	COED FRYN, INCLUDING RAILINGS AND GATES	House,garden Wall & Railings	No record created	Overall number created for the block of houses	
61880	PORTH ANGEL, INCLUDING REAR GARDEN WALL TO PICTON PLACE	House and Garden Wall	No record created	Overall number created for the block of houses	
61881	NO 27 INCLUDING RAILINGS AND GATES AND REAR GARDEN WALL	House & Garden Walls & Railings and Gate	Record created		
61882	NO 28 INCLUDING RAILINGS	House & Garden	Record created		

PRN	NAME	ТҮРЕ	Record created?	Trysor comments
61883	NO 29 PICTON TERRACE, INCLUDING GARDEN WALL, RAILINGS AND GATES	House & Garden Wall & Railings and Gates	Recrod created	
61927	ROMAN CATHOLIC CHURCH OF ST MARY	Roman Catholic Church	No record created	Duplicate of PRN 106
10404 7		Orchard	Excluded	
10775 9	BRON-Y-DRE	Military Headquarters	No record created	No longer extant, and house assessed under another record

Table 5: Comments on HER data supplied for the assessment

14.3.2 The National Monuments Record is available online, through Coflein. It was found that the NMR contains many records, but these predominantly duplicate the records of the HER and Cadw's listed buildings records and were therefore of limited use for this assessment. Aerial photographs of some historic assets which are available through the RCAHMW's Coflein website were of some use in informing the assessment.

- 14.4 Cadw's Listed Buildings descriptions were accessed via the Historic Wales Portal where necessary. These records were generally found to be informative and accurate.
- 14.5 Google Earth aerial images of the assessment area were also used online. These date to 2006, 2009, 2010 and 2015 and provide good coverage for the whole assessment area. More recent aerial images used on the People's Collection for Wales's website were also used and found to be generally clear and useful.

Jenny Hall & Paul Sambrook Trysor, November, 2015

## **Appendix A: Specification**

#### SPECIFICATION FOR AN HISTORIC ENVIRONMENT ASSESSMENT FOR AREA 1, NORTH OF MAIN UWTSD CAMPUS IN CARMARTHEN

#### 1. Introduction

1.1 Catrin Evans of University of Wales Trinity Saint David, Carmarthen, has commissioned Trysor heritage consultants to write an Historic Environment Assessment for the-development of the field to the north of College Road, Carmarthen.

1.2 The Chartered Institute for Archaeologist's *Standard and Guidance for Historic Environment Desk-based Assessment* (CIfA, 2014) was used to write this specification.

#### 2. The proposed development

2.1 The development site is a field, centred on SN3982020485, and lies to the north of College Road, north of the main campus of University of Wales Trinity St David, in Carmarthen. The field is irregular in plan and approximately 1.5 hectares in size.

2.2 It is proposed that a building will be built in the eastern part of the field with an access road to its west. The exact design of the building is still being developed but Trysor have been told to allow for a 3 storey building, approximately 16 to 17 metres high.

2.3 The building will house offices for between 15 to 20 creative sector companies including S4C, who are relocating their headquarters from Cardiff to Carmarthen. There will also be an auditorium, café and networking space within the building for staff, students, companies and the public to use.

#### 3. Planning context of the proposed development

3.1 A planning application has not been submitted for this development yet.

3.2 This assessment is to provide sufficient information on the potential historic environment resource, and the effect of the development on this resource, to allow interested parties to make an informed decision about the impact of the proposal.

#### 4. Objective of the specification

4.1 The objective of this specification is to outline the method to be used for the assessment in order to identify any potential historic environment dimension associated with the proposed planning applications, in line with the Chartered Institute for Archaeologist's *Standard and Guidance for Historic Environment Desk-based Assessment* (CIfA, 2014)

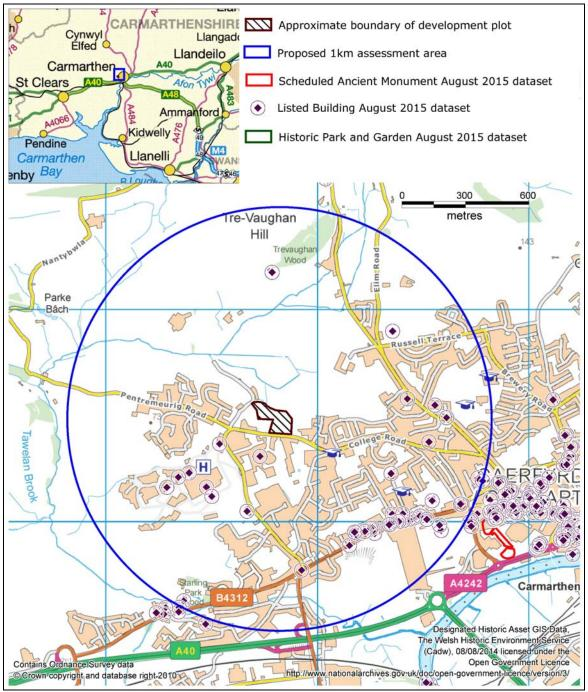


Figure 1: The location of the development and the proposed 1km assessment area

#### 5. Scope of Work

**5.1** The assessment will initially consider known historic assets within a 1km radius circle centred on SN3982020485, the approximate centre of the development area (see Figure 1). Some historic assets may be excluded from further assessment once the importance, proximity and intervisibility of sites has been established.

**5.2** The following components of the historic environment will be considered, where relevant;

- a. Scheduled Ancient Monuments (SAMs) and their settings.
- b. Listed buildings and their settings.
- c. Previously Recorded Non-Designated Historic Assets and Buildings and their settings
- d. Newly identified sites of historic importance
- e. Registered Parks and Gardens and their essential settings.
- f. Registered Historic Landscapes
- g. Non-registered historic landscapes
- h. LANDMAP and landscape characterisation information
- i. Conservation Areas
- j. Any Tir Gofal interests or requirements
- k. Buried archaeological potential
- 1. Palaeoenvironmental potential
- m. Hedgerows and field patterns
- n. Ancient woodland
- o. Place-name evidence
- p. Cumulative impacts, e.g. static caravans etc in close proximity
- q. National Parks

**5.3** An assessment will be made of the development's possible impact on all known archaeological and historic sites recorded in the Regional Historic Environment Record (HER), the National Monuments Records (NMR), the National Museum of Wales' Artefact Records, and Cadw's SAM and Listed Building registers within the revised study areas.

**5.4** This assessment will be based on criteria guided by *Welsh Office Circular 60/96* and the ASIDOHL2 Process outlined in the *Guide to Good Practice on using the Register of Landscapes of Historic Interest in Wales in the Planning and Development Process.* 

**5.5** Historic Ordnance Survey maps and tithe map will be consulted to guide the assessment, as well as aerial photographs. Archive sources and documents will be also be consulted.

**5.6** A site visit will be carried out in accordance with Chartered Institute for Archaeologists' *Standard and Guidance for Historic Environment Desk-based Assessment*. The site visit will be record any unknown features in the vicinity of the proposed development. It will also assess the condition of known historic assets. A rapid record of features will be made, including a written description on pro-forma record sheets.

**5.7** Colour digital photographs will be taken, using a 16M pixel camera. A written record will be made on site of the photographs taken. Appropriate photographic scales will be used.

#### 6. Reporting

**6.1** A written report will be submitted to the client to inform the current planning application. The report will include;

- a. a non-technical summary
- b. a site location plan
- c. a bibliography
- d. a limited gazetteer of all historic assets included in the assessment giving significance and impact, with descriptions.
- e. an assessment of the value and significance of each historic asset
- f. an assessment of the impact of the proposed development on the historic assets of the study area impacts will be assessed whether negative or positive, direct or indirect.
- g. statement of the local and regional context of the historic assets identified as have being impacted on by the development.
- h. statement on reliability of resources used during assessment.

**6.2** The report will be guided by the requirements of Annexe 2 of the Chartered Institute for Archaeologists' *Standard and Guidance for Historic Environment Desk-based Assessment*. Copies of the report will be provided to the client, the Regional Historic Environment Record and the National Monuments Record.

#### 7. Sources

Cadw & CCW, 2007, Guide to Good Practice on using the Register of Landscapes of Historic Interest in Wales in the Planning and Development Process – Revised  $(2^{nd})$  edition including revision to the assessment process (ASIDOHL2).

Chartered Institute for Archaeologists, 2014, Standard and Guidance for Historic Environment Desk-based Assessment.

Welsh Office Circular 60/96; Planning and the Historic Environment: Archaeology (1996)

#### 8. Health & Safety

Trysor will undertake a risk assessment in advance of any field visit in accordance with their health and safety policy.

#### 9. Dissemination

A summary of the work undertaken and its findings will be submitted to *Archaeology in Wales* if appropriate. Paper copies of the report will be submitted to the regional Historic Environment Record, as well as the National Monument Record as well as in pdf format.

#### **10. Archive**

The paper archive will be deposited with the National Monuments Record, including a copy of the final report. This archive will include all written, drawn and photographic records relating directly to the investigations undertaken. Photographs will be supplied in TIFF format in a file size greater than 11MB, following the standard required by the RCAHMW.

#### **11. Resources to be used**

Two members of staff will undertake the assessment. They will be equipped with standard field equipment, including digital cameras, GPS and first aid kits. Trysor have access to the computer hardware and software required to deliver the completed final report and archive to a professional standard.

#### 12. Qualification of personnel

Trysor is a Registered Organisation with the Chartered Institute for Archaeologists and both partners are Members of the Chartered Institute for Archaeologists, <u>www.archaeologists.net</u>

Jenny Hall (BSc Joint Hons., Geology and Archaeology, MCIfA) had 12 years excavation experience, which included undertaking watching briefs prior to becoming the Sites and Monuments Record Manager for a Welsh Archaeological Trust for 10 years. She has been an independent archaeologist since 2004 undertaking a variety of work that includes upland survey, desk-based assessments and assessments, and watching briefs.

Paul Sambrook (BA Joint Hons., Archaeology and Welsh, MCIfA, PGCE) has extensive experience as a fieldworker in Wales. He was involved with Cadw's pan-Wales Deserted Rural Settlements Project for 7 years. He also undertook Tir Gofal field survey work and watching briefs. He has been an independent archaeologist since 2004 undertaking a variety of work including upland survey, desk-based assessments/assessments, and watching briefs.

#### 13. Insurance & Professional indemnity

Trysor has Public Liability and Professional Indemnity Insurance.

#### 14. Project identification

The project has been designated Trysor Project No. 2015/497

Jenny Hall & Paul Sambrook Trysor October 2015

### Appendix B: Gazetteer of Historic Assets within 1 kilometre of the centre of the development site

ID number: 1	TAWELAN MILL STREAM MILL RACE			
HER PRN:	45 <i>NMR NPRN:</i>			
NGR: SN4009	120670 Grid reference taken at point along linear site			
Period:MedievaForm:DocumeSite Status:	al <b>Broadclass:</b> Water Supply and Drainage entary Evidence <b>Condition:</b> Damaged			
SAM	number: LB number: grade:			
Trysor Description:				
Rarity:	Not rare			
Distance from development:	280m to the northeast			
Group Value:	Associated with several historic mills in Carmarthen			
Evidential Value:	Historic mapping			
Historical Value:	Mention in records from the Reign of Henry III (13th century). Described in historical sources.			
Aesthetic Value:	None			
Communal Value:	None			
Setting: This stream was created in the 13th century by diverting the waters the Tawelan Brook near Trevaughan in order to supply several mills and around Carmarthen town with water. It continued to be used to power mills and other industries until the early 20th century when a woollen mill on College Road was still supplied by the stream. Housi and commercial developments since the 1920s have seen the stream now largely disappear from view, with only the northern section between Trevaughan and the area of Carmarthen Fire Station now visible as a water course, flowing through remaining agricultural land				
Significance:	Locally Important			
Any Direct Impact?:	No None			
Any Indirect Impact?:	No Very Low			
Level of Impact on Setting:	None			
<b>Comment on</b> <b>Impact:</b> The proposed building would be visible on the skyline to the sour of the surviving section of the stream. It would not represent a significant visual impact however, as several modern buildings a stand within the Trinity College complex along a similar sight-line considerable housing development has taken place along the ride to the south, roughly along the east-west line created by Glanna Road. The development would add another element into an alrea highly developed landscape. It would not impact unduly on view stream or its essential setting in the fieldscape to the north of Carmarthen.				

ID number: 2	2 ST DAVIDS
	MILL POND
HER PRN:	96 <i>NMR NPRN:</i>
NGR: SN4050	2036 Grid reference taken at centre of site
Period: Post Me	dieval Broadclass: Water Supply and Drainage
	entary Evidence Condition: Destroyed
Site Status:	
SAM Trysor Description:	Inumber:LB number:grade:Now destroyed and built over.
Rarity:	Not rare
Distance from development: Group Value:	Associated with the Upper and Lower Woollen Mills, Carmarthen
Evidential Value:	Historic mapping
Historical Value:	None
Aesthetic Value:	None
Communal Value:	None
Setting:	
Significance:	Minor Importance
Any Direct Impact?:	No
Any Indirect Impact?:	No
Level of Impact on Setting:	
Comment on Impact:	

ID number: 3	BARRACKS THE MAGAZINE; BARRACKS				
HER PRN:	104 NMR NPRN:				
<b>NGR:</b> SN4036	01992 Grid reference taken at centre of site				
Period: Post Me	edieval Broadclass: Defence				
<i>Form:</i> Building	g Condition: Destroyed				
Site Status:					
SAM Trysor Description:	I number:LB number:grade:The 19th century barracks were completely replaced by new buildings in the early 1970s.				
Rarity:	Not rare				
Distance from development: Group Value:	None				
Evidential Value:	Historic mapping				
Historical Value:	Described in historic sources				
Aesthetic Value:	None				
Communal Value:	None				
Setting:					
Significance:	Locally Important				
Any Direct Impact?:	No				
Any Indirect Impact?:	No				
Level of Impact on Setting:					
Comment on Impact:					

ID number: 4 ST MARY'S CHURCH					
HER PRN:	106 <i>NMR NPRN:</i> 6241				
NGR: SN40	34820234 Grid reference taken at centre of site				
Period: Post	Medieval <b>Broadclass:</b> Religious Ritual and Funerary				
Form: Build	ing Condition: Intact				
Site Status: Lis	sted Building				
	AM number: LB number: 9612 grade: II				
Trysor Description:					
Rarity:	Not rare				
Distance from development:	525m to the southeast				
Group Value:	None				
Evidential Value	Standing building, still in use				
Historical Value:	Described by Cadw for listing purposes				
Aesthetic Value:	An early example of a correct revived Gothic building by the Catholic architect Charles Hansom.				
Communal Value	e: Place of Worship				
Setting:	This church was built in an area of fields to the north of Carmarthen town in the 1850s. During the later 19th century the town was already expanding northwards and by the second half of the 20th century the church was surrounded by housing developments. It still stands in its own cemetery with a Catholic school and associated playing fields to its south, hence retaining some open ground.				
Significance:	Nationally Important				
Any Direct Impact?:	No None				
Any Indirect	Νο				
Impact?:	None				
Level of Impact on Setting:	None				
Comment on Impact:	This building would not be intervisible with the proposed development. Buildings to the northwest would block views.				

ID number: 5 ALL SAINTS CHURCH					
HER PRN:	131	NMR	RNPRN:		
NGR:	SN40412060	Grid reference	taken at	centre of site	2
Period:	Post Medieva	Broa	adclass:	Religious Ri	tual and Funerary
Form:	Building	Cond	dition:	Converted	
Site Status	5:				
Trysor Descriptio	SAM num	ber:	LB nun	nber:	grade:
Rarity:	Not	common			
Distance fr developme		n to the east			
Group Valu	<i>le:</i> Asso	ociated with Carm	narthen G	aol	
Evidential	Value: Star	nding building, co	nverted in	nto a dwelling	]
Historical	Value: Non	None			
Aesthetic \	<b>/alue:</b> An a	attractive ecclesia	istical bui	ding	
Communal	Value: Forr	ner place of wors	hip		
Setting:	Hou in it	se. Stone taken f s construction. It	from the ( has been	Gaol Chapel a converted in	9, to the rear of Lime Grove t Carmarthen Gaol was used to a private residence in built to its western side.
Significand	ce: Loca	ally Important			
Any Direct Impact?:	No Non	e			
Any Indire Impact?:	<i>ct</i> No Non	e			
Level of In on Setting		e			
Comment o Impact:		building would n ses and trees to t			the proposed development. iews.

ID number: 6	5 PICTON'S MONUMENT COMMEMORATIVE MONUMENT			
HER PRN:	138 <b>NMR NPRN:</b> 32669			
NGR: SN4027	1995 Grid reference taken at centre of site			
Period: Post Me				
Form: Structu				
	d Building			
SAN Trysor Description:	I number: LB number: 9503 grade: 11			
Rarity:	Not common			
Distance from development:	610m to the southeast			
Group Value:	None			
Evidential Value:	Standing structure			
Historical Value:	Described by Cadw for listing purposes			
Aesthetic Value:	A fine public monument			
Communal Value:	A public monument			
Setting:	The original Picton Monument was designed by John Nash and first erected in 1825-28 to commemorate General Thomas Picton, who died at the Battle of Waterloo. The present monument is a obelisk erected to replaced Nash's original in 1848. The memorial stands in a small garden forming an island in the middle of Picton Terrace, the main road leading west out of Carmarthen town.			
Significance:	Nationally Important			
Any Direct Impact?:	No None			
Any Indirect Impact?:	No None			
Level of Impact on Setting:	None			
Comment on Impact:The proposed development would not be visible from this location. Houses on rising ground to the northwest would block views.				

ID num	<b>ber:</b> 7	PICTON TERRA	N TERRACE N CE	IOS.12-21	
HER PRN:		154	NMR NPRN:		
NGR:	SN4046	2003 Grid ref	erence taken at	centre of site	
Period:	Post Me	dieval	Broadclass:	Domestic	
Form:	Building	)	Condition:	Intact	
Site Status	: Listed	d Building			
Trysor Descriptior			<i>LB nun</i> row dates to the 82150 (PRNs 618	late 1820s. It includes listed buildings	
Rarity:		Not rare			
Distance fr developme		700m to the so	outheast		
<i>Group Value:</i> A row of terraced houses with other terraces along the same roa			other terraces along the same road		
Evidential Value:		Standing buildings, in use			
Historical Value:		Described by Cadw for listing purposes			
Aesthetic Value:		Fine examples of three-storeyed terraced townhouses in the Georgian style			
Communal Value:		None			
Setting:		A row of nine terraced houses built along the northern side of Picton Terrace in the late 1820s or early 1830s. The row stands intact today and the houses remain in occupation.			
Significanc	e:	Nationally Imp	portant		
Any Direct Impact?:		No None			
Any Indire Impact?:	ct	No None			
	Level of Impact None on Setting:				
Comment on Impact:This building would not be intervisible with the proposed developm Houses on rising ground to the northwest would block views.					

<i>ID number:</i> 8 LIME GROVE MANSION DWELLING					
HER PRN:	183 <i>NMR NPRN:</i>				
<i>NGR:</i> SN4042	2520587 Grid reference taken at centre of site				
Period: Post Me	edieval <b>Broadclass:</b> Domestic				
Form: Building	g <i>Condition:</i> Converted				
Site Status: Liste	d Building				
SAN	Inumber: LB number: 82164 grade: II				
Trysor Description:					
Rarity:	Not rare				
Distance from development:	540m to the east				
Group Value:	None				
Evidential Value:	Standing building, used as offices by the local authority				
Historical Value:	Value: Described by Cadw for listing purposes				
Aesthetic Value:	e: The building still retains its appearance as a suburban residence				
Communal Value:	None				
Setting:	Built in the early 19th century on the road between Carmarthen and Trevaughan. At the time of its construction it lay outside Carmarthen town in a semi-rural setting. During the 20th century the town expanded and Lime Grove is now surrounded by housing estates.				
Significance:	Nationally Important				
Any Direct Impact?:	No None				
Any Indirect Impact?:	No None				
Level of Impact on Setting:	None				
Comment on Impact:	This building would not be intervisible with the proposed development. Buildings and trees to the west would block views.				

ID number: 9 FOUNTAIN HALL DWELLING					
HER PRN:	184 <b>/</b>	VMR NPRN:	17339		
NGR: SN4061	020498 Grid refere	ence taken at	centre of site		
Period: Post Me	dieval E	Broadclass:	Domestic		
Form: Building	, C	Condition:	Converted		
Site Status: Liste	d Building				
SAM Trysor Description:	number:	LB num	n <b>ber:</b> 9445 <b>g</b> r	ade: II	
Rarity:	Not rare				
Distance from development:	730m to the east				
Group Value:	Associated with the	he Grange in	the 20th century		
Evidential Value:	Standing building, converted into multiple dwellings				
Historical Value:	Described by Cadw for listing purposes				
Aesthetic Value:	Still retains some of its 18th century character externally				
Communal Value:	None				
Setting: This dwelling was built as a minor gentry house in the early 18th century in a semi-rural landscape, to the eastern side of the road between Carmarthen and Trevaughan. During the early 20th century was used as the farmhouse on the Home Farm serving The Grange, new residence built on adjacent land to the west. In modern times Fountain Hall has divided into several flats, but externally some of it original character can still be discerned. Carmarthen town has also expanded considerably and the house is now within a built up, urbar environment.				n side of the road he early 20th century it serving The Grange, a st. In modern times externally some of its rthen town has also	
Significance:	Nationally Import	tant			
Any Direct Impact?:	No None				
Any Indirect Impact?:	No None				
Level of Impact on Setting:	None				
Comment on Impact:	This building wou Buildings to the v			proposed development.	

ID num	<b>ber:</b> 10 (	GREEN HALL			
	I	DWELLING			
HER PRN:	185	NMR NPRN:			
NGR:	SN40592048	Grid reference taken at	centre of site		
Period:	Post Medieval	Broadclass:	Domestic		
Form:	Building	Condition:	Intact		
Site Status	:				
Trysor Descriptior	n: centu betwe 1811 show centu	Inumber:LB number:grade:This dwelling was built as a minor gentry house in the early 19th century in a semi-rural landscape, to the western side of the road between Carmarthen and Trevaughan. It appears to be shown on the 1811 Ordnance Survey Original Surveyors Drawings and is clearly shown on a map of 1834. The house has been modernised in the 20th century but still stands intact within its own large, walled garden alongside Fountain Hall Road.			
Rarity:	Not ra	are			
Distance fr		to the east			
developme Group Valu					
Evidential	Value: Stand	Standing building, in use			
Historical N	Value: None	None			
Aesthetic V	/alue: None				
Communal	Value: None				
Setting:	centu betwe 1811 show centu along consid	ry in a semi-rural landsc een Carmarthen and Trev Ordnance Survey Origin n on a map of 1834. The ry but still stands intact side Fountain Hall Road.	inor gentry house in the early 19th ape, to the western side of the road vaughan. It appears to be shown on the al Surveyors Drawings and is clearly house has been modernised in the 20th within its own large, walled garden Carmarthen town has also expanded tentury and the house is now within a built		
Significanc	e: Local	y Important			
Any Direct Impact?:	No None				
Any Indire Impact?:	<i>ct</i> No None				
Level of In on Setting:	-				
Comment o Impact:		building would not be intended of the second s	ervisible with the proposed development. ock views.		

	HISTORIC Environment Assessment			
ID number: 1	ST DAVID'S HOSPITAL; JOINT COUNTIES LUNATIC			
	ASYLUM PSYCHIATRIC HOSPITAL FOR			
	CARMARTHENSHIRE CARDIGANSHIRE AND			
	PEMBROKESHIRE			
HER PRN:	200 <i>NMR NPRN:</i> 100196			
NGR: SN3947	7520170 Grid reference taken at centre of site			
Period: Post Me	edieval <b>Broadclass:</b> Health and Welfare			
Form: Building	g Condition: Intact			
Site Status: Liste	d Building			
SAN	Inumber: LB number: 9456 grade: 11			
Trysor	Ĵ			
Description:				
Rarity:	Not common			
Distance from	320m to the southwest			
development:	S2011 to the southwest			
Group Value:	Part of a large complex of former hospital buildings			
<b>F</b> acial and the <b>1</b> Marks and				
Evidential Value:	Standing building, reused as offices			
Historical Value:	Described by Cadw for listing purposes			
Aesthetic Value:	A major Victorian hospital with contemporary ideas on hospital planning			
Communal Value:	of the period evident in its layout Former hospital			
communar value.				
Setting:	This large hospital complex was first built in 1865 as a Lunatic Asylum to serve the three counties of southwest Wales. It was located in a			
	semi-rural area to the west of Carmarthen town, to the west of the existing Presbyterian College, later Trinity College. It was situated in an			
	elevated position, with good views southwards towards the lower Tywi			
	valley. During modern times it became St. David's Hospital, which			
	specialised in mental health treatment. The hospital closed in 2003 and is now owned by Carmarthenshire County Council and used for offices			
	and administration. Some buildings have been retained by the NHS and are still used for mental health care.			
Significance:	Nationally Important			
Arres Dires of				
Any Direct Impact?:	No None			
Any Indirect Impact?:	No None			
1				
Level of Impact on Setting:	None			
<b>-</b>				
Comment on	This building would not be intervisible with the proposed development.			
Impact:	The buildings of Trinity College would block views.			

ID number: 12	2 TRINITY COLLEG	COLLEGE	
HER PRN:	201	NMR NPRN:	23344
<b>NGR:</b> SN3972	820315 Grid refe	rence taken at	centre of site
Period: Post Me	dieval	Broadclass:	Education
Form: Building		Condition:	Intact
Site Status: Listed	d Building		
SAM Trysor Description:			nber: 9441 grade: 11 uilt as the South Wales and ge for teacher training in 1847-48.
Rarity:	Not rare		
Distance from development:	85m to the sout	h southwest	
Group Value:	None		
Evidential Value:	<i>Evidential Value:</i> Continues in use as a college		
Historical Value: Described by Cadw for listing purposes and in other historical source		purposes and in other historical sources	
<i>Aesthetic Value:</i> Listed for its architectural value as an early exa building in Wales		e as an early example of Puginian Gothic	
Communal Value:	Training college	2	
Setting:			
Significance:	Nationally Impo	ortant	
Any Direct Impact?:	No None		
Any Indirect Impact?:	No None		
Level of Impact on Setting:	None		
Comment on Impact:	Trees and mode development fre		dings would block views towards the ege buildings.

ID number: 13 OLD TOLL HOUSE TOLL HOUSE				
HER PRN:	217 <i>NMR NPRN:</i> 17613			
<b>NGR:</b> SN399	2519777 Grid reference taken at centre of site			
Period: Post M	ledieval Broadclass: Domestic; Transport			
<i>Form:</i> Buildin	ng Condition: Converted			
Site Status: Liste	ed Building			
Trysor	Mnumber: LB number: 9577 grade: 11			
Description:				
Rarity:	Not rare			
Distance from development:	650m to the south			
Group Value:	Part of the 19th century turnpike road system			
Evidential Value:	Standing structure, reused as a dwelling			
Historical Value:	Described by Cadw for listing purposes			
Aesthetic Value:	An unusual octagonal tollhouse which retains much of its external character			
Communal Value:	None			
Setting:	This octagonal, 19th century tollhouse was built at the side of the turnpike road to St. Clears on the western outskirts of Carmarthen. The 1811 Ordnance Survey Original Surveyors Drawings show the land here as unenclosed or common land, with no evidence of any building at this point. It also shows the road passing to the south of the building as a trackway, in its pre-turnpike state. By 1831, the Ordnance Survey maps show the road as a turnpike road, with the tollgate in place. It has survived to the present day but is now used as a private dwelling.			
Significance:	Nationally Important			
Any Direct Impact?:	No None			
Any Indirect Impact?:	No None			
Level of Impact on Setting:	None			
Comment on Impact:	Houses to the north would block views of the development.			

ID num	<b>ber:</b> 14	FRIEND' PUBLIC	'S ARMS; JO HOUSE	HNSTOWN
HER PRN:	35	1	NMR NPRN:	
NGR:	SN399101	9772 Grid refe	rence taken at	centre of site
Period:	Post Medie	eval	Broadclass:	Commercial; recreational
Form:	Building		Condition:	Restored
Site Status	;;			
Trysor Description	n: C u p s b	Ordnance Surve unenclosed or c point. The 1831 seems to show puilding than th	ey Original Surv common land, w I 1 inch to 1 mi a building at th nat which prese	<b>aber: grade:</b> The first half of the 19th century. The 1811 revors Drawings show the land here as with no evidence of any building at this le scale Ordnance Survey map of 1831 the site of the inn, although a smaller int stands here. The inn remains in use to own as "The Friends Arms".
Rarity:	C	Common		
Distance fr developme Group Valu	ent:	40m to the sou None	ith	
Evidential	Value: S	Standing buildir	ng, in use	
Historical	Value: N	None		
Aesthetic \	<i>lalue:</i> N	None		
Communal	Value: P	Public House		
Setting:	ti C u p s b	This Royal Oak was founded during the first half of the 19th century, to the northern side of the old Carmarthen to St. Clear's Road. The 1811 Ordnance Survey Original Surveyors Drawings show the land here as unenclosed or common land, with no evidence of any building at this point. The 1831 1 inch to 1 mile scale Ordnance Survey map of 1831 seems to show a building at the site of the inn, although a smaller building than that which present stands here. The inn remains in use to the present day but is now known as "The Friends Arms".		
Significand	:e: L	ocally Importa	nt	
Any Direct Impact?:		No None		
Any Indire Impact?:		No None		
Level of In on Setting		None		
Comment o Impact:	o <b>n</b> ⊦	Houses to the r	orth would bloo	ck views of the development.

<b>ID number:</b> 15		ROYAL ( PUBLIC	DAK, MONU HOUSE	MENT HILI	L
HER PRN:	413		NMR NPRN:		
NGR:	SN3995197	9 Grid refe	erence taken at	centre of site	
Period:	Post Mediev	al	Broadclass:	Commercial;	Recreational
Form:	Documenta	ry Evidence	Condition:	Converted	
Site Status	:				
Trysor Description	SAM nui n:	mber:	LB nun	nber:	grade:
Rarity:	Со	mmon			
Distance fr developme		)m to the sou	ıth		
Group Valu		ne			
Evidential	Value: Sta	anding buildi	ng, now a dwell	ing	
Historical	/alue: No	ne			
Aesthetic \	/alue: No	None			
Communal	Value: Fo	rmer public h	nouse		
Setting:	Or Hil 1:: Mc ou	This former inn was built sometime after the 1831 1 inch to 1 mile scale Ordnance Survey map, which shows this area at the west of Monument Hill to be undeveloped. It was certainly present by the time of the 1890 1:2500 scale Ordnance Survey map. It was built at the northern side of Monument Hill, at its junction with Jobs Well Road. The pub had gone out of use by the mid-1930s and it has been used as a private dwelling to the present day.			
Significanc	e: Lo	cally Importa	int		
Any Direct Impact?:		ne			
Any Indire	ct No	1			
Impact?:	No	ne			
Level of In on Setting:		ne			
Comment o Impact:	<b>no</b> Ho	ouses to the r	north would blo	ck views of th	e development.

ID number: 1	6 RHYD Y BRIDGE			
HER PRN: 16	451	NMR NPRN:		
NGR: SN4013	32104 Grid refe	erence taken at	centre of site	<u> </u>
Period: Post Me	edieval	Broadclass:	Transport	
Form: Structu	re	Condition:	Intact	
Site Status:				
SAM number: LB number: grade Trysor Description:				
2000112110111				
Rarity:	Common			
Distance from development:				
Group Value:	None			
Evidential Value:	Standing struct	ture		
Historical Value:	None			
Aesthetic Value:	Aesthetic Value: None			
Communal Value: Carries a public road over a stream				
Setting:				
Significance:	Minor Importar	nce		
Any Direct Impact?:	No			
Any Indirect Impact?:	No			
Level of Impact on Setting:				
Comment on Impact:				

ID number: 17 No.1, PICTON PLACE HOUSE			
<i>HER PRN:</i> 20	0246 <b>NMR NPRN:</b>		
NGR: SN4035	5320042 Grid reference taken at centre of site		
Period: Post Me	edieval <b>Broadclass:</b> Monument (By Form)		
Form: Building	g Condition: Intact		
Site Status: Liste	ed Building		
SAM Trysor Description:	A number: LB number: 9519 grade: II An early-19th century house, one of the first built on the east side of Bailey Street (now Picton Place). It had an extension added to the rear by the 1880s.		
Rarity:	Not rare		
Distance from development:	600m to the southeast		
Group Value:	None		
Evidential Value:	Standing building, in use		
Historical Value:	Described by Cadw for listing purposes		
Aesthetic Value:	None		
Communal Value:	None		
Setting:	An early-19th century house, one of the first built on the east side of Bailey Street (now Picton Place). It had an extension added to the rear by the 1880s and a new house has been built immediately to the rear in modern times.		
Significance:	Nationally Important		
Any Direct Impact?:	No None		
Any Indirect Impact?:	No None		
Level of Impact on Setting:	None		
Comment on Impact:	Houses to the northwest would block views of the development.		

ID number: 18			
	DWELLING		
	307 NMR NPRN: 17891		
<i>NGR:</i> SN4040	320044 Grid reference taken at centre of site		
Period: Post Me			
Form: Building			
	d Building		
SAM Trysor Description:	number: LB number: 9613 grade: 11		
Rarity:	Common		
Distance from development:	640m to the southeast		
Group Value:	In a terraced row		
Evidential Value:	Standing building, in use		
Historical Value:	Described by Cadw for listing purposes		
Aesthetic Value:	None		
Communal Value:	None		
Setting:	An end of terrace early to mid-19th century house. This two-storey house remains in use as a dwelling, in a street of terraced houses.		
Significance:	Nationally Important		
Any Direct Impact?:	No None		
Any Indirect Impact?:	No None		
Level of Impact on Setting:	None		
Comment on Impact:	Houses to the northwest would block views of the development.		

ID num	<b>ber:</b> 1	9 CEMETE CHAPEL	RY CHAPEL	
HER PRN:	20	321	NMR NPRN:	
NGR:	SN4035	520905 Grid refe	erence taken at	centre of site
Period:	Post Me	dieval	Broadclass:	Religious Ritual and Funerary
Form:	Building	J	Condition:	Intact
Site Status	: Liste	d Building		
Trysor Description			<i>LB nun</i> apel built in the ct within the cei	1850s to serve the municipal cemetery.
Rarity:		Not rare		
Distance fr developme		630m to the nor	theast	
Group Valu	ie:	A feature in the	e municipal cem	letery
Evidential	Value:	Standing building		
Historical N	Value:	Described by Cadw for listing purposes		
Aesthetic V	/alue:	Mid-19th century cemetery chapel		
Communal	Value:	Associated with municipal cemetery		
Setting:		The chapel was built in the 1850s, one of a pair, within the municipal cemetery of Carmarthen. It still stands today.		
Significanc	e:	Nationally Impo	ortant	
Any Direct Impact?:		No None		
Any Indire Impact?:	ct	No None		
Level of In on Setting:	•	None		
Comment o Impact:	on	Intervening bui development.	Idings and tree	s would block views of the proposed

ID number: 2		CARMARTHEN CEMETERY CHAPEL GATE		
<b>HER PRN:</b> 20	322	NMR NPRN:		
NGR: SN4029	92091 Grid refe	erence taken at	centre of site	
Period: Post Me	edieval	Broadclass:	Unassigned	
Form: Structu	re	Condition:	Destroyed	
Site Status: Delis	ted			
	1 number:	LB nun	nber:	grade:
Trysor Description:				
-				
Rarity:	Common			
Distance from development:				
Group Value:	Associated with	a cemetery		
Evidential Value:	Documentary s	ources		
Historical Value:	Formerly listed			
Aesthetic Value:	None			
Communal Value:	Entrance to mu	inicipal cemeter	У	
Setting:				
Significance:	Minor Importan	nce		
Any Direct Impact?:	No			
Any Indirect Impact?:	No			
Level of Impact on Setting:				
Comment on Impact:				

ID number: 2	1 TREVAUGHAN HOUSE DWELLING
<i>HER PRN:</i> 203	335 <b>NMR NPRN:</b>
<b>NGR:</b> SN3978	521184 Grid reference taken at centre of site
Period: Post Me	dieval <b>Broadclass:</b> Domestic
Form: Building	
	d Building
SAM Trysor Description:	Inumber:LB number:9610 grade:IIThis early 19th century residence was constructed on the lower, southern slope of Trevaughan Hill, facing southwards towards Carmarthen. It was one of a number of villa-style residences constructed around Carmarthen during the same period. The house was extended in the late 19th century. It is listed for its architectural detail.
Rarity:	Not rare
Distance from development:	620m to the north
Group Value:	None
Evidential Value:	Standing building, still occupied
Historical Value:	Described by Cadw for listing purpose
Aesthetic Value:	A good example of an early 19th century villa-type residence with unusual architecture.
Communal Value:	None
Setting:	This 19th century residence was constructed on the lower, southern slope of Trevaughan Hill at an altitude of about 60 metres above sea level. The house faces southwards across lower ground, where the source of the Tawelan Brook is found. This area was known as Gorsgiddy Moor in the first half of the 19th century, but it had been enclosed and turned into farmland by the middle part of that century. The house also faces towards Carmarthen town. When first built, the view would have been across fields, but 20th century development has seen housing estates appear on the rising ground to the south of the Tawelan Brook, which are now in view of the house.
Significance:	Nationally Important
Any Direct Impact?:	No None
Any Indirect Impact?:	Yes Low Visual impact
Level of Impact on Setting:	None
Comment on Impact:	The proposed building would be visible on the skyline to the south of the house. It would not represent a significant visual impact however, as several modern buildings already stand within the Trinity College complex along a similar sight-line, and considerable housing development has taken place along the ridgeline to the south, roughly along the east-west line created by Glannant Road. The development would add another element into an already highly developed landscape. It would not impact on views of the house or its essential setting in the fieldscape to the north of the Tawelan Brook.

# *ID number:* 22 WHITE MILL WOOLLEN FACTORY; FELINWEN WOOLLEN MILL

		WOC	LLEN MI	LL	
HER PRN:	23	534	NMR I	NPRN:	
NGR:	SN3976	1957 Grid	reference t	aken at	centre of site
Period:	Post Me	dieval	Broad	iclass:	Industrial
Form:		entary Evider	ce <b>Condi</b>	ition:	Converted
Site Status	5:				
SAM number:LB number:grade:Trysor Description:A water mill is recorded at White Mill in the late 17th century and it m have stood at the same site as the later Woollen Mill. A mill known as Felinwen is shown at this location, near the small village of Johnstown on the 1811 Ordnance Survey Original Surveyors Drawings map. The 1890 1:2500 scale Ordnance Survey map shows the mill as the White Mill Woollen Factory. Later Ordnance Survey maps show the Woollen Factory may have worked until the 1950s but the building was used a a garage by 1969. It is now modernised and divided for use as multip dwellings, but externally still has the appearance of a 19th century m building.				ite Mill in the late 17th century and it may s the later Woollen Mill. A mill known as ion, near the small village of Johnstown, Original Surveyors Drawings map. The Survey map shows the mill as the White Inance Survey maps show the Woollen I the 1950s but the building was used as odernised and divided for use as multiple	
Rarity:		Not rare			
Distance fi developme	ent:	850m to the	south		
Group Valu	le:	None			
Evidential	Value:	Historic ma	pping and o	converte	d building
Historical Value: None					
Aesthetic	<i>Aesthetic Value:</i> Has the appearance of a typical three-storey woollen building			al three-storey woollen building	
Communal	Value:	None			
Setting:		have stood Felinwen is on the 181 1890 1:250 Mill Wooller Factory ma a garage b dwellings, i building. The during the Mill Road a housing de within a su	at the sam shown at the Ordnance of Scale Orco Factory. L y have worl of 1969. It is but external the mill origin 19th centur and during the velopments burban environment	e site as his locat Survey dnance S ater Orc ked unti s now m Ily still h nally stor y some he 20th and a r	ite Mill in the late 17th century and it may is the later Woollen Mill. A mill known as ion, near the small village of Johnstown, Original Surveyors Drawings map. The Survey map shows the mill as the White anance Survey maps show the Woollen I the 1950s but the building was used as odernised and divided for use as multiple as the appearance of a 19th century mill bod alone near the Tawelan Brook, but development occurred along the White century saw the surrounding area fill up new school, leaving the former factory t.
Significand	ce:	Locally Imp	ortant		
Any Direct Impact?:		No None			
Any Indire Impact?:	ect	No None			
Level of In on Setting	-	None			
Comment o Impact:	on	Intervening developme	-	and tree	s would block views of the proposed

ID number: 23 JOB'S WELL COTTAGES TERRACE						
HER PRN:	23	538	NMR NPRN:			
NGR:	SN3990	01984 Grid refe	erence taken at	centre of site		
Period:	Post Me	edieval	Broadclass:	Domestic		
Form:	Docume	entary Evidence	ntary Evidence <i>Condition:</i> Intact			
Site Status	:					
SAM		1 number:	LB nur	nber:	grade:	
Trysor Descriptior	ר:					
Rarity:		Common				
Distance from development:		570m to the south				
Group Valu	ie:	None				
Evidential Value: Standing building, in use						
Historical Value:		None				
Aesthetic Value:		None				
Communal	Value:	None				
Setting: This row of three terraced houses was built during the secon the 19th century and is shown on the 1890 1:2500 scale Ord Survey map, at the northeastern side of Jobs Well Road. It o stood in an undeveloped area, with fields surrounding it, but 20th century, the surrounding land has been developed for h the terrace now stands in a suburban landscape.		1:2500 scale Ordnance os Well Road. It originally irrounding it, but during the n developed for housing and				
Significanc	e:	Locally Importa	ant			
Any Direct Impact?:		No None				
Any Indire	ct	No				
Impact?:		None				
Level of Im on Setting:		None				
Comment o Impact:	Comment onHouses to the north would block views of the development.Impact:				e development.	

ID number: 24		glan bi House	RYN VILLA				
HER PRN:	23539		NMR NPRN:				
NGR:	SN3992197	0 Grid refe	rence taken at	centre of site			
Period:	Post Mediev	al	Broadclass:	Domestic			
Form:	Building		Condition:	Intact			
Site Status	:						
SAM num Trysor Description:		mber:	LB nun	nber:	grade:		
Rarity:	No	t rare					
Distance fr developme		730m to the south					
Group Valu	<i>ie:</i> No	None					
Evidential	Value: Sta	Standing building, in use					
Historical	Value: No	None					
Aesthetic \	<i>lalue:</i> No	None					
Communal	Value: No	None					
Setting:		Glanbryn is an attractive 19th century house, built at the eastern side of the Llansteffan Road on the outskirts of Carmarthen, probably in the second half of the 19th century. No building is shown on the site on the 1811 Ordnance Survey Original Surveyors Drawings Map. A building may be close to this position on the 1837 parish tithe map, although this building appears to be smaller and slightly further north than the present house at Glanbryn. The house seems to have been subdivided into two separate dwellings. A parking area lies to its southern side in which is a 20th century, two-storey garage which may also have dwelling in its upper floor.					
Significance: Locally Important			nt				
Any Direct Impact?:		No None					
Any Indire Impact?:		No None					
Level of In on Setting:		ne					
Comment o Impact:		Intervening buildings and trees would block views of the proposed development.					

					III ASSESSMEN	
ID num	<b>ber:</b> 25	SALEM	<u>.</u>			
HER PRN:	23548	SUNDAY SCHC				
NGR:	23340 SN39711952			-		
Nok. Period:	Post Medieva					
Form:	Building	Conditie		erted		
Site Status	6					
	SAM num	nber: L	B number:	grade:		
Trysor Descriptioi	n:			-		
Rarity:	Not	rare				
Distance fr developme		900m to the south				
Group Valu	<i>le:</i> Non	None				
Evidential	Value: Star	nding building, conve	rted into a d	welling		
Historical	Value: Nor	ie				
Aesthetic \	/alue: The	building still has the	appearance	of a gable entry cha	ipel	
Communal	Value: Form	mer Sunday School				
Setting:	at t thro the mod	s Sunday School was he side of the road w bugh Johnstown towa building is now surro dern A40 has also cu ner Sunday School. T	hich runs so rds Llangain unded by m the old Llar	uthwest out of Carm . Originally in a semi odern housing develongain road just to the	arthen, i-rural setting, opment. The e south of the	
Significand	e: Loca	ally Important				
Any Direct Impact?:	No Nor	ie				
Any Indire	ct No					
Impact?:	Nor	le				
Level of In on Setting:	•	ne				
Comment o Impact:		ervening buildings an elopment.	d trees would	d block views of the	proposed	

ID number	26 TRINITY COLLEGE CHAPEL					
HER PRN:	25699 <b>NMR NPRN:</b>					
NGR: SN3	39772028 Grid reference taken at centre of site					
Period: Pos	t Medieval <b>Broadclass:</b> Religious Ritual and Funerary					
Form: Buil	ding Condition: Intact					
Site Status:	isted Building					
	SAM number: LB number: 9441 grade: II					
Trysor Description:						
Rarity:	Not rare					
Distance from development:	140m to the south					
Group Value:	Part of the old building at Trinity College					
Evidential Valu	Standing building, in use					
Historical Value	Described by Cadw for listing purposes					
Aesthetic Value	None					
Communal Valu	Place of worship					
Setting:	Built on the campus of Trinity College in 1931-32as an expansion of the original college chapel, which was retained as an ante-chapel and serves to connect the present chapel to the main college building. The chapel remains in use.					
Significance:	Nationally Important					
Any Direct Impact?:	No None					
Any Indirect Impact?:	No Very Low					
Level of Impac on Setting:	t None					
Comment on Impact:	The development may just be visible from outside the eastern lateral wall of the chapel but would not affect key views of the chapel or its setting within the college.					

ID number: 2		AN BROOK DEFENCE			
HER PRN: 30	029	NMR NPRN:			
NGR: SN4019	219627 Grid refe	erence taken at	centre of site		
Period: Post Me	dieval	Broadclass:	Monument (By Form)		
Form: Docume	entary Evidence	Damaged			
Site Status:					
SAN	l number:	LB nun	nber: grade:		
Trysor Description:	Largely lost wh	ien the A40 was	s built.		
Rarity:	Common				
Distance from development: Group Value:	None				
Evidential Value:	Historic mapping and partial remains				
Historical Value:	None				
Aesthetic Value:	None				
Communal Value:	None				
Setting:					
Significance:	Minor Importar	nce			
Any Direct Impact?:	No				
Any Indirect Impact?:	No				
Level of Impact on Setting:					
Comment on Impact:					

ID num	her· 2	8 JOB'S W	/F11	,			
		DWELLI					
HER PRN:	399	912	NMR NPRN:				
NGR:	SN3966	720056 Grid refe	rence taken at	centre	of site		
Period:	Post Me	dieval	Broadclass:	Dome	estic		
Form:	Building		Condition:	Intact	:		
Site Status.	: Listed	d Building					
Trucor	SAM	number:	LB nun	nber:	82163 <i>grade:</i> II		
Trysor Description	n:						
Rarity:		Not rare					
Distance fro developme		380m to the sou	ith-southwest				
Group Valu	ie:	None					
Evidential \	Value:	Standing buildi	ng, used as an	office			
Historical Value:		Described by Cadw for listing purposes					
Aesthetic Value:		None					
Communal	Value:	None					
Setting:		William Nott, w was built on the original house w	ho died before e site of an earl was demolished he house has b	the wor ier resid or incc	840s, when it was built for Sir rk had been completed. The house dence, but it is not clear if the prporated into the new building. In ed as an office for the nearby St.		
Significance	e:	Nationally Impo	ortant				
Any Direct Impact?:		No None					
Any Indired Impact?:	ct	No None					
Level of Im on Setting:		None					
Comment o Impact:	on	The college bui proposed devel	-	ure tree	es block views towards the		

ID num	<b>ber:</b> 2	9 STARLI MANSI	ng park ho Dn	DUSE			
HER PRN:	44	752	NMR NPRN:				
NGR:	SN3957	819685 Grid refe	erence taken at	centre of site			
Period:	Post Me	dieval	Broadclass:	Domestic			
Form:	Docume	entary Evidence	Condition:	Converted			
Site Status	:						
	SAM	I number:	LB nun	nber:	grade:		
Trysor Descriptior	ז:						
Rarity:		Not rare					
Distance fr developme		770m to the sou	uth-southwest				
Group Valu	ie:	None					
<i>Evidential Value:</i> Historic mapping and the surviving house, now heavily modern			now heavily modernised				
Historical Value:		None					
Aesthetic Value:		None					
Communal	Value:	None					
Setting: Starling Park House was a minor gentry house built by the early century on the outskirts of Carmarthen town. It was set in its gardens, complete with outbuildings and skirted by Starling P. In the early 21st century the surrounding land, including the gardens of the mansion, was developed to create a modern hestate. The outbuildings and all other associated features were the house was retained and modernised as a centre-piece to estate.			n. It was set in its own irted by Starling Park Wood. nd, including the former create a modern housing iated features were lost, but				
Significanc	e:	Locally Importa	ant				
Any Direct Impact?:		No None					
Any Indire Impact?:	ct	No None					
Level of In on Setting:	-	None					
Comment o Impact:	on	buildings of Tri	nity College sta	nd on higher g	om this location as the ground along the sight-line. n to block the sight-line.		

## *ID number:* 30 THE LODGE AT ST DAVID'S HOSPITAL

		LODGE				
HER PRN:	609	950	NMR NPRN:			
NGR:	SN3953	720374 Grid refe	erence taken at	centre of site		
Period:	Post Me	dieval	Broadclass:	Domestic		
Form:	Building		Condition:	Intact		
Site Status	: Listed	d Building				
Trysor Description		Asylum in 1865	built at the ent	<b>nber:</b> 15585 <b>grade:</b> II rance to the new Join Counties Lunatic intact at the eastern entrance into the		
Rarity:		Not rare				
Distance fr developme		240m to the we	st			
Group Valu		Part of the St D	David's Hospital	complex		
Evidential	Value:	Standing buildi	ng, in use			
Historical \	Value:	Described by Cadw for listing purposes				
Aesthetic V	/alue:	None				
Communal	Value:	None				
Setting:		Asylum in 1865	5. It still stands	rance to the new Join Counties Lunatic intact at the eastern entrance into the . It faces Trinity College to the east.		
Significanc	e:	Nationally Impo	ortant			
Any Direct Impact?:		No None				
Any Indire Impact?:	ct	No None				
Level of In on Setting:		None				
Comment o Impact:	on	The buildings of Trinity College, to the east, would block views of the development.				

		Sincin				
ID number: 3	31 GWYNFRYN SERVICE RANGE HOUSE					
HER PRN: 6	1620 <i>NMR NPRN:</i>					
<i>NGR:</i> SN401	7519957 Grid reference taken at centre of site					
Period: Post M	edieval <b>Broadclass:</b> Domestic					
<i>Form:</i> Buildin	g <b>Condition:</b> Converted					
Site Status: Liste	ed Building					
SAN Trysor Description:	M number: LB number: 82105 grade: II This house was originally the service range to Gwynfryn, a town h- built c.1900 and designed by local architect George Morgan on Per Park, to the northern side of Picton Terrace. The service range sto the rear of the house and has been converted into a separate dwe in modern times.	nllwyn od to				
Rarity:	Not rare					
Distance from development:	550m to the southeast					
Group Value:	Formerly the service range to Gwynfryn	ormerly the service range to Gwynfryn				
Evidential Value:	Standing building, reused as a dwelling					
Historical Value:	Described by Cadw for listing purposes					
Aesthetic Value:	None					
Communal Value:	None					
Setting:	This house was originally the service range to Gwynfryn, a town house, built c.1900 and designed by local architect George Morgan on Penllwy Park, to the northern side of Picton Terrace. The service range stood to the rear of the house and has been converted into a separate dwelling in modern times.					
Significance:	Nationally Important					
Any Direct	No					
Impact?:	None					
Any Indiract	Νο					
Any Indirect Impact?:	None					
Level of Impact on Setting:	None					
Comment on Impact:	Houses to the northwest would block views of the development.					

ID num	<b>ber:</b> 33	2 BROOK HOUSE	HOUSE					
HER PRN:	61	659	NMR NPRN:	405521				
NGR:	SN4052	720383 Grid refe	erence taken at	centre of site				
Period:	Post Me	dieval	Broadclass:	Domestic				
Form:	Building	l	Condition:	Intact				
Site Status	: Listed	d Building						
Trysor Descriptior		Modern style, c northwards. It map, standing constructed. It	built within a la during a period appears on the in an area wher	<b>aber:</b> 82146 <b>grade:</b> II arge garden plot during the 1930s in the when Carmarthen was expanding 1936 1:2500 scale Ordnance Survey the housing estates had also recently been the in the intervening years and is listed				
Rarity:		Not rare						
Distance fr developme Group Valu	nt:	655m to the eas	st-southeast					
Evidential	Value:	Standing building, in use						
Historical V	/alue:	Described by Cadw for listing purposes						
Aesthetic V		An excellent example of 1930s Modern style architecture						
Communal	Value:	None						
Setting:	This house was built to the northern side of College Street, within a large garden plot, during the 1930s in the Modern style, during a per when Carmarthen was expanding northwards. It appears on the 1940 1:2500 scale Ordnance Survey map, standing in an area where how estates had also recently been constructed. It has changed little in intervening years and is listed as a good example of its type.			930s in the Modern style, during a period ing northwards. It appears on the 1936 map, standing in an area where housing constructed. It has changed little in the				
Significanc	e:	Nationally Imp	ortant					
Any Direct Impact?:		No None						
Any Indired Impact?:	ct	No None						
Level of Im on Setting:		None						
Comment o Impact:	n	Houses to the west would block views of the development.						

Land North of College Road, Carmarthen Historic Environment Assessment

ID number: 3	<ul> <li>GATEPIERS, GATES AND RAILINGS TO S OF ST DAVID'S HOSPITAL GATES HOSPITAL</li> </ul>
<i>HER PRN:</i> 61	669 NMR NPRN:
NGR: SN3950	020126 Grid reference taken at centre of site
Period: Post Me	dieval Broadclass: Monument (By Form)
Form: Building	g Condition: Intact
Site Status: Listed	d Building
SAM Trysor Description:	Inumber: LB number: 82157 grade: II
Rarity:	Not rare
Distance from development:	400m to the southwest
Group Value:	Part of the S t David's Hospital complex
Evidential Value:	Standing structure
Historical Value:	Described by Cadw for listing purposes
Aesthetic Value:	19th century gates by a local foundry.
Communal Value:	None
Setting:	This gateway is the original entrance to the hospital grounds from the south and has been retained.
Significance:	Nationally Important
Any Direct Impact?:	No None
Any Indirect Impact?:	No None
Level of Impact on Setting:	None
Comment on Impact:	This building would not be intervisible with the proposed development. The buildings of Trinity College would block views.

ID num	<b>ber:</b> 34	GWYNFI HOUSE	RYN				
HER PRN:	616	72	NMR NPRN:				
NGR:	SN40183	319944 Grid refe	erence taken at	centre of site			
Period:	Post Mec	lieval	Broadclass:	Domestic			
Form:	Building		Condition:	Intact			
Site Status:	: Listed	Building					
Trysor Description		local architect (	semi-detached George Morgan	<b>nber:</b> 82105 <b>grade:</b> II town house built c.1900 and designed by on Penllwyn Park, to the northern side of as a private dwelling.			
Rarity:		Not rare					
Distance fro developme		560m to the southeast					
Group Valu	e:	Built as part of Penllwyn Park by the Carmarthen Land Company					
Evidential Value:		Standing building, in use					
Historical Value:		Described by Cadw for listing purposes					
Aesthetic Value:		An ornate town house built in the Northern Renaissance style					
Communal	Value:	None					
Setting:		This house is a semi-detached town house built c.1900 and designed by local architect George Morgan on Penllwyn Park, to the northern side of Picton Terrace. It is still used as a private dwelling.					
Significance	e:	Nationally Impo	ortant				
Any Direct Impact?:		No None					
Any Indired Impact?:	Any Indirect No Impact?: None						
Level of Im on Setting:	pact	None					
Comment o Impact:	n	Houses to the r	northwest would	d block views of the development.			

ID numbe	er: 35 NO 8 AND FRONT RAILINGS					
	HOUSE					
HER PRN:	61696 <i>NMR NPRN:</i>					
	V4025819978 Grid reference taken at centre of si	te				
	Broadclass: Domestic					
	uilding Condition: Intact					
Site Status:	Listed Building					
Trysor Description:	SAM number: LB number: 821 This house is a semi-detached town house by local architect George Morgan on PenII of Picton Terrace. In the Second World W headquarters by the army, covering the D as a private dwelling since the war.	e built in 1894 and designed wyn Park, to the northern side ar it was used as a military				
Rarity:	Not rare					
Distance fron development						
Group Value:	Built as part of Penllwyn Park by the Carn	narthen Land Company				
Evidential Value: Standing building, in use						
Historical Val						
Aesthetic Val		en Anne style				
Communal Va	ilue: None					
Setting:	by local architect George Morgan on Penll of Picton Terrace. In the Second World W headquarters by the army, covering the E	This house is a semi-detached town house built in 1894 and designed by local architect George Morgan on Penllwyn Park, to the northern side of Picton Terrace. In the Second World War it was used as a military headquarters by the army, covering the Dyfed region. It has been used as a private dwelling since the war. It stands immediately north of the Picton Monument.				
Significance:	Nationally Important					
Any Direct	No					
Impact?:	None					
Any Indirect Impact?:	No None					
Level of Impa on Setting:	nct None					
Comment on Impact:	Houses to the northwest would block view	vs of the development.				

<b>ID number:</b> 36		5 NO 9 AN HOUSE	ND FRONT F	AILINGS
HER PRN:	616	598	NMR NPRN:	
NGR:	SN4025	119975 Grid refe	erence taken at	centre of site
Period:	Post Mee	dieval	Broadclass:	Domestic
Form:	Building		Condition:	Intact
Site Status	: Listed	l Building		
Trysor Descriptior		by local archite	semi-detached ct George Morg	<b>hber:</b> 82191 <b>grade:</b> II town house built in 1894 and designed an on Penllwyn Park, to the northern side d as a private dwelling.
Rarity:		Not rare		
Distance fr developme		580m to the sou	utheast	
Group Valu	Ie:	Built as part of	Penllwyn Park I	by the Carmarthen Land Company
Evidential	Value:	Standing building, in use		
Historical \	Value:	<i>Ie:</i> Described by Cadw for listing purposes		
Aesthetic V	/alue:	An ornate late Victorian house in the Queen Anne style		
Communal	Value:	None		
Setting:		This house is a semi-detached town house built in 1894 and designed by local architect George Morgan on Penllwyn Park, to the northern side of Picton Terrace. It is still used as a private dwelling. It stands immediately north of the Picton Monument.		
Significanc	e:	Nationally Impo	ortant	
Any Direct Impact?:		No None		
Any Indire Impact?:	ct	No None		
Level of In on Setting:		None		
Comment o Impact:	on	Houses to the northwest would block views of the development.		

ID num	<b>ber:</b> 3	7 PENRHY UNKNO'	'N AND RAII WN	INGS	
HER PRN:	61	700	NMR NPRN:		
NGR:	SN4021	719959 Grid refe	erence taken at	centre of site	
Period:	Post Me	dieval	Broadclass:	Domestic	
Form:	Building	I	Condition:	Intact	
Site Status	: Liste	d Building			
Trysor Descriptior		by local archite of Picton Terrad	semi-detached ct George Morg	<b>hber:</b> 82193 <b>grade:</b> II town house built in 1896 and designed an on Penllwyn Park, to the northern side d as a private dwelling. It stands n Monument.	
Rarity:		Not rare			
Distance fr developme		570m to the sou	utheast		
Group Valu	ie:	Built as part of Penllwyn Park by the Carmarthen Land Company			
Evidential	Value:	Standing buildi	ng, in use		
Historical \	Value:	Described by C	adw for listing p	burposes	
Aesthetic V	/alue:	A late Victorian	house in the Q	ueen Anne style	
Communal	Value:	None			
Setting:		This house is a semi-detached town house built in 1896 and designed by local architect George Morgan on Penllwyn Park, to the northern side of Picton Terrace. It is still used as a private dwelling. It stands immediately north of the Picton Monument.			
Significanc	e:	Nationally Impo	ortant		
Any Direct Impact?:		No None			
Any Indire Impact?:	ct	No None			
Level of In on Setting:		None			
Comment o Impact:	<i>Comment on</i> Houses to the northwest would block views of the development. <i>Impact:</i>				

ID num	<b>ber:</b> 38	RADNOR HOUSE	HOUSE AN	ID FRONT RAILINGS		
HER PRN:	61704		NMR NPRN:			
NGR:	SN4022419	961 Grid refere	ence taken at	centre of site		
Period:	Post Mediev	al	Broadclass:	Domestic		
Form:	Building	•	Condition:	Intact		
Site Status	: Listed Bu	ilding				
Trysor Descriptior	<b>n:</b> 18 to	is house is the 96 and design	e eastern side ed by local arc side of Picton T	<b>aber:</b> 82197 <b>grade:</b> II of a semi-detached town house built in chitect George Morgan on Penllwyn Park, Ferrace. for C.W.Jones J.P. It is still used		
Rarity:	No	t rare				
Distance fr developme		m to the sout	heast			
Group Valu	<i>ie:</i> Bu	ilt as part of P	enllwyn Park k	by the Carmarthen Land Company		
Evidential Value: Standing building, in use						
Historical Value:		Described by Cadw for listing purposes				
Aesthetic Value:		A late Victorian house in the Queen Anne style				
Communal						
Setting:	by of	This house is a semi-detached town house built in 1896 and designed by local architect George Morganon Penllwyn Park, to the northern side of Picton Terrace. It is still used as a private dwelling. It stands immediately north of the Picton Monument.				
Significanc	e: Na	tionally Impor	tant			
Any Direct Impact?:	No No	ne				
Any Indire Impact?:		ne				
Level of Im on Setting:		None				
Comment o Impact:	<b>n</b> Ho	Houses to the northwest would block views of the development.				

ID number: 3	9 THE GR HOUSE	ANGE			
<i>HER PRN:</i> 61	708	NMR NPRN:			
NGR: SN4055	520557 Grid refe	erence taken at	centre of site		
Period: Post Me	edieval	Broadclass:	Domestic		
Form: Building	9	Condition:	Intact		
Site Status: Liste	d Building				
SAM Trysor Description:	Carmarthen tow home to Henry 1941. It was th	built in 1890 a wn, just to the Brunel White, a nen owned by th	<b>nber:</b> 82201 <b>grade:</b> II s a gentry residence on the outskirts of east of the road to Trevaughan. It was a mayor of Carmarthen until his death in he Diocesan Girls' School and later Trinity esidential home for the elderly.		
Rarity:	Not rare				
Distance from development:	670m to the eas	st			
Group Value:	None				
Evidential Value:	Standing buildi	ng, in use			
Historical Value:	Described by Cadw for listing purposes				
Aesthetic Value:	A good exampl	e of a late 19th	century gentry house		
Communal Value:	None				
Setting:	Carmarthen tow its own extensi	wn, just to the o ve ground, whic	s a gentry residence on the outskirts of east of the road to Trevaughan. It stood in ch were largely sold off for housing century. It is still in use.		
Significance:	Nationally Impo	ortant			
Any Direct Impact?:	No None				
Any Indirect	No				
Impact?:	None				
Level of Impact on Setting:	None				
Comment on Impact:	Houses and tre	es to the west	would block views of the development.		

ID num	<b>ber:</b> 40	CHAPEL CHURCH		ID'S HOSPITAL
HER PRN:	61830	)	NMR NPRN:	17191
NGR:	SN393932	0237 Grid refe	rence taken at	centre of site
Period:	Post Medie	eval	Broadclass:	Religious Ritual and Funerary
Form:	Building		Condition:	Intact
Site Status	: Listed B	uilding		
Trysor Descriptior	<b>n:</b> Jo cl	his church was pint Counties L	unatic Asylum, hospital closed	<b>ber:</b> 9457 <b>grade:</b> II 1883 and 1889 within the grounds of Carmarthen and served as the hospital in 2003. It is thought that building is still
Rarity:	Ν	lot rare		
Distance fr developme		20m to the wes	st-southwest	
Group Valu		art of the form	ner St. David's I	Hospital complex
Evidential	Value: S	tanding buildir	ng	
Historical \	<i>Value:</i> D	escribed by Ca	adw for listing p	purposes
Aesthetic V	<i>lalue:</i> A	striking late \	/ictorian church	with a polychrome interior.
Communal	Value: P	lace of worshi	p	
Setting:	е		church grounds	the large St. David's Hospital and was , built by patients of the hospital. It still
Significanc	: <i>e:</i> N	lationally Impo	ortant	
Any Direct Impact?:		lone		
Any Indire Impact?:		lo Ione		
Level of In on Setting:		lone		
Comment o Impact:	on B	uildings and tr	rees to the west	would block views of the development.

Land North of College Road, Carmarthen Historic Environment Assessment

ID number: 4	1 NO 27 INCLUDING RAILINGS AND GATES AND REAR HOUSE; GARDEN WALLS; RAILINGS; GATE
	GARDEN WALL
<i>HER PRN:</i> 61	881 NMR NPRN: 17695
<i>NGR:</i> SN4035	719999 Grid reference taken at centre of site
Period: Post Me	
Form: Building	
	d Building
SAM Trysor Description:	I number:LB number:9538 grade:IIA two-storey terraced house, in a line of three, which was built along the northern side of Picton Terrace in the late 1820s or early 1830s.
Rarity:	Not rare
Distance from development:	630m to the southeast
Group Value:	One in a row of terraced houses. Similar in appearance to No.26, to the east.
Evidential Value:	Standing building, in use
Historical Value:	Described by Cadw for listing purposes
Aesthetic Value:	Fine example of a two-storeyed terraced townhouses in the Georgian style
Communal Value:	None
Setting:	A two-storey terraced house, in a line of three, which was built along the northern side of Picton Terrace in the late 1820s or early 1830s. The house stands intact today and remains in occupation.
Significance:	Nationally Important
Any Direct Impact?:	No None
Any Indirect Impact?:	No None
Level of Impact on Setting:	None
Comment on Impact:	This building would not be intervisible with the proposed development. Houses on rising ground to the northwest would block views.

ID num	<b>ber:</b> 42	NO 28 INCLUDING	RAILINGS
		HOUSE; GARDEN	
HER PRN:	61882	NMR NPRN:	17696
NGR:	SN4034719	995 Grid reference taken at	centre of site
Period:	Post Mediev	al Broadclass:	Domestic
<i>Form:</i> Building		Condition:	Intact
Site Status:	: Listed Bu	ilding	
	SAM nui	mber: LB nun	mber: 9539 grade: 11
Trysor			, in a line of three, which was built along
Description	n: th€	e northern side of Picton Ter	rrace in the late 1820s or early 1830s.
Rarity:	No	t rare	
Distance fro	<b>om</b> 630	m to the southeast	
developme			
Group Valu		e in a row of terraced house	es.
Evidential V	/alue: Sta	anding building, in use	
Historical V	<i>alue:</i> De	scribed by Cadw for listing	purposes
Aesthetic V			yed terraced townhouses in the Georgian
Communal	sty Value: No		
communar	varue. No		
Setting:			, in a line of three, which was built along
			race in the late 1820s or early 1830s. The
Significance		use stands intact today and tionally Important	
Significance	<b>.</b> Na		
Any Direct	No		
Impact?:	No	ne	
Any Indired	ct No		
Impact?:	No	ne	
Level of Im	pact No	ne	
on Setting:			
Comment o	n Th	is building would not be inte	ervisible with the proposed development.
Impact:			e northwest would block views.
-			

Land North of College Road, Carmarthen Historic Environment Assessment

ID number: 4	3 NO 29 PICTON TERRACE, INCLUDING GARDEN
	WALL,
	HOUSE; GARDEN WALL; RAILINGS; GATES RAILINGS AND GATES
<i>HER PRN:</i> 613	883 <b>NMR NPRN:</b> 17697
<i>NGR:</i> SN4033	919992 Grid reference taken at centre of site
Period: Post Me	
Form: Building	
	d Building
SAM Trysor Description:	I number:LB number:9540 grade:IIA three-storey terraced house, in a line of three, which was built along the northern side of Picton Terrace in the in the mid- to late-1830s.
Rarity:	Not rare
Distance from development:	630m to the southeast
Group Value:	One in a row of terraced houses.
Evidential Value:	Standing building, in use
Historical Value:	Described by Cadw for listing purposes
Aesthetic Value:	Fine example of a three-storeyed terraced townhouses in the Georgian style
Communal Value:	None
Setting:	A three-storey terraced house, in a line of three, which was built along the northern side of Picton Terrace in the mid- to late-1830s. The house stands intact today and remains in occupation.
Significance:	Nationally Important
Any Direct Impact?:	No None
Any Indirect Impact?:	No None
Level of Impact on Setting:	None
Comment on Impact:	This building would not be intervisible with the proposed development. Houses on rising ground to the northwest would block views.

ID number: 4				
	FARMHOUSE			
HER PRN:	NMR NPRN:			
	1820586 Grid reference taken at centre of site			
Period: Post Me Form: Building				
Form: Building	g <b>Conation:</b> Intact			
SAN Trysor Description:	Inumber:LB number:grade:This small farm was established in the mid-19th century in farmland to the northwest of Carmarthen. It is situated on a north-facing slope which faces the Tawelan Brook. The house itself faces a minor road to its southwestern side. The house is still occupied.			
Rarity:	Common			
Distance from development:	20m to the north			
Group Value:	None			
Evidential Value:	Standing building, in use			
Historical Value:	None			
Aesthetic Value:	None			
Communal Value:	None			
Setting:	This small farm was established in the mid-19th century in farmland to the northwest of Carmarthen. It is situated on a north-facing slope which faces the Tawelan Brook. The house itself faces a minor road to its southwestern side. The house is still occupied.			
Significance:	Locally Important			
Any Direct Impact?:	No None			
Any Indirect Impact?:	Yes Very Low Visual impact. Traffic accessing the site.			
Level of Impact on Setting:	Very Low			
Comment on Impact:	The new development will be visible from the southern gable of the house, but the main view from the house is southwest or northeast, not towards the development. The visual impact will be Very Low. The main access to the new development will be via a road which enters the field 35 metres to the south of Tynewydd. Traffic on this road would indirectly impact on the tranquillity of the historic asset.			

		Land North of College Road, Carmarthen Historic Environment Assessment				
ID num	nber: 4	5 YSGUBOR STOR; YSGUBOR STONE				
HER PRN:		COTTAGE NMR NPRN:				
NGR:	SN3992	2720415 Grid reference taken at centre of site				
Period:	Post Me					
Form:	Building					
Site Status	s:					
Trysor Descriptio		Inumber:LB number:grade:Ysgubor Stor is shown on the 1831 First Series Ordnance Survey map.It is not clear whether it appears on the 1811 Original SurveyorsDrawings as the map is indistinct, but the garden boundary does seemto be present at that time. The parish tithe map records Ysgubor Stor asa small holding of some 34 acres. The original house appears to still bepresent, but a new house had been added to the northwest by the late19th century.				
Rarity:		Common				
Distance from development:		50m to the east				
Group Val	ue:	None				
Evidential Value:		Historic mapping and a standing building.				
Historical Value:		None				
Aesthetic	Value:	None				
Communal Value:		None				
Setting:		Ysgubor Stor is shown on the 1831 First Series Ordnance Survey map. It is not clear whether it appears on the 1811 Original Surveyors Drawings as the map is indistinct, but the garden boundary does seem to be present at that time. The parish tithe map records Ysgubor Stor as a small holding of some 34 acres. The original house appears to still be present, but a new house had been added to the northwest by the late 19th century. This is now a secluded residence on the northern side of College Road, with high hedges shielding the buildings and garden from view. It is no longer a small farm.				
Significant	ce:	Locally Important				
Any Direct Impact?:	t	No None				
Any Indire Impact?:	ect	No Very Low				
Level of Ir on Setting	-	Very Low				
Comment Impact:	on	Although the development is in close proximity, the hedgerow between the two sites and a group of mature deciduous trees will largely block views from the house towards the development. The only impact will be the loss of open space immediately adjacent to the property, but as there is little intervisibility and development has already occurred further west in the same field, the level of impact is minimal.				

ID number: 4	16 PICTON TERRACE TERRACE
HER PRN:	NMR NPRN:
<b>NGR:</b> SN403	9220012 Grid reference taken at centre of site
Period: Post M	edieval Broadclass: Domestic
<i>Form:</i> Buildin	g Condition: Intact
Site Status: Liste	ed Building
SAN Trysor Description:	M number:LB number:0grade:IIThis terraced row dates to the late 1820s. It includes listed buildings9533-9537 & 82150 (PRNs 61876 to 61880)
Rarity:	Not rare
Distance from development:	660m to the southeast
Group Value:	A row of terraced houses with other terraces along the same road
Evidential Value:	Standing buildings, in use
Historical Value:	Described by Cadw for listing purposes
Aesthetic Value:	Fine examples of two-storeyed terraced townhouses in the Georgian style
Communal Value:	None
Setting:	A row of nine terraced houses built along the northern side of Picton Terrace in the late 1820s or early 1830s. The row stands intact today and the houses remain in occupation.
Significance:	Nationally Important
Any Direct Impact?:	No None
Any Indirect Impact?:	No None
Level of Impact on Setting:	None
Comment on Impact:	These buildings would not be intervisible with the proposed development. Houses on rising ground to the northwest would block views.