

Report by: Trysor

For: Seren Energy

June 2014



By

Jenny Hall, MIfA & Paul Sambrook, MIfA Trysor

Trysor Project No. 2014/386

For: Seren Energy

June 2014

38, New Road Gwaun-cae-Gurwen Ammanford Carmarthenshire SA18 1UN <u>www.trysor.net</u> enquiries@trysor.net





Cover photograph: From the approximate location of the proposed turbine, looking south.

RHIF YR ADRODDIAD - REPORT NUMBER: Trysor 2014/386

17th June 2014 **DYDDIAD** 17^{eg} Mehefin 2014 DATE

Paratowyd yr adroddiad hwn gan bartneriad Trysor. Mae wedi ei gael yn gywir ac vn derbvn ein sêl bendith.

This report was prepared by the Trysor partners. It has been checked and received our approval.

JENNY HALL MIFA

Jenny Hall

PAUL SAMBROOK MIFA Paul Sambrook

Croesawn unrhyw sylwadau ar gynnwys neu strwythur yr adroddiad hwn.

We welcome any comments on the content or structure of this report.

38, New Road, Gwaun-cae-Gurwen Ammanford Carmarthenshire SA18 1UN 01269 826397

Treclyn Eglwyswrw Crymych Pembrokeshire SA41 3SU 01239 891470

www.trysor.net

enquiries@trysor.net

Trysor is a Registered Organisation with the Institute for Archaeologists and both partners are Members of the Institute for Archaeologists, <u>www.archaeologists.net</u>.

Jenny Hall (BSc Joint Hons., Geology and Archaeology, MIfA) had 12 years excavation experience, which included undertaking watching briefs prior to becoming the Sites and Monuments Record Manager for a Welsh Archaeological Trust for 10 years. She has been an independent archaeologist since 2004 undertaking a variety of work that includes upland survey, desk-based appraisals and assessments, and watching briefs.

Paul Sambrook (BA Joint Hons., Archaeology and Welsh, MIfA, PGCE) has extensive experience as a fieldworker in Wales. He was involved with Cadw's pan-Wales Deserted Rural Settlements Project for 7 years. He also undertook Tir Gofal field survey work and watching briefs. He has been an independent archaeologist since 2004 undertaking a variety of work including upland survey, desk-based appraisals/assessments, and watching briefs.

Contents

1. Summary	1
2. Copyright	1
3. Introduction	1
4. The Proposed Development	1
5. Methodology	3
6. Bwlchgwynt: Historical Overview	6
7. Bwlchgwynt: Proposed Turbine Site	9
8. Impact Assessment	9
9. Historic Landscape Aspects Relating to the Bwlchgwynt Proposed Turbine	12
10. Conclusion	15
11. Reporting	15
12. References	16
Appendix A: Bwlchgwynt Impacts	17
Appendix B: Descriptions of Newly Recorded Sites	25
Appendix C: Site Appraisals within the Revised Study Area	30



1. Summary

1.1 This historic environment appraisal has been undertaken by Trysor to examine likely impacts on the historic environment from a proposed wind turbine at Bwlchgwynt, Meidrim, Carmarthenshire.

1.2 The appraisal has looked at all known historic assets within an area measuring 2km in radius, focused on SN2753423090 the location of the proposed turbine, consulting the regional Historic Environment Record and the National Monuments Record, as well as examining historic maps. A field visit was also undertaken to examine the location of the turbine and record previously unknown historic assets.

1.3 The appraisal shows that there is no surface evidence of buried archaeological features at the proposed development site.

1.4 There are no Scheduled Ancient Monuments within the revised appraisal area. Of three Listed Buildings in the appraisal area two would experience a Low, indirect visual impact.

1.5 The appraisal shows that no significant direct, physical impact or significant indirect, visual impact would be caused to the historic environment by the proposed turbine.

1.6 On the basis of this appraisal, no archaeological mitigation is thought necessary for the proposed development.

2. Copyright

2.1 Trysor holds the copyright of this report. Further copies may be made of this report without gaining permission to reproduce but it must be noted that Figures 3 and 5 include other copyrighted material and should not be copied.

3. Introduction

3.1 Gareth Tucker, of Seren Energy, I High Street, Clydach, Swansea, SA6 5LG commissioned Trysor heritage consultants to write an Historic Environment Appraisal for a proposed turbine at Bwlchgwynt, Meidrim, Carmarthenshire, SA33 5QY.

3.2 Dyfed Archaeological Trust Heritage Management section has written a generic brief for such appraisals (DAT HM, Undated). These appraisals are intended to be a rapid appraisal of the readily available historic environment information including a site visit. The purpose of the appraisal is to inform DAT HM as to whether any further assessment or evaluation would be required as part of the planning process. Trysor prepared a specification based on the brief (Trysor, 2014) and Dyfed Archaeological Trust Heritage Management section approved the specification as fit for purpose.

4. The proposed development

4.1 It is proposed that a turbine, with a hub height of 50m, and 74m to the upright blade tip, will be located at approximately SN2753423090 in a single field parcel at Bwlchgwynt, Meidrim, Carmarthenshire SA33 5QY, see Figure 1.



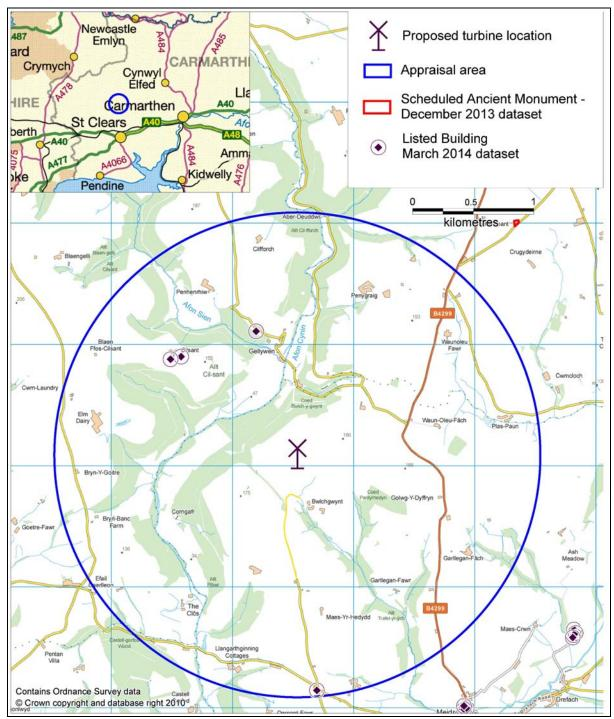


Figure 1: Location of the proposed turbine, showing the 2km radius appraisal area.



5. Methodology

5.1 A study area of 2km radius circle centred on SN2753423090, the proposed turbine site, was chosen for the initial appraisal of sites. This area was revised to exclude areas where there was no intervisibility.

5.2 The HER enquiry for the 2km radius area yielded 64 records. Twenty-one of these lay within the excluded area. A further record was for a site with an inaccurate grid reference and lay outside the study area and two records were duplicates of other records. These were removed from the dataset along with 7 records for farm buildings at Cilsant which were covered under a single record for the farmstead. This left 33 records within the initial project dataset.

5.3 Within the 33 records, there were no Scheduled Ancient Monuments and three Listed Buildings.

5.4 A site visit was made to Bwlchgwynt, Meidrim, and the surrounding area, on June 13th, 2014 to rapidly appraise if there were any visible archaeological features within the area directly affected by the turbine proposal and also the wider landscape context of the proposed development. The field has been under arable cultivation for many years but is currently lying fallow. The ground surface was visible through a thin covering of low weed growth.

5.5 The aerial photographs on Google Earth, dating to 2005, 2006 and 2009, were used to inform the appraisal.

5.6 Historic mapping was consulted. The maps used included 19th and 20th century 1:2500 scale Ordnance Survey mapping and the Mydrim parish tithe map of 1844 and accompanying tithe schedule of 1841.

5.7 All information gathered during the desktop appraisal and fieldwork was entered into a bespoke database in Access 2003 format to create an appraisal dataset. The dataset is the source of the material output in this report, including the GIS mapping which illustrates the location of sites in the area, and the tables and appendices which provide detailed information on the sites within the study area.

5.8 At the end of a rapid appraisal of the data, the information from the site visit and historic map search, the appraisal dataset contained 38 records.

5.8.1 Five new records were created in the project database by Trysor. A record for the farmstead at Cilsant (ID number 38) was created to cover records for several farm buildings although the records for the farmhouse and one outbuilding were kept in the dataset as they were for Listed Buildings. Records were also created for the farmstead at Bwlchgwynt (ID number 37), the field system (ID number 36), a field boundary (ID number 35) and a trackway (ID number 34).



5.9 Each of the records in the final appraisal dataset was assessed for Period, Rarity, Documentation, Group Value¹, as well as Evidential Value, Historical Value, Aesthetic Value, Communal Value². Once these had been considered the significance of each site was determined and scored in accordance with the categories adopted by the Welsh Archaeological Trusts i.e. Nationally Important, Regionally Important, Locally Important, Minor and Features Needing Further Investigation (Unknown), see Figure 3. Full details of this exercise are given in Appendix C.

5.10 As this exercise is an appraisal of the study area, not a full desk-based historic environment assessment, no site descriptions have been included in the appraisal dataset or this printed report, apart from newly recorded features (See Appendix B).

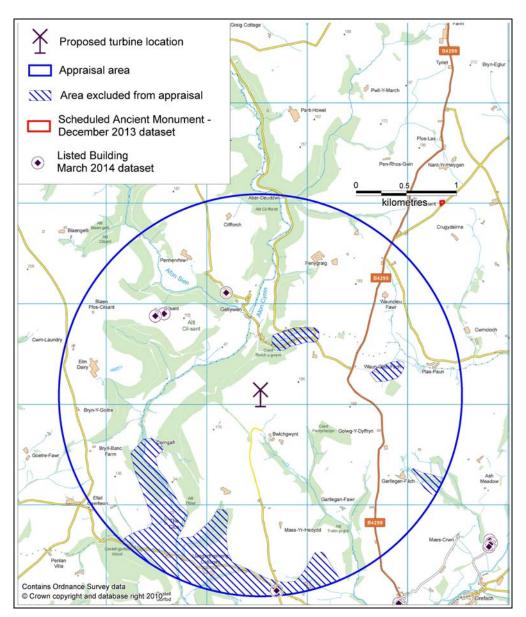


Figure 2: Area excluded from the appraisal area

¹ Period, Rarity, Documentation and Group Value are criteria defined in the Welsh Office Circular 60/96, 1996.

² Evidential Value, Historical Value, Aesthetic Value and Communal Value are criteria defined in Cadw's Conservation Principles publication, 2011.

Bwlchgwynt, Meidrim, Carmarthenshire, Historic Environment Appraisal

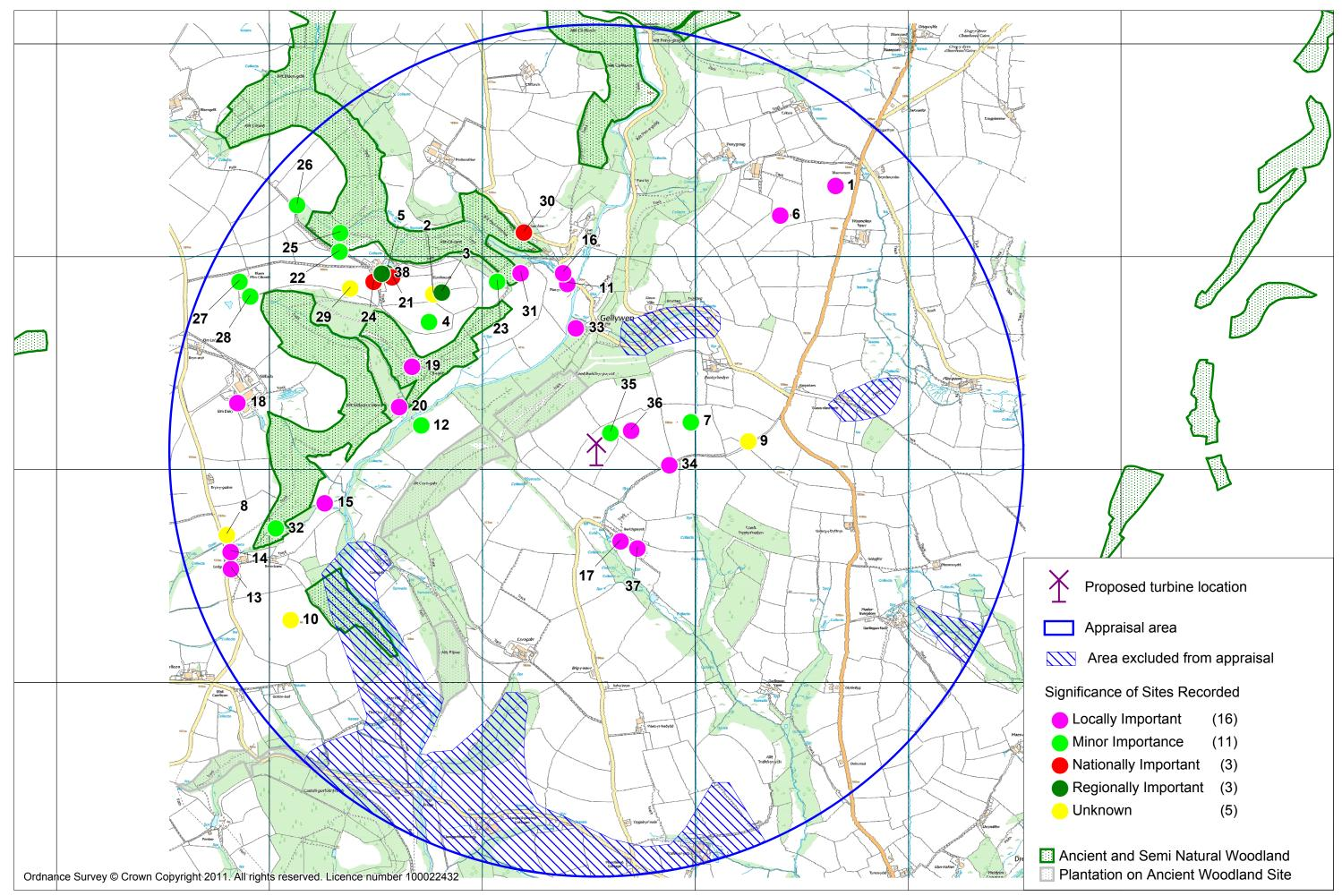


Figure 3: The 2km appraisal area showing significance of sites, labelled with Project ID number



6. Bwlchgwynt: Historical overview

6.1 Historical notes

Bwlchgwynt is said to have been the home of the descendents of the medieval prince Cadifor Fawr. The Williams family lived at Bwlchgwynt from the late 16th century onwards and were prominent in Carmarthenshire society. Rhys Williams of Bwlchgwynt was the High Sheriff of Carmarthenshire in 1672 and his son Griffith was a Mayor of Carmarthen in 1698, as was his son and grandson in the 18th century. The male line died out in 1770 and the inheritance was passed to Elizabeth Williams of Bwlchgwynt, who married into the Jones-Gwynne family of Tregyb, near Llandeilo.

6.2 Map evidence

6.2.1 *Bwlchgwynt* is shown on the Ordnance Survey's Original Surveyors Drawings Carmarthen map sheet, surveyed in 1811. This was the first detailed map of the whole country and shows that a collection of buildings already stood at the location occupied by the modern farmyard. This early survey did not map field boundaries with accurate detail, but the map shows that the land around the farmyard was enclosed and divided into fields.

6.2.2 When the Ordnance Survey published their 1 inch to 1 mile scale First Series map for the area in 1831, based on the 1811 survey, essentially the same picture is presented. This map shows a little more detail of the farmyard at *Bwlch y Gwynt*, indicating that several buildings stood there, although the detail is insufficient to identify the function of individual buildings.

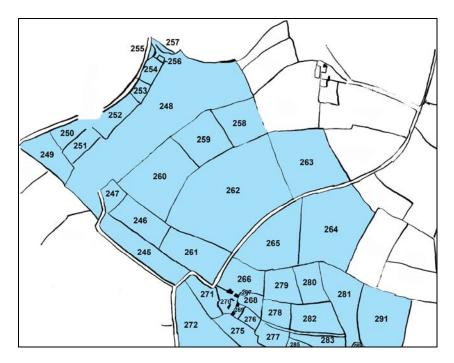
6.2.3 The first detailed map of Bwlchgwynt farm and its field system is the Meidrim parish tithe map of 1844, see Figure 4. This shows that the farm was 294 acres in area and it also shows that most elements in the modern field system on the holding were already present by the 1840s. At this time the tenant was Mary Thomas and the owner John William Hughes Gwynne of Tregyb, near Llandeilo, Carmarthenshire. Gwynne held the property through inheritance from his grandmother, Elizabeth Jones-Gwynne, who was born Elizabeth Williams at Bwlchgwynt.

Table 1: The field names for the northern part of Bwlchgwynt on the parish tithe map (as recorded on the tithe schedule of 1841).

 245 Park Main 246 Park ?Penrhiw 247 Park bach 248 Allt Gellywen 249 Park Cwm 250 Gwaun 251 Park Bach Gellydywyll 252 Park Dafed 253 Park Bach Issa 254 Cottage & Garden 255 Waun Fach 256 Cottage & Garden 	 259 Park Canol 260 Park newydd 261 Park melyn 262 Park Wain Delyn 263 Eglwys donnen 264 Park eithin 265 Park ardd 266 Park esgall 267 Garden 268 Park Llai 269 Garden
257 Garden	
258 Park y Berth	



Figure 4; The northern part of Bwlchgwynt farm, based on the parish tithe map of 1844.



6.2.4 The detail of the farmyard layout on the tithe map does not compare easily to that shown on the 1888 and 1905 1:2500 scale Ordnance Survey maps. These both show the house in its present position with an L-shaped barn to the west. On the 1888 map, this barn is depicted as having a threshing floor to its eastern side. The former stables stand to the southwest of the house to the present day, although they have been converted to a dwelling and outbuilding. The 1888 map shows a long building at this location which seems to have been replaced by the present L-shaped building, on a slightly different alignment, by the time of the 1905 2^{nd} edition 1:2500 scale map.

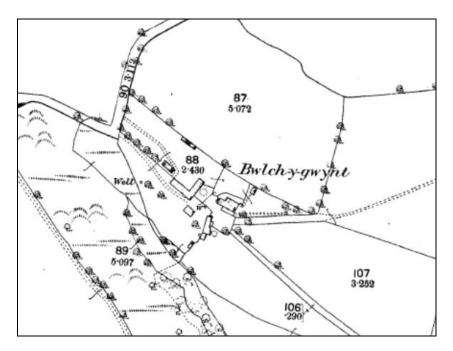


Figure 5; Bwlchgwynt as shown on the 1:2500 OS map of 1888.



6.3 Census evidence

6.3.1 The earliest available census return for Meidrim parish dates to 1841. This shows that 55 year old Mary Thomas farmed Bwlchgwynt. She lived with her four sons and two daughters, aged between 11 and 30, who would have assisted with the farm. She employed two female servants and a boy as an agricultural labourer.

6.3.2 The 1851 census records that Mary Thomas still farmed Bwlchgwynt, now with only her youngest and oldest sons and one daughter living at home. She also employed two male farm labourers and a female general servant. This census gives the size of the farm as 294 acres.

6.3.3 In 1861, John Thomas, 53, the eldest son of Mary Thomas, was farming Bwlchgwynt with his brother Samuel, 31. A niece was also present at the time of the census and the brothers also employed a dairy maid, a house maid, a female general servant and a male carter on the farm.

6.3.4 John Thomas was farming 199 acres at Bwlchgwynt by 1871. He lived with a niece, employing three male farm servants and three female general servants.

6.3.5 By 1881, Samuel Thomas, now 51, is recorded as the head of household at Bwlchgwynt. He farmed 230 acres with his wife Margaret. They lived with three sons and three daughters aged between 1 and 22. An infant grand-daughter was also recorded here. Four male farmworkers and two female general servants were employed at this time.

6.3.6 In 1891, Samuel and Margaret Thomas still farmed the property. They now lived with three sons and a daughter and employed three male farmworkers and a female general servant.

6.3.7 The 1901 census shows that Samuel Thomas continued to farm Bwlchgwynt, though now a widower. His adult sons John and Samuel assisted him and a grandson also lived at the property. A niece was employed as a housekeeper, and two female general servants and four male farmworkers were also employed.

6.3.8 The long association between the Thomas family and Bwlchgwynt continued in 1911, the last set of census returns which are available at present. This shows that John R. Thomas, 42, eldest son of Samuel, was now head of household and lived with his wife, Elizabeth, 31, and their infant daughter. Two female general servants were employed, as well as a cowman, a ploughman and a male farm servant.

6.3.9 The 1920 edition of Kelly's Directory for South Wales and Monmouthshire records a David Henry Lewis as the farmer at Bwlchgwynt. Unless Lewis was a relative, it seems that the link with the Thomas family had been broken by this time.



7. Bwlchgwynt: Proposed turbine site

7.1 The proposed turbine at Bwlchgwynt, Meidrim is to be located at SN2753623089 in a fallow field, approximately 400 metres to the north of the farmyard complex.

7.2 The turbine will require a foundation hole measuring 12.5m x 12.5m in area, which will be cut through the ploughsoil and into the subsoil. An area of hardstanding measuring approximately 29m x 44m will also be created adjoining the east side of the turbine base. Access will be via an existing track from the public road to the east of the site, 575 metres long in total, with a new section of trackway, nearly 80 metres in length, connecting to the turbine site through the field. The cable trench will run south southeast for about 600 metres to the southern side of the farm buildings.

8. Impact Assessment

8.1 When the proposed development site and its environs were visited in June 2014, an assessment was made of the intervisibility of key monuments in the local landscape with the turbine site. This assessment was undertaken on a clear day, with good visibility.

8.2 Within the appraisal area a total of 38 sites were recorded in the appraisal database.

8.3 The Direct and Indirect impact on each site was assessed taking into account both physical and non-physical impacts. Each impact was assessed within the scale Very Low, Low, Moderate, High and Very High, taken into account the significance of the site and the nature of the impact. A full table is found in Appendix A but a summary is tabulated in Table 1 below and illustrated in Figure 6.

8.4 As Table 1 and Appendix A show, no recorded historic assets within the area of the appraisal were determined to be exposed to any significant impact from the proposed turbine development. (Details of the appraisal for direct and indirect impact for each of the sites in Table 1 can be found in Appendix A).

8.5 An examination of the proposed location of the turbine foundation hole and hardstanding area and access track identified no evidence of surface material of archaeological interest. The land was lying fallow with good exposure of the underlying soil surface.

8.6 Access would be gained via a new trackway to the turbine site, linking to an existing trackway to the east. The line of the proposed new trackway was walked during the field visit. This was under pasture with little exposure of the underlying soil surface and no features of archaeological interest were noted. The new trackway would breach one historic field boundaries although this boundary postdates the tithe map of 1844.

8.7 The cable trench would run south-southeastwards towards the southern side of the farmyard area where it would connect to an overhead line. Existing gateways should be used where possible for this route. Where not possible the cable should be run beneath, not through, boundary banks to minimise impact.



Table 2: Impact on sites within the appraisal area around the Bwlchgwynt proposed turbine site

ID Number	Site Name	Site Type	Level of Impact
11	GELLIWEN	CORN MILL	Low
16	GELLIWEN	WOOLLEN MILL	Low
21	CILSANT	COUNTRY HOUSE	Low
24	CILSANT	COMBINATION FARM BUILDING	Low
34	BWLCHGWYNT	TRACKWAY	Low
35	BWLCHGWYNT	BOUNDARY BANK (EARTHWORK)	Low
36	BWLCHGWYNT	FIELD SYSTEM	Low
37	BWLCHGWYNT	FARMSTEAD	Low
38	CILSANT	FARMSTEAD	Low
	CILSANT;	DEFENDED	Very Low
3	PEN GAER FACH	ENCLOSURE	Very Low
22	CILSANT	TRACKWAY	Very Low
29	CILSANT	STANDING STONE?	Very Low
1	PEN Y GRAIG	FINDSPOT	None
2	CILSANT; PEN Y GAER FAWR	INSCRIBED STONE	None
4	CILSANT	UNKNOWN;CROPMARK	None
5	KILSANT;CILSANT	FINDSPOT	None
6	PEN Y GRAIG	FINDSPOT	None
7	EGLWYS DONNEN	CHAPEL?	None
8	GARREG WEN	STANDING STONE?	None
9	PANTYRHEDIN	ROUND BARROW?	None
	CAERLLEON	FIELD SYSTEM;	None
10		ENCLOSURE?	
12	FFYNNON-LAS	WELL?	None
13	LODGE	LODGE	None
14	WAUN	COTTAGE	None
15	CWM	COTTAGE	None
17	BWLCHGWYNT	FARMHOUSE	None
18	GILFACH Y BLAWD	DWELLING	None
19	PANT-Y-COED	BUILDING	None
20	CWM-TWCWR	BUILDING	None
23	CILSANT	QUARRY	None
25	CILSANT	QUARRY	None
26	CILSANT	COTTAGE	None
27	CILSANT	STONE	None
28	CILSANT	WELL	None
30	PENTAIRRHIW	COTTAGE	None
31	ALLT CILSANT	COTTAGE	None
32	ALLT GILFACH Y BLAWD	QUARRY	None
33	GELLIWEN	BUILDING	None

Bwlchgwynt, Meidrim, Carmarthenshire, Historic Environment Appraisal

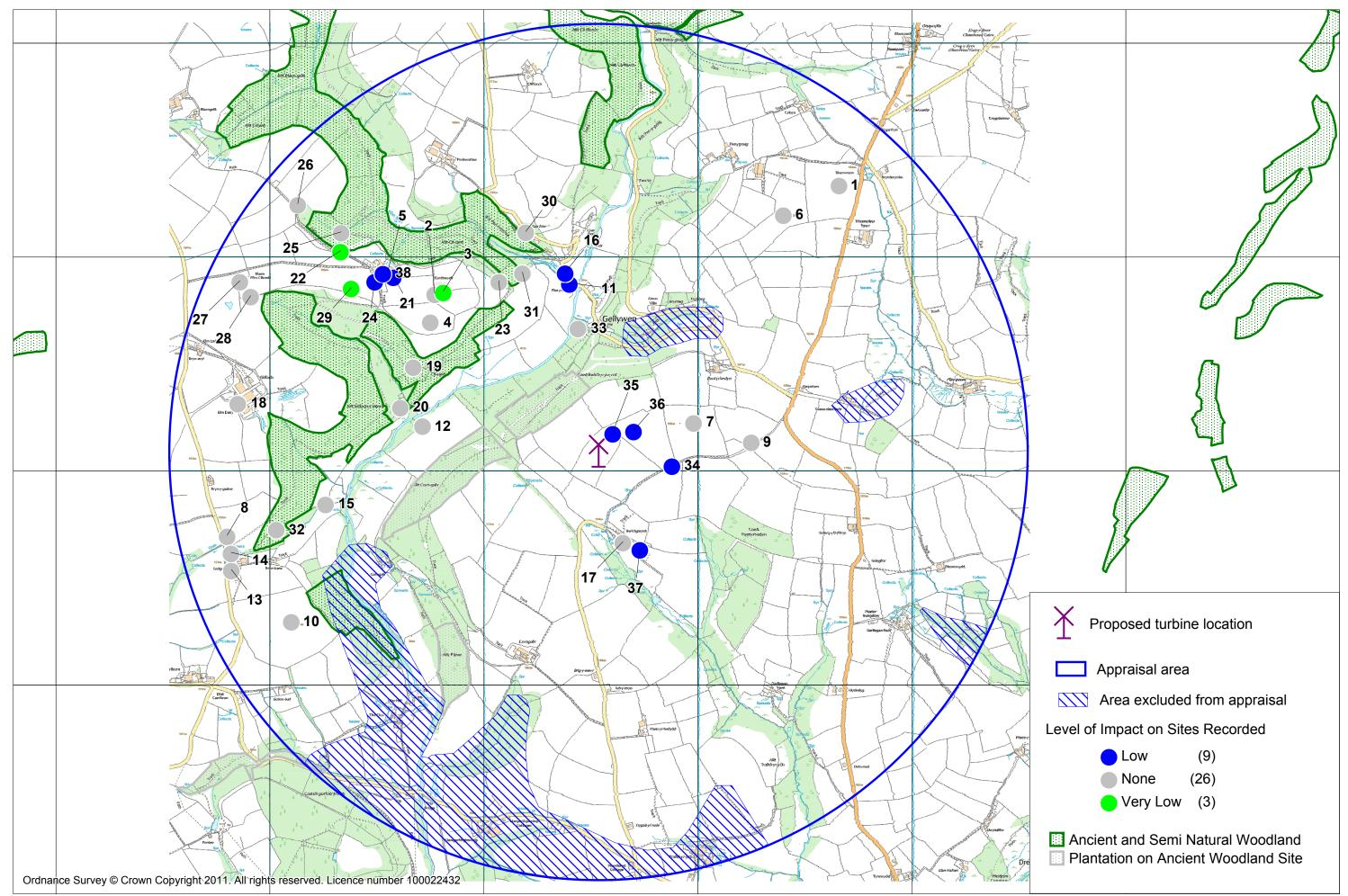


Figure 6: The 2km appraisal area showing the level of impact on sites recorded, labelled with Project ID number



9. Historic Landscape Aspects Relating to the Bwlchgwynt Proposed Turbine

9.1 The following aspects of the historic environment around the Bwlchgwynt proposed turbine site have also been considered by this appraisal, as required by the brief supplied by the Dyfed Archaeological Trust Heritage Management Section (DAT, HM, Undated);

9.2 Scheduled Ancient Monuments in their settings

There are no Scheduled Ancient Monuments within the revised appraisal area.

9.3 Previously Recorded Non-scheduled Ancient Monuments in their settings

Three Non-scheduled Ancient Monuments in the appraisal area are thought likely to experience a Very Low indirect, visual impact. These are the definded enclosure at Cilsant/ Pen Gaer Fach (ID number 3), a trackway (ID number 22) and a possible standing stone (ID number 29). The turbine would be visible from the sites, but at distance and with no impact on the setting of the monuments. Potential impacts on Non-scheduled Ancient Monuments are included in Appendix A and Table 3. The significance of Non-scheduled Ancient Monuments is addressed in Appendix C.

ID Number	Site Name	Site Type	Level of Impact
3	CILSANT;	DEFENDED	Very Low
3	PEN GAER FACH	ENCLOSURE	
22	CILSANT	TRACKWAY	Very Low
29	CILSANT	STANDING STONE?	Very Low

Table 3: Impacts on Non-scheduled Ancient Monuments

9.4 Newly identified historic assets

Five newly recorded historic assets were noted for this appraisal at or near the turbine site. These are the farmstead at Bwlchgwynt (ID number 37) and its field system (ID number 36), a trackway (ID number 34) and a field boundary (ID number 35). A farmstead record was also created for the farmstead at Cilsant. There will be both direct, physical impacts and indirect, visual impacts on the farmstead, field system, boundary bank and trackway at Bwlchgwynt, but these are all assessed as Low impacts. The main impact would be associated with the construction of the access track, but the developer has consulted with Trysor to choose the option with the lowest level of impact possible. The details of these sites are included in Appendices A, B & C.

ID Number	Site Name	Site Type	Level of Impact
34	BWLCHGWYNT	TRACKWAY	Low
35	BWLCHGWYNT	BOUNDARY BANK (EARTHWORK)	Low
36	BWLCHGWYNT	FIELD SYSTEM	Low
37	BWLCHGWYNT	FARMSTEAD	Low
38	CILSANT	FARMSTEAD	Low

Table 4: Impacts on Newly Identified sites



9.5 Listed Buildings in their settings

There are three Listed Buildings within the appraisal area. Two of these would experience a Low indirect, visual impact from the proposed turbine. These are the house and a farm building at Cilsant (ID numbers 21 & 24). The proposed turbine would be visible, but 1.3km to the southeast, although vegetation and trees are likely to screen the view to some degree. The development would not affect the setting of this dwelling.

ID Number	Site Name	Site Type	Level of Impact
21	CILSANT	COUNTRY HOUSE	Low
24	CILSANT	COMBINATION FARM	Low
24		BUILDING	
30	PENTAIRRHIW	COTTAGE	None

Table 5: Impacts on Listed Buildings

9.6 Non-statutory buildings of local importance

Two recorded non-statutory buildings are thought to be likely to have a Low level of visual, indirect impact due to the proposed turbine being visible from distance from each location. The settings of the buildings would not be affected by the development however.

ID Number	Site Name	Site Type	Level of Impact
11	GELLIWEN	CORN MILL	Low
16	GELLIWEN	WOOLLEN MILL	Low

Table 6: Impacts on Non-statutory buildings of local importance

9.7 Registered Parks & Gardens and their essential settings.

There are no Registered Parks and Gardens within the revised study area.

9.8 Registered Historic Landscapes

The development site does not lie in a Registered Historic Landscape.

9.9 Non-registered Historic Landscapes

The development site does not lie in a Special Landscape Area.

9.10 LANDMAP and landscape characterisation information

The proposed turbine would stand in the Meidrim LANDMAP Historic Landscape Aspect Area (CRMRTHL42462). This aspect area is defined by small fields and scattered woodlands with dispersed farms, some larger holdings and hamlets. The historic assets that are characteristic of this area are extant buildings such as churches, chapels and mills, small industrial sites and Iron Age hillforts/defended enclosures. It has an overall evaluation of High. The proposed turbine would not have a significant impact on the essential character of the area, as the development would not cause damage to existing field boundaries or associated landscape elements.

9.11Conservation Area

There are no Conservation Areas within the revised study area.



9.12 Tir Gofal interests or requirements

The farm has been in Tir Gofal for 10 years but no relevant interests were identified.

9.13 Buried archaeological potential

During the field visit, no physical, visible evidence was noted suggestive of significant buried archaeology at the proposed development site. There is also no documentary, cartographic or aerial photographic evidence of buried archaeology at the proposed location for the turbine.

9.14 Palaeoenvironmental potential

No palaeoenvironmental potential can be identified at the Bwlchgwynt turbine site. It is situated in a very dry fallow field.

9.15 Hedgerows and field patterns

Bwlchgwynt is shown on the Ordnance Survey's Original Surveyors Drawings Carmarthen map sheet, surveyed in 1811. This early survey did not map field boundaries with accurate detail, but the map shows that the land around the farmyard was enclosed and divided into fields. The first detailed map of Bwlchgwynt farm and its field system is the Meidrim parish tithe map of 1844. This shows that most elements in the modern field system on the holding were already present by the 1840s. The field system today is one of irregular, generally large field parcels, defined by earthwork boundary banks, topped with mature hedgerows.

9.16 Ancient woodland

There are four areas of Ancient and Semi-natural Woodlands within the appraisal area as well as two areas of Plantation on Ancient Woodland site. The Ancient and Semi Natural woodlands lie over 730 metres to the northwest of the turbine, cloaking the valley sides of Allt Cil-Fforch, Allt Cilsant and Allt Gilfach y Blawd. There is no direct impact on these woodlands and no indirect visual impact. The Plantations on Ancient Woodland sites lie on the northwest facing slope of Allt Corn-gafr and Coed Bwlchgwynt, over 250 metres from the turbine. There would be no direct impact on these conifer plantations, the turbine would be visible above them when viewed from certain point to the north and northwest, but the impact would be Very Low.

9.17 Place-names

There are no place-names of archaeological significance closely associated with the proposed turbine site.

9.18 Cumulative impact

No other wind turbines were visible in close proximity to Bwlchgwynt. Turbines were visible to the southwest at Princes Gate, Narberth. The Llanboidy windfarm was visible to the northwest.

9.19 National Park

Bwlchgwynt is not situated close to any National Park.



10. Conclusion

10.1 There would not be a significant impact on the historic environment or on individual historic assets in relation to the proposed development of a wind turbine at Bwlchgwynt

10.2 There are no Scheduled Ancient Monuments within the revised appraisal area.

10.3 Of the three Listed Buildings in the revised appraisal area, two would experience a Low indirect, visual impact from the proposed turbine. These are the farmhouse and an farm building at Cilsant (ID number 21 & 24) which lies to the northwest of proposed turbine.

10.4 Ten other historic assets would experience a Low or Very Low level of impact. Four of these are features associated with the farmstead and field system at Bwlchgwynt, which will experience a Low direct, physical impact, but in no case will the impact be significant. The existing trackway (ID number 34) may need to be widened in certain places, cutting into the banks that define either side, but this will be limited and will not remove the bank, keeping the defining line of the banks. Some levelling of the surface of trackway ID number 34 would also be likely, but bedrock is exposed along much of the present trackway surface and such work would therefore be highly unlikely to cause damage to archaeological features and is not of concern. The remaining sites would only experience an indirect, visual impact due to intervisibility with the turbine. None of these are significant historic assets.

10.5 On the basis of this appraisal no archaeological mitigation is thought necessary at this site. There are no attested archaeological monuments or historic assets of significance in close proximity to the proposed development site and no evidence on the ground or on aerial photographs to suggest that buried archaeological features exist there.

11. Reporting

11.1 Copies of this report will be provided to the client and the Regional Historic Environment Record.



12. References

12.1 Map sources Ordnance Survey, 1811, 2" to 1 mile Original Surveyors drawing Ordnance Survey, 1831, 1" to 1 Mile Ordnance Survey, 1888, 1:2500, 1st edition, surveyed 1887 Ordnance Survey, 1905, 1:2500 2nd edition Ordnance Survey, 1948, 1:2500 scale Mydrim parish tithe map 1844 and apportionment, 1841

12.2 Web-based materials English Heritage, 2011, *The Setting of Heritage Assets*

RCAHMW, Historic Wales Portal

12.3 Published sources Cadw, 2011, Conservation Principles for the sustainable management of the historic environment of Wales,

Cadw & CCW, 2007, Guide to the Good Practice on using the Register of Landscapes of Historic Interest in Wales in the planning and development process.

Welsh Office, 1996, *Planning and the Historic Environment: Archaeology* Welsh Office Circular 60/96

12.4 Unpublished sources Dyfed Archaeological Trust, Historic Environment Record

DAT HM, Undated, Generic Brief for the preparation of an historic environment appraisal

Trysor, 2014, Specification for an Historic Environment Appraisal at Bwlchgwynt Meidrimt, Carmarthenshire.

Carmarthenshire County Council, 2011, Special Landscape Areas

Jenny Hall & Paul Sambrook Trysor, June 2014



Appendix A: Bwlchgwynt Impacts



ID number:	1 PEN Y GRAIG Is there a Direct Impact:	No	FINDSPOT
	Is there an Indirect Impact:	No	
Overall Impact:	None		The spindle whorl was found a moved from its location in the 1980s but no further finds or archaeological features were noted.
======================================	2 CILSANT;PEN Y C FAWR Is there a Direct Impact:	======= GAER No	INSCRIBED STONE
	Is there an Indirect Impact:	No	
Overall Impact:	None		This stone no longer survives.
======================================	3 CILSANT;PEN GA Is there a Direct Impact:	ER FACH	OCCUPATION SITE,FINDSPOT,ECCLESIAS TICAL ENCLOSURE,DEFENDED ENCLOSURE
	Is there an Indirect Impact:	Yes	Intervisibility
Overall Impact:	Very Low		The proposed turbine would be 1km to the southeast. Views from the area of the enclosure would be partly screened by a hedgerow to the south of the site.
======================================	4 CILSANT Is there a Direct Impact: Is there an Indirect Impact:	No	UNKNOWN,CROPMARK
Overall Impact:	None		The features shown on aerial photographs are thought to be natural in origin rather than archaeological features.
ID number:	5 KILSANT;CILSAN Is there a Direct Impact: Is there an Indirect Impact:	No	FINDSPOT
Overall Impact:	None		The find has been moved but its precise findspot is not recorded. No archaeological features were recorded in association with the findspot.
======================================	6 PEN Y GRAIG Is there a Direct Impact:	 No	FINDSPOT
0 "	Is there an Indirect Impact:	No	
Overall Impact:	None		The spindle whorl was found a moved from its location in the 1980s but no further finds or

archaeological features were noted.



ID number:	7 EGLWYS DONNED Is there a Direct Impact:	N No	CHAPEL?
Overall Impact:	Is there an Indirect Impact: None	No	There are no archaeological features associated
			with this place name. The RCAM in 1917 suggested that 'Eglwys Donnen' was in fact a misrepresentation of the locally used name Glws Onnen. No evidence of a church or chapel has ever been suggested.
ID number:	8 GARREG WEN		STANDING STONE?
	Is there a Direct Impact: Is there an Indirect Impact:	No No	
Overall Impact:	None	110	A local informant told DAT that a white quartz
			rubbing stone stood here until the 1940s or 1950s, when it was taken away. There is no evidence to confirm that the stone was an antiquity.
ID number:	9 PANTYRHEDIN		ROUND BARROW?
	Is there a Direct Impact: Is there an Indirect Impact:	No	
Overall Impact:	None		This record was based on a comment from the landowner in 1984 and not verified on the ground at the time. There is no proof that a cairn ever existed here and one was not found by DAT when the site was visited some 20 years later.
ID number:	10 CAERLLEON	======	FIELD
	Is there a Direct Impact:	No	SYSTEM, ENCLOSURE?
	Is there an Indirect Impact:		
Overall Impact:	None		There is evidence of post medieval boundary removal here, to create a larger field parcel, but no evidence has been produced to confirm suggestions made in the 1980s that an earlier field system underlies the modern field system.
ID number:	11 GELLIWEN Is there a Direct Impact:	 No	CORN MILL
	Is there an Indirect Impact:	Yes	Intervisibility
Overall Impact:	Low		The top of the proposed turbine would be visible from this location, although mature trees to the southeast of the mill partly screen the view and protect the setting of this attractive building.



ID number: 12 FFYNNON-LAS WELL? Is there a Direct Impact: No Is there an Indirect Impact: No **Overall Impact:** There is no archaeological evidence for a well None recorded in association with this "fynnon" placename. A cottage of that name stood nearby however. _____ ID number: 13 LODGE LODGE Is there a Direct Impact: No Is there an Indirect Impact: No **Overall Impact:** None The proposed turbine would not be visible from this location. _____ _____ ID number: 14 WAUN COTTAGE Is there a Direct Impact: No Is there an Indirect Impact: No **Overall Impact:** None This cottage was demolished during the 20th century and the land converted for use as pasture. ______ ID number: 15 CWM COTTAGE Is there a Direct Impact: No Is there an Indirect Impact: No **Overall Impact:** None This site is hidden in a wooded area and trees would block views of the wind turbine. _____ ID number: **GELLIWEN** WOOLLEN MILL 16 Is there a Direct Impact: No Is there an Indirect Impact: Yes Intervisibility **Overall Impact:** Low The top of the proposed turbine is likely to be visible, on high ground some 850m to the south. _____ _____ _____ ID number: 17 BWLCHGWYNT FARMHOUSE Is there a Direct Impact: No Is there an Indirect Impact: No **Overall Impact:** It is not thought likely that the proposed turbine None would be visible from this location. _____



ID number:	18 GILFACH Y BLAV Is there a Direct Impact:	VD No	DWELLING
Overall Impact:	<i>Is there an Indirect Impact:</i> None	No	A stand of mature deciduous trees would block the eastwards view from the dwelling towards the proposed turbine site.
ID number:	19 PANT-Y-COED Is there a Direct Impact:	 No	BUILDING
	Is there an Indirect Impact:	No	
Overall Impact:	None		This site is hidden in a dense conifer plantation and trees would block any views of the wind turbine from this site.
======== ID number:	20 CWM-TWCWR Is there a Direct Impact:	 No	BUILDING
	Is there an Indirect Impact:	No	
Overall Impact:	None		This site is hidden in a dense conifer plantation and trees would block any views of the wind turbine from this site.
====== ID number:	21 CILSANT Is there a Direct Impact:	No	COUNTRY HOUSE
Overall Impact:	Is there an Indirect Impact: Low	No	The proposed turbine would be visible from this location, being 1.3km to the southeast. The impact will be purely visual. Distance, trees and hedgerows will reduce impact to some degree. There would be no impact on the setting of the building.
======================================	22 CILSANT Is there a Direct Impact:	======= No	TRACKWAY
	Is there an Indirect Impact:	Yes	Some intervisibility
Overall Impact:	Very Low		The proposed turbine is likely to be visible from some sections of this trackway but with minimal visual impact. The turbine would be c.1.5km to the southeast.
========= ID number:	23 CILSANT Is there a Direct Impact:	 No	QUARRY
Overall Impact:	<i>Is there an Indirect Impact:</i> None	No	The proposed turbine would not be visible from this location.



ID number:	24 CILSANT		COMBINATION FARM BUILDING
	Is there a Direct Impact:	No	
	Is there an Indirect Impact:	Yes	Intervisibility
Overall Impact:	Low		The proposed turbine is likely to be visible from this location, although some mature trees may partly screen the view. There would be no impact on the setting of the building.
ID number:	25 CILSANT Is there a Direct Impact:	No	QUARRY
	Is there an Indirect Impact:	No	
Overall Impact:	None		This minor quarry working is found in a dense conifer plantation and no view of the proposed turbine would be possible.
ID number:	26 CILSANT	:	COTTAGE
	Is there a Direct Impact:	No	
	Is there an Indirect Impact:	No	
Overall Impact:	None		There is no documentary, map or physical evidence that a cottage ever stood at this location and the record is speculative.
======================================	 27 CILSANT		STONE
	Is there a Direct Impact:	No	
	Is there an Indirect Impact:	No	
Overall Impact:	None		The proposed turbine would have no impact on this feature, which has been moved from its original (unrecorded) location.
======================================	 28 CILSANT		WELL
1D number.	Is there a Direct Impact:	No	WEEL
	Is there an Indirect Impact:	No	
Overall Impact:	None		A mature hedgerow would block the view towards the proposed turbine from this location.
ID number:	29 CILSANT Is there a Direct Impact:	 No	STANDING STONE?
	Is there an Indirect Impact:	Yes	Intervisibility
Overall Impact:	Very Low		The stone may be a natural feature, archaeological interest is not proved. The turbine would be visible, over 1km to the east, but with only minimal visual impact on this feature.



ID number:	30 PENTAIRRHIW Is there a Direct Impact:	No	COTTAGE
Overall Impact:	<i>Is there an Indirect Impact:</i> None	No	This disused cottage is surrounded by trees and vegetation that would block views towards the proposed turbine.
ID number:	31 ALLT CILSANT Is there a Direct Impact:	 No	COTTAGE
Overall Impact:	<i>Is there an Indirect Impact:</i> None	No	The proposed turbine would not be visible from this location.
============ ID number:	32 ALLT GILFACH Y Is there a Direct Impact:	BLAWD No	QUARRY
Overall Impact:	<i>Is there an Indirect Impact:</i> None	No	The proposed turbine would not be visible from this location.
ID number:	33 GELLIWEN Is there a Direct Impact: Is there an Indirect Impact:	No	BUILDING
Overall Impact:	None	NO	The proposed turbine would not be visible from this location.
========== ID number:	34 BWLCHGWYNT Is there a Direct Impact:	Yes	TRACKWAY Some minor preparation may be needed to make the track suitable for vehicular access and some
Overall Impact:	Is there an Indirect Impact: Low	Yes	re-cutting of the defining banks Potential for damage to defining banks along the length of the trackway The trackway is generally sufficiently wide and firm for the passage of vehicles. Some cleaning/cutting of the base of the banks either side may be required to better define the track. This will not cause a significant impact as the top of the bank will be maintained.
ID number:	35 BWLCHGWYNT Is there a Direct Impact:	Yes	BOUNDARY BANK (EARTHWORK) Would be breached by the access track to the
	Is there an Indirect Impact:		development site Potential for further damage or erosion of the boundary bank post-construction
Overall Impact:	Low		Only a short section of bank will be removed. The bank post-dates the tithe map and is not considered to be of high importance.



ID number:	36 BWLCHGWYNT		FIELD SYSTEM
	Is there a Direct Impact:	Yes	The turbine and its cable trench will be located
	Is there an Indirect Impact:	Ves	within the field system The turbine will have a visual impact on parts of
	is mere un indreet impact.	105	the field system.
Overall Impact:	Low		Physical impact will be limited to breaching a single, 19th century boundary bank and constructing an access track through two fields. An hardstanding area will be created and the turbine foundation and cable trench will also be excavated.
ID number:	37 BWLCHGWYNT		FARMSTEAD
	Is there a Direct Impact:	Yes	The turbine and its cable trench will be located on the farm.
	Is there an Indirect Impact:	Yes	The turbine will have a visual impact on parts of the farm.
Overall Impact:	Low		The turbine development will generally only have a low impact. It will not be visible from the farmyard and physical impact will be limited to breaching a single, 19th century boundary bank and limited preparation on sections of the access trackway,
ID number:	38 CILSANT	Ne	FARMSTEAD
	Is there a Direct Impact:	No	T_4
0 11 1	Is there an Indirect Impact:	Yes	Intervisibility
Overall Impact:	Low		The proposed turbine would be visible from some parts of the property, being 1.3km to the southeast of the dwelling. The impact will be purely visual. Distance, trees and hedgerows will reduce impact to some degree.



Appendix B: Written Descriptions Of Newly Recorded Archaeological Sites



ID number:	34	. I	BWLCHGW	WYNT		TRACKW	AY
HER PRN:		NM	R NPRN:	0			
NGR:	SN27879	923027	Grid refer	ence taken at p	oint along li	near site	
				Broadclass:	Transport		
Period:	Post Mee						
Form:	Earthwo	rk		Condition:	Intact	- D - 1	
Site Status: Description:	This s	ınkon tr	ackway cro	SAM number.		LB number:	grade:
Description.	Description: This sunken trackway crosses Bwlchgwynt Farm, Meidrim. It is shown on all Ordnance Survey maps since the 1811 Original Surveyors Drawings. It is now a public footpath, bu is mainly used to give access to the fields at the northern end of the farmstead.					public footpath, but	
Rarity:		Comm	on				
Reference:							
Documentati	on:						
Group Value	:	None					
Evidential Va	alue:	Histori	ic mapping,	, still in use as a	path and fo	or farm access	
Historical Va	lue:	None					
Aesthetic Val	lue:	None					
Communal Value: Public footpath							
Significance: Locally Important							
ID number:	35	I	BWLCHGW	WYNT		BOUNDA	RY BANK
						(EARTHW	/ORK)
HER PRN:			R NPRN:	0			
NGR:	SN27602	223180	Grid refer	ence taken at co			
Period:	Post Mee	lieval		Broadclass:	Agricultu	re and Subsistence	
Form:	Earthwor			Condition:	Intact		
Site Status:				SAM number.	•	LB number:	grade:
Description: This boundary bank defines the northern side of a field parcel on Bwlchgwynt farm. It was proposed in 2014 that a breach be made through the eastern end of the boundary to allow a new access track to pass through. The boundary consists of an earthwork bank, just over 1 metre high, topped by a mature blackthorn hedgerow. This boundary is not shown on the parish tithe map of 1844 but had been created by the time of the 1888 Ordnance Survey 1:2500 map.							
Rarity:		Comm	on				
Reference:							
Documentati	on:						
Group Value	:	Part of	the field sy	ystem on Bwlch	gwynt farm	L	
Evidential Va	alue:	Shown	n on late 19t	th century OS n	naps. Earthv	vork bank with hec	lgerow.
Historical Va	lue:	None					
Aesthetic Val	lue:	None					
Communal V	alue:	None					
Significance:	•	Minor	Importance	2			



ID number:	36	E	BWLCHG	WYNT		FIELD SYST	ΈM
HER PRN:		NM	R NPRN:	0			
NGR:	SN2770)23190	Grid refe	rence taken at ce	ntre of sit	e	
	51(2770)	23170	Gild fele	Broadclass:		ure and Subsistence	
Period:	Post Med	lieval		Diotactass.	righteur	are and Subsistence	
Form:	Complex			Condition:	Intact		
Site Status:				SAM number:		LB number:	grade:
Description: Bwlchgwynt is shown on the Ordnance Survey's Original Surveyors Drawings Carmarthen map sheet, surveyed in 1811. This early survey did not map field boundaries with accurate detail, but the map shows that the land around the farmyard was enclosed and divided into fields. The first detailed map of Bwlchgwynt farm and its field system is the Meidrim parish tithe map of 1844. This shows that most elements in the modern field system on the holding were already present by the 1840s. The field system today is one of irregular, generally large field parcels, defined by earthwork boundary banks, topped with mature hedgerows.							
Rarity:		Comm	on				
Reference:							
Documentati	on:						
Group Value	:	The fie	ld system	of Bwlchgwynt f	farm		
Evidential Va	alue:	Earthw	ork field b	oundary banks,	mostly he	dged	
Historical Va	lue:	None					
Aesthetic Val	ue:	None					
Communal V	alue:	None					
Significance:		Locally	/ Importan	t			
ID number:	37	F	3WLCHG	WYNT		FARMSTEA	D
HER PRN:		NM	R NPRN:	0			
NGR:	SN27729	922637	Grid refe	rence taken at ce	ntre of sit	e	
				Broadclass:	Agricult	ure and Subsistence	
Period:	Post Med						
Form:	Complex			Condition:	Intact		
Site Status:				SAM number:		LB number:	grade:
Description:	Cadifo	r Fawr.	The Willia	ams family lived	at Bwlch	escendents of the medi gwynt from the late 16	oth century

Cadifor Fawr. The Williams family lived at Bwlchgwynt from the late 16th century onwards and were prominent in Carmarthenshire society. Rhys Williams of Bwlchgwynt was the High Sheriff of Carmarthenshire in 1672 and his son Griffith was a Mayor of Carmarthen in 1698, as was his son and grandson in the 18th century. The male line died out in 1770 and the inheritance was passed to Elizabeth Williams of Bwlchgwynt, who married into the Jones-Gwynne family of Tregyb, near Llandeilo.

Bwlchgwynt is shown on the Ordnance Survey's Original Surveyors Drawings Carmarthen map sheet, surveyed in 1811. When the Ordnance Survey published their 1 inch to 1 mile scale First Series map for the area in 1831, based on the 1811 survey, more detail of the farmyard at Bwlch y Gwynt is shown, indicating that several buildings stood there, although the detail is insufficient to identify the function of individual buildings.

The first detailed map of Bwlchgwynt farm and its field system is the Meidrim parish tithe map of 1844. This shows that the farm was 294 acres in area and it also shows that most



elements in the modern field system on the holding were already present by the 1840s. At this time the tenant was Mary Thomas and the owner John William Hughes Gwynne of Tregyb, near Llandeilo, Carmarthenshire. Gwynne held the property through inheritance from his grandmother, Elizabeth Jones-Gwynne, who was born Elizabeth Williams at Bwlchgwynt.

The detail of the farmyard layout on the tithe map does not compare easily to that shown on the 1888 and 1905 1:2500 scale Ordnance Survey maps. These both show the house in its present position with an L-shaped barn to the west. On the 1888 map, this barn is depicted as having a threshing floor to its eastern side. The former stables stand to the southwest of the house to the present day, although they have been converted to a dwelling and outbuilding. The 1888 map shows a long building at this location which seems to have been replaced by the present L-shaped building, on a slightly different alignment, by the time of the 1905 2nd edition 1:2500 scale map.

The earliest available census return for Meidrim parish dates to 1841. This shows that 55 year old Mary Thomas farmed Bwlchgwynt. She lived with her four sons and two daughters, aged between 11 and 30, who would have assisted with the farm. She employed two female servants and a boy as an agricultural labourer.

The 1851 census records that Mary Thomas still farmed Bwlchgwynt, now with only her youngest and oldest sons and one daughter living at home. She also employed two male farm labourers and a female general servant. This census gives the size of the farm as 294 acres.

In 1861, John Thomas, 53, the eldest son of Mary Thomas, was farming Bwlchgwynt with his brother Samuel, 31. A niece was also present at the time of the census and the brothers also employed a dairy maid, a house maid, a female general servant and a male carter on the farm.

John Thomas was farming 199 acres at Bwlchgwynt by 1871. He lived with a niece, employing three male farm servants and three female general servants.

By 1881, Samuel Thomas, now 51, is recorded as the head of household at Bwlchgwynt. He farmed 230 acres with his wife Margaret. They lived with three sons and three daughters aged between 1 and 22. An infant grand-daughter was also recorded here. Four male farmworkers and two female general servants were employed at this time.

In 1891, Samuel and Margaret Thomas still farmed the property. They now lived with three sons and a daughter and employed three male farmworkers and a female general servant.

The 1901 census shows that Samuel Thomas continued to farm Bwlchgwynt, though now a widower. His adult sons John and Samuel assisted him and a grandson also lived at the property. A niece was employed as a housekeeper, and two female general servants and four male farmworkers were also employed.

The long association between the Thomas family and Bwlchgwynt continued in 1911, the last set of census returns which are available at present. This shows that John R. Thomas, 42, eldest son of Samuel, was now head of household and lived with his wife, Elizabeth, 31, and their infant daughter. Two female general servants were employed, as well as a cowman, a ploughman and a male farm servant.

The 1920 edition of Kelly's Directory for South Wales and Monmouthshire records a David Henry Lewis as the farmer at Bwlchgwynt. Unless Lewis was a relative, it seems that the link with the Thomas family had been broken by this time.

Rarity:

Common



Reference:						
Documentation:						
Group Value:	Includes a farmhouse, outbuildings and field system					
Evidential Value:	Farmland is still being worked					
Historical Value:	History given by Francis Jones in his "Historical Homes of Carmarthenshire"					
Aesthetic Value:	None					
Communal Value:	None					
Significance:	Locally Important					
ID number: 3	3 CILSANT FARMSTEAD					
HER PRN:	NMR NPRN: 0					
<i>NGR:</i> SN2652	823928 Grid reference taken at centre of site					
	Broadclass: Agriculture and Subsistence; Domestic					
Period: Post Medieval						
<i>Form:</i> Comple	Condition: Intact					
Site Status:	SAM number: LB number: grade:					
Description: A farmstead complex, which includes a listed house and lofted stable block (PRNs 47113 & 47121). Cilsant is said to have medieval origins and to once have been a fortified mansion. The old mansion probably stood alongside the present dwelling, which dates to the 18th century, but the original house appears to have been removed by the mid-19th century.						
Rarity:	Common					
Reference:						
Documentation:Rees, W, 1932, Map of South Wales and the Borders in the 14th century. OS. Jones, Francis, 1987, Historic Homes of Carmarthenshire.Group Value:A range of farm buildings and the dwelling form the core of this working farm						
	Standing buildings and working farm					
Historical Value:	Described in historical sources					
Aesthetic Value:	Mentioned in the poetry of Lewys Glyn Cothi					
Communal Value:	None					
Significance:	Nationally Important					



Appendix C:

Site Appraisals Within Study Area



Bwlchgwynt, Meidrim, Carmarthenshire, Historic Environment Appraisal
--

HER PRN: 3431 NMR NPRN: NGR: SN28662434 Grid reference taken at centre of site Period: Roman,Fron Age Form: Finds Condition: Moved Site Status: SAM number: LB number: grade: Rarity: Common Keference: Boodeners: grade: Documentation: Group Value: None Find reported in the 1980s. Documentary evidence only. Historical Value: None Significance: Locally Important On number: 2 CLSANT;PEN Y GAER FAWR INSCRIBED STONE Significance: Locally Important INSCRIBED STONE Eroadelass: Religious Ritual and Funcrary Period: Uhknown;Early Medieval Formaclass: Religious Ritual and Funcrary grade: Rarity: Not rare SAM number: LB number: grade: Rarity: Not rare SAM number: LB number: grade: Rarity: Not rare SAM number: LB number: grade: Rarity: None Sam number: LB number: grade: Rarity: Not rare </th <th>ID number:</th> <th>1 PE</th> <th>N Y GRAIG</th> <th>FINDS</th> <th>SPOT</th>	ID number:	1 PE	N Y GRAIG	FINDS	SPOT		
Brandecines: Form: <br< th=""><th>HER PRN:</th><th>3431 NMR</th><th>NPRN:</th><th></th><th></th></br<>	HER PRN:	3431 NMR	NPRN:				
Form: Finds Condition: Moved Site Status: SAM number: LB number: grade: Rariy: common grade: Rariy: None Group Value: None Evidential Value: None Assthetic Value: None Assthetic Value: None Commonal Value: None Significance: LCLSANT:PEN Y GAER FAWR INSCRIBED STONE Ifter PRN: 39-67 NMR NPRN: NoR Sadd rate Ference taken at centre of site Brondelass: Religious Ritual and Funerary grade: Period: Unknown: SAM number: LB number: grade: Site Status: SAM number: LB number: grade: Grider Form: Structure: SAM number: LB number: grade: Grider Form: Structure: SAM number: LB number: grade: Gring value: None Sitre fe	NGR:	SN28662434 C					
Site Status:SAM number:LB number:grade:Rarity:CommonReference:CommonBocumentation:NoneGroup Value:NoneEvidential Value:NoneKistorical Value:NoneAssthetic Value:NoneCommunal Value:NoneSignificance:Locally ImportantID number:2CILSANT;PEN Y GAER FAWRINSCRIBED STONEHER PRN:39673967STORE STOREPeriod:Unknown:Period:Structure:Form:Structure:Structure:Condition:More:Structure:Group Value:Not rareReference:Socumentary sourcesInstorical Value:NoneStructure:None<	Period:	Roman;Iron Age					
Rarity: Common Reference: Jocumentation: Group Value: None Evidential Value: Find reported in the 1980s. Documentary evidence only. Historical Value: None Aesthetic Value: None Communal Value: None Priod: SN26772383 Grid reference taken at centre of site Broadclass: Period: Unknown:Early Medieval Form: Structure Condition: Moved Site Status: SAM number: LB number: grade: Rarity: Not rare Reference: Group Value: None Documentation: Group Value: None Significance: Unknown Ibitorical Value: None Significance: Unknown Significance:		Finds					
Reference: Jocumentation: Group Value: None Evidential Value: Find reported in the 1980s. Documentary evidence only. Historical Value: None Aesthetic Value: None Aesthetic Value: None Communal Value: None Significance: Locally Important NGR: SN26772383 Grid reference taken at centre of site Broadclass: Religious Ritual and Funerary Period: Unknown;Early Medieval Broadclass: Form: Strue: Condition: Movel Site Status: SAM number: LB number: grade: Rariy: Not rare SAM number: LB number: grade: Group Value: None Same Same Same Same Group Value: None Same Same Same Same Same Same Same Same				LB number:	grade:		
Documentation:NoneGroup Value:NoneEvidential Value:NoneHistorical Value:NoneAesthetic Value:NoneCommunal Value:StatistrationOp number:2ClLSANT;PEN Y GAER FAWRINSCRIBED STONEHER PRN:3967 VMR NPRN:Period:Unknow::Early MedievalForad:Unknow::Early MedievalForaditass:Religious Ritual and FuneraryPeriod:Unknow::Early MedievalForaditass:Not rareReference:Statistics:Communal Value:NoneEvidential Value:NoneEvidential Value:NoneCommunal Value:NoneCommunal Value:NoneIstorical Value:NoneCommunal Value:NoneSignificance:UnknownIf number:3ClLSANT;PEN GAER FACHOCCUPATION SITE,FINDSPOT,ECCL ESIASTICAL ENCLOSURE,DEFENDIt number:396 VMRNPRN:KirSives1238GrisSives1238ClLSANT;PEN GAER FACHOCCUPATION SITE,FINDSPOT,ECCL ESIASTICAL ENCLOSURE,DEFEND		Common					
Group Value: None Evidential Value: Find reported in the 1980s. Documentary evidence only. Historical Value: None Aesthetic Value: None Communal Value: None Communal Value: None Communal Value: None Significance: Locally Important HD number: 2 CILSANT; PEN Y GAER FAWR INSCRIBED STONE HER PRN: 3967 NMR NPRN: NGR: SN26772383 Grid reference taken at centre of site Broadclass: Religious Ritual and Funerary Period: Unknown:Early Medieval Form: Structure Condition: Moved Site Status: SAM number: LB number: grade: Rarity: Not rare Reference: Documentation: Group Value: None Evidential Value: Documentary sources Historical Value: None Evidential Value: None Communal Value: None Significance: Unknown: Historical Value: None Significance: Unknown Significance: Unknown Karsen Structure None Communal Value: None Significance: Unknown More HER PRN: 3969 NMR NPRN: NGR: SN26812384 Grid reference taken at centre of site	-						
Evidential Value:Find reported in the 1980s. Documentary evidence only.Historical Value:NoneAesthetic Value:NoneCommunal Value:NoneSignificance:Locally ImportantID number:2CILSANT;PEN Y GAER FAWRINSCRIBED STONEHER PRN:3967NMR NPRN:NGR:SN26772383Grid reference taken at centre of site Broadclass:Religious Ritual and FuneraryPeriod:Unknow-Early MedievalForm:StructureCondition: MovedSite Status:SAM number:LB number: grade:Powenentation:ID ocumentary sourcesHistorical Value:NoneEvidential Value:NoneSignificance:Unknown:ID number:3CILSANT;PEN GAER FACHOCCUPATION SITE,FINDSPOT,ECCL ESIASTICAL ED COLOSURE,DEFEND ED ENCLOSURE,DEFEND ED ENCLOSURE,DEFEND ED ENCLOSURE,DEFEND ED ENCLOSURE,DEFEND ED ENCLOSURE,DEFEND ED ENCLOSURE							
Historical Value: None Aesthetic Value: None Communal Value: None Significance: Locally Important ID number: 2 CILSANT;PEN Y GAER FAWR INSCRIBED STONE HER PRN: 3967 NMR NPRN: NGR: SN26772383 Grid reference taken at centre of site Broadclass: Religious Ritual and Funerary Period: Unknown;Early Medieval Form: Structure Condition: Moved Site Status: SAM number: LB number: grade: Rarity: Not rare Reference: Documentation: Group Value: None Evidential Value: Documentary sources Historical Value: None Significance: Unknown ID number: 3 CILSANT;PEN GAER FACH OCCUPATION SITE,FINDSPOT,ECCL ESIASTICAL ESIASTICAL Bignificance: Unknown Site Status: Site Status: ED ENCLOSURE ID number: 3 CILSANT;PEN GAER FACH OCCUPATION SITE,FINDSPOT,ECCL ESIASTICAL ED ENCLOSURE ID number: 3969 NMR NPRN: Marce Facon Contestatatatatatatatatatatatatatatatatatat	Group Value	: None					
Aesthetic Value:NoneCommunal Value:NoneSignificane::Locally ImportantID number:2CILSANT.PEN Y GAER FAWRID number: 3967 NMR NPRN:NGR: 3967 NMR NPRN:NGR:SN2677233Grid reference taken at centre of site $Broadclass:$ Reference: $Broadclass:$ Refigious Ritual and FuneraryPeriod:Unknow:-Early MedievalForm:Structure:Site Status:SAM number:Marce:IB number:Reference:Booumentation:Group Value:NoneBroid Value:A tradition of a stone at this location was recorded by the RCAM in 1917Aesthetic Value:NoneSignificance:UnknownIbisorical Value:NoneSignificance:UnknownIbisorical Value:NoneSignificance:UnknownIbisorical Value:NoneSignificance:UnknownIbisorical Value:NoneSignificance:UnknownIbisorical Value:NoneSignificance:UnknownIbisorical Value:NoneSignificance:UnknownIbisorical Value:NoneSignificance:UnknownIbisorical Value:Significance:Ibisorical Value:Significance:Ibisorical Value:NoneSignificance:UnknownIbisorical Value:Significance:Ibisorical Value:Significance:Ibisori	Evidential Vo	1	orted in the 1980s. Docum	entary evidence only.			
Communal Value:NoneSignificance:Cucally ImportantID number:2CILSANT;PEN Y GAER FAWRINSCRIBED STONEHER PRN:3967 NMR NPRN:NGR:SN26772383Grid reference taken at centre of site Broadclass:Religious Ritual and FuneraryPeriod:Unknown:Early MedievalBroadclass:Religious Ritual and FuneraryPeriod:Unknown:Early MedievalMoredStructureCondition:MovedSite Status:SAM number:LB number:grade:Rarity:Not rareEarlyInterest of siteReference:Documentation:Interest of siteSite Status:Group Value:NoneNoneEvidential Value:NoneIstorical Value:NoneGroumunal Value:NoneJD number:3CILSANT;PEN GAER FACHOCCUPATION SITE,FINDSPOT,ECCL ESIASTICAL ENCLOSURE,DEFEND DE DENCLOSUREHER PRN:3969 NMR NPRN:NORENGR:SN2681238Grid reference taken at centre of site	Historical Va	alue: None					
Significance: Locally Important INSCRIBED STONE ID number: 2 CILSANT, PEN Y GAER FAWR INSCRIBED STONE HER PRN: 3967 MR NPRN: INSCRIBED STONE NGR: SN2677-300000000000000000000000000000000000	Aesthetic Val	lue: None					
ID number: 2 CILSANT;PEN Y GAER FAWR INSCRIBED STONE HER PRN: 3967 NMR NPRN: NGR: SN26772383 Grid reference taken at centre of site Broadclass: Religious Ritual and Funerary Period: Unknown;Early Medieval Form: Structure Condition: Moved Site Status: SAM number: LB number: grade: Rarity: Not rare Reference: Jocumentation: grade: Group Value: None Surveture: A tradition of a stone at this location was recorded by the RCAM in 1917 Aesthetic Value: None Significance: Unknown ID number: 3 CILSANT;PEN GAER FACH OCCUPATION SITE,FINDSPOT,ECCL ESIASTICAL ENCLOSURE,DEFEND LED ENCLOSURE HER PRN: 3:99 NMR NPRN: NOT MGR: SN26812384 Grid reference taken at centre of site	Communal V	Value: None					
HER PRN: 3967 NMR NPRN: NGR: SN26772383 Grid reference taken at centre of site Broadclass: Religious Rituul and Funerary Period: Unknow: Religious Rituul and Funerary Period: Unknow: Moved Form: Structur Condition: Moved Site Status: Not rare Is number: grade: Reference: None Structur None Group Value: None None Structur Assthetic Value: None None Structur Structur Group Value: None None Structur	Significance:	Locally I	mportant				
HER PRN: 3967 NMR NPRN: NGR: SN26772383 Grid reference taken at centre of site Broadclass: Religious Rituul and Funerary Period: Unknow: Religious Rituul and Funerary Period: Unknow: Moved Form: Structur Condition: Moved Site Status: Not rare Is number: grade: Reference: None Structur None Group Value: None None Structur Assthetic Value: None None Structur Structur Group Value: None None Structur							
NGR: SN2672383 Grid reference taken at centre of site Broadcass: Religious Rituut and Funerary Period: UNANUE Religious Rituut and Funerary Form: Structur Condition: Moved Site Status: Structur Religious Rituut and Funerary grade: Site Status: Not are Is number: grade: Rarity: Not are Structur grade: Documentation: Structur Structur Structur Group Value: None Structur Structur Asthetic Value: Occumentary sources Structur Structur Asthetic Value: None Structur Structur Communal Value: None Structur Structur Significance: Unknown Structur Structur Structur Structur Structur Structur Structur Structur Structur Structur Reference: Unknown Structur Structur Structur Structur Structur Structur Structur Structur <th>ID number:</th> <th>2 CII</th> <th>LSANT;PEN Y GAER FA</th> <th>AWR INSCH</th> <th>RIBED STONE</th>	ID number:	2 CII	LSANT;PEN Y GAER FA	AWR INSCH	RIBED STONE		
Period: Period: Nation: Struct: 	HER PRN:	3967 NMR	NPRN:				
Period: Unknow=Early Medieval Form: Structure Site Status: SAM number: LB number: grade: Site Status: Not rare grade: grade: Rarity: Not rare grade: grade: Reference: Not rare grade: grade: Documentation: None structure: None Evidential Value: None None structure: None Aesthetic Value: None None structure: None Isignificance: Unknown None structure: Structure: </th <th>NGR:</th> <th>SN26772383 C</th> <th>rid reference taken at cer</th> <th>tre of site</th> <th></th>	NGR:	SN26772383 C	rid reference taken at cer	tre of site			
Form:StructureCondition:MovedSite Status:SAM number:IB number:grade:Rarity:Not rareReference:SameDocumentation:SameGroup Value:NoneEvidential Value:Documentary sourcesHistorical Value:Occumentary sourcesHistorical Value:NoneCommunal Value:NoneSignificance:UnknownID number:SSignificance:CILSANT;PEN GAER FACHMER PRN:SN26812381Grid reference taken at centre of site				Religious Ritual and Fu	nerary		
Site Status:SAM number:LB number:grade:Rarity:Not rareReference:Ite Status:Not rareDocumentation:Ite Status:NoneGroup Value:NoneIte Status:Bristorical Value:Occumentary sourcesHistorical Value:A tradition of a stone at this location was recorded by the RCAM in 1917Aesthetic Value:NoneCommunal Value:NoneSignificance:UnknownID number:SCILSANT;PEN GAER FACHOCCUPATION SITE,FINDSPOT,ECCL ESIASTICAL ENCLOSURE,DEFEND ED ENCLOSUREHER PRN:SN268/JEXENGrid reference taken at centre of site		•					
Rarity:Not rareRarity:Not rareReference:		Structure					
Reference: Documentation: Group Value: None Evidential Value: Documentary sources Historical Value: A tradition of a stone at this location was recorded by the RCAM in 1917 Aesthetic Value: None Communal Value: None Significance: Unknown ID number: 3 CILSANT;PEN GAER FACH OCCUPATION SITE,FINDSPOT,ECCL ESIASTICAL ENCLOSURE,DEFEND ED ENCLOSURE ENCLOSURE,DEFEND ED ENCLOSURE HER PRN: 3969 NMR NPRN: NGR: SN26812384 Grid reference taken at centre of site		Not some	SAM number:	LB number:	grade:		
Documentation:Group Value:NoneEvidential Value:Documentary sourcesHistorical Value:A tradition of a stone at this location was recorded by the RCAM in 1917Aesthetic Value:NoneCommunal Value:NoneSignificance:UnknownID number:SClLSANT;PEN GAER FACHOCCUPATION SITE,FINDSPOT,ECCL ESIASTICAL ENCLOSURE,DEFEND DE NCLOSUREHER PRN:SN261/2381Grid reference taken at centre of stie		not rare					
Group Value:NoneEvidential Value:Documentary sourcesHistorical Value:A tradition of a stone at this location was recorded by the RCAM in 1917Aesthetic Value:NoneCommunal Value:NoneSignificance:UnknownID number:3CILSANT;PEN GAER FACHOCCUPATION SITE,FINDSPOT,ECCL ESIASTICAL ENCLOSURE,DEFEND ED ENCLOSUREHER PRN:39:9 VMR NPRN:NGR:SN26812384Grid reference taken at centre of site	•						
Evidential Value:Documentary sourcesHistorical Value:A tradition of a stone at this location was recorded by the RCAM in 1917Aesthetic Value:NoneCommunal Value:NoneSignificance:UnknownID number:3CILSANT;PEN GAER FACHOCCUPATION SITE,FINDSPOT,ECCL ESIASTICAL ENCLOSURE,DEFEND DE DENCLOSUREHER PRN:3969 VMR NPRN:NGR:SN26812384							
Historical Value:A tradition of a stone at this location was recorded by the RCAM in 1917Aesthetic Value:NoneCommunal Value:NoneSignificance:UnknownID number:3CILSANT;PEN GAER FACHOCCUPATION SITE,FINDSPOT,ECCL ESIASTICAL ENCLOSURE,DEFEND D ENCLOSUREHER PRN:3969 VMR NPRN:NGR:SN26812381Grid reference taken at centre of site	-						
Aesthetic Value:NoneCommunal Value:NoneSignificance:UnknownID number:3CILSANT;PEN GAER FACHOCCUPATION SITE,FINDSPOT,ECCL ESIASTICAL ENCLOSURE,DEFEND ED ENCLOSUREHER PRN:3969 NMR NPRN:NGR:SN26812384Grid reference taken at centre of site			-				
Communal Value:NoneSignificance:UnknownID number:3CILSANT;PEN GAER FACHOCCUPATION SITE,FINDSPOT,ECCL ESIASTICAL ENCLOSURE,DEFEND ED ENCLOSUREHER PRN:3969 VMENT:NGR:SN2681 238Grid reference taken at centre of site							
Significance:UnknownID number:3CILSANT;PEN GAER FACHOCCUPATION SITE,FINDSPOT,ECCL ESIASTICAL ENCLOSURE,DEFEND ED ENCLOSUREHER PRN:3969 JMT NPRN:NGR:SN26812384Grid reference taken at centre of site							
ID number: 3 CILSANT;PEN GAER FACH OCCUPATION SITE,FINDSPOT,ECCL ESIASTICAL ENCLOSURE,DEFEND HER PRN: 3969 NMR NPRN: ED ENCLOSURE NGR: SN26812384 Grid reference taken at centre of site							
HER PRN:3969 NMR NPRN:SITE, FINDSPOT, ECCL ESIASTICAL ENCLOSURE, DEFEND ED ENCLOSURENGR:SN26812384Grid reference taken at centre of site	Significance:	: Unknown	1				
HER PRN:3969 NMR NPRN:NGR:SN26812384Grid reference taken at centre of site	ID number:	3 CII	.SANT;PEN GAER FAC	SITE,I ESIAS ENCL	FINDSPOT,ECCL STICAL OSURE,DEFEND		
	HER PRN:	2060 NMD					
Broadclass: Domestic;Defence;Religious Ritual and		5909 ININIK .					
	NGR:			tre of site			



	Earthwor		var, Darry r	Medieval;Mediev Condition:	Near Dest	round	
Site Status:	Latuwoi	к		SAM number:		LB number:	grade:
Rarity:		Not ra	re	SAM number.		LD number.	gruue.
Reference:		110114	ite				
Documentation	.						
Group Value:	ι.	None					
-			1 1 .1	1			
Evidential Val			led earthwo				
Historical Valı			oned in arch	naeological sour	ces		
Aesthetic Valu		None					
Communal Va	iue:	None	11 T				
Significance:		Regio	nally Impor	tant			
ID	4						NCDODM
ID number:	4		CILSANT			RK	N,CROPM
HER PRN:	397	70 NM	IR NPRN:			KK	
NGR:	SN26752	2370	Grid refei	ence taken at ce	ntre of site		
				Broadclass:	Unassigne	d,Monument <by]<="" td=""><td>Form></td></by>	Form>
Period:	Unknowi	1			U	•	
Form:	Cropmar	k		Condition:	Not Know	'n	
Site Status:				SAM number:		LB number:	grade.
Rarity:		Comn	non				
Reference:							
Documentation	n:						
Group Value:		None					
Evidential Val	ue:	Seen of	on aerial pho	otographs			
Historical Valı	ie:	None					
Aesthetic Valu	e:	None					
Communal Va	lue:	None					
Significance:		Minor	Importance	2			
ID number:	5		KILSANT;	CILSANT		FINDSPOT	
HER PRN:	397	71 NM	IR NPRN:				
NGR:	SN26552	.393	Grid refe	ence taken at ce Broadclass:	ntre of site Object		
Period:	Bronze A	lge			J .		
	Finds			Condition:	Moved		
				SAM number:		LB number:	grade.
Form:		Not co	ommon				
Form: Site Status:		Not co	ommon				



Evidential Value:	Findspot of an axehead somewhere on Cilsant farm in the mid-20th century
Historical Value:	Mentioned in archaeological sources
Aesthetic Value:	None
Communal Value:	None
Significance:	Regionally Important

ID number:	6	PEN Y GR	AIG		FINDSPOT	
HER PRN:	397	5 NMR NPRN:				
NGR:	SN284242	2 Grid refe	erence taken at ce	ntre of site		
			Broadclass:	Object		
Period:	Roman;Ir	on Age				
Form:	Finds		Condition:	Moved		
Site Status:			SAM number:		LB number:	grade:
Rarity:		Common				
Reference:						
Documentati	on:					
Group Value	•	None				
Evidential Vo	alue:	Find reported in	the 1980s. Docur	nentary evi	dence only.	
Historical Va	alue:	None				
Aesthetic Val	lue:	None				
Communal V	alue:	None				
Significance:	·	Locally Importar	nt			
ID number:	7	EGLWYS	DONNEN		CHAPEL?	
HER PRN:	508	3 NMR NPRN:	471781			
NGR:	SN27982	Grid refe	erence taken at ce	ntre of site		
			Broadclass:	Unassigne	ed	
Period:	Medieval	,		-		
Form:	Placenam	e Evidence	Condition:	Not Know	vn	
Site Status:			SAM number:		LB number:	grade:
Rarity:		Common				
Reference:						
Documentati	on:					
Group Value	:	None				
Evidential Vo	alue:	Place name evide	ence only, likely	misinterpre	tation of name	
Historical Va	alue:	Discussed in RC	AHM's Carmarth	enshire Inv	ventory in 1917	

 Significance:
 Minor Importance

 ID number:
 8
 GARREG WEN
 STANDING STONE?

 HER PRN:
 8059
 NMR NPRN:

 NGR:
 SN258227
 Grid reference taken at centre of site

Aesthetic Value:

Communal Value:

None

None



			Broadclass:	Religious H	Ritual and Funerary	
Period:	Bronze A	-				
Form:	Oral Evic	dence	Condition:	Destroyed		
Site Status:			SAM number:		LB number:	grade:
Rarity:		Common				
Reference:						
Documentatio	on:					
Group Value:	•	None				
Evidential Va	lue:	Stone stood here i	into mid-20th cer	ntury		
Historical Va	lue:	None				
Aesthetic Val	ue:	None				
Communal V	alue:	None				
Significance:		Unknown				
ID number:	9) PANTYRH	EDIN		ROUND BAR	ROW?
HER PRN:	-	45 <i>NMR NPRN:</i>			ROUND DAK	KOW:
NGR:	SN28252	2314 Grid refer	ence taken at cer		Ditual and European	
Period:	Bronze A	Age?	Broadclass:	Religious r	Ritual and Funerary	
Form:	Earthwor	-	Condition:	Destroyed		
Site Status:			SAM number:	•	LB number:	grade:
Rarity:		Common				
Reference:						
Documentatio	on:					
Group Value:		None				
Evidential Va	lue:	Local informant,	the existence of a	a cairn was i	never verified in the f	ïeld
Historical Va	lue:	Mentioned in DA	T's Prehistoric F	unerary & R	Ritual Survey	
Aesthetic Val	ue:	None				
Communal V	alue:	None				
Significance:		Unknown				
ID number:	10) CAERLLE(ON		FIELD SYSTEM,ENG ?	CLOSURE
HER PRN:	1431	16 NMR NPRN:				
NGR:	SN26122	23 Grid refer	ence taken at cer	ntre of site		
			Broadclass:	Agriculture	e and Subsistence	
Period:	Unknown					
Form:	Cropmar	'k	Condition:	Damaged		
Site Status:			SAM number:		LB number:	grade:
Rarity:		Not rare				
Reference:						
D						

Documentation:



Group Value:	Unknown
Evidential Value:	Possible features seen on aerial photographs
Historical Value:	None
Aesthetic Value:	None
Communal Value:	None
Significance:	Unknown

ID number:	11	GELLIWEN	CORN	MILL		
HER PRN:	15103 NM	AR NPRN:				
NGR:	SN27402388	Grid reference taken at	centre of site			
		Broadclass:	Industrial			
Period:	Post Medieval					
Form:	Building	Condition:	Converted			
Site Status:		SAM numbe	r: LB number:	grade:		
Rarity:	Not ra	are				
Reference:						
Documentati	on:					
<i>Group Value:</i> Part of the small hamlet of Gelliwen, the mill house stands alongside						
Evidential Vo	alue: Standi	ing building, converted in	to a dwelling.			
Historical Va	<i>ulue:</i> None					
Aesthetic Va	lue: None					
Communal V	Value: None					
Significance.	: Locall	ly Important				
ID number:	12	FFYNNON-LAS	WELL?			
ID number: HER PRN:	12 15109 <i>NM</i>		WELL?			
	15109 NM					
HER PRN:	15109 NM	AR NPRN:				
HER PRN:	15109 NM	<i>IR NPRN:</i> Grid reference taken at <i>Broadclass:</i>	centre of site			
HER PRN: NGR:	15109 <i>NM</i> SN2671323215	AR NPRN: Grid reference taken at Broadclass: lence Condition:	centre of site Water Supply and Draina Not Known			
HER PRN: NGR: Period: Form: Site Status:	15109 <i>NM</i> SN2671323215 Post Medieval?	<i>AR NPRN:</i> Grid reference taken at <i>Broadclass:</i>	centre of site Water Supply and Draina Not Known			
HER PRN: NGR: Period: Form:	15109 <i>NM</i> SN2671323215 Post Medieval?	AR NPRN: Grid reference taken at Broadclass: dence Condition: SAM numbe	centre of site Water Supply and Draina Not Known	ge		
HER PRN: NGR: Period: Form: Site Status:	15109 <i>NM</i> SN2671323215 Post Medieval? Placename Evid	AR NPRN: Grid reference taken at Broadclass: dence Condition: SAM numbe	centre of site Water Supply and Draina Not Known	ge		
HER PRN: NGR: Period: Form: Site Status: Rarity:	15109 <i>NM</i> SN2671323215 Post Medieval? Placename Evid Comm	AR NPRN: Grid reference taken at Broadclass: dence Condition: SAM numbe	centre of site Water Supply and Draina Not Known	ge		
HER PRN: NGR: Period: Form: Site Status: Rarity: Reference:	15109 NM SN2671323215 Post Medieval? Placename Evid Comm	AR NPRN: Grid reference taken at Broadclass: dence Condition: SAM number non	centre of site Water Supply and Draina Not Known	ge		
HER PRN: NGR: Period: Form: Site Status: Rarity: Reference: Documentati	15109 NM SN2671323215 Post Medieval? Placename Evid Comm fon: : None	AR NPRN: Grid reference taken at Broadclass: dence Condition: SAM number non	centre of site Water Supply and Draina Not Known	ge		
HER PRN: NGR: Period: Form: Site Status: Rarity: Reference: Documentati Group Value	15109 NM SN2671323215 Post Medieval? Placename Evid Comm fon: :: None alue: Placer	AR NPRN: Grid reference taken at Broadclass: dence Condition: SAM numbe non	centre of site Water Supply and Draina Not Known	ge		
HER PRN: NGR: Period: Form: Site Status: Rarity: Reference: Documentati Group Value Evidential Va	15109 NM SN2671323215 Post Medieval? Placename Evid Comm fon: : None alue: Placer nlue: None	AR NPRN: Grid reference taken at Broadclass: dence Condition: SAM number non	centre of site Water Supply and Draina Not Known	ge		
HER PRN: NGR: Period: Form: Site Status: Rarity: Reference: Documentati Group Value Evidential Va Historical Va	15109 NM SN2671323215 Post Medieval? Placename Evid Comm fon: :: None alue: Placen nlue: None lue: None	AR NPRN: Grid reference taken at Broadclass: dence Condition: SAM number non	centre of site Water Supply and Draina Not Known	ge		



		0.				
ID number:	13	LODGE			LODGE	
HER PRN:	15110 <i>N</i>	NMR NPRN:				
NGR:	SN25822254	Grid refe	rence taken at ce	ntre of site		
			Broadclass:	Domestic		
Period:	Post Medieva	l		T		
Form: Site Status:	Building		Condition: SAM number:	Intact	I D www.how.	anada
Sue Status: Rarity:	Cor	nmon	SAM number:		LB number:	grade:
Reference:	COI	minon				
Documentati	0 n •					
Group Value		sibly a lodge l	built for Brynba	nc Farm		
Evidential Va			g, still occupied	ie i ann.		
Historical Va			, sun occupicu			
Aesthetic Val						
Communal V						
Significance:	Loc	ally Importan	t			
		•				
ID number:	14	WAUN			COTTAGE	
HER PRN:	22868 N	NMR NPRN:				
	G) 10 50 10 00 0	20 Cridrofo	namaa talaan at aa	ntur of oite		
NGR:	SN258182262	20 Grid refe	rence taken at ce	ntre of site		
NGR:	SN258182262	20 Ghu lele	Broadclass:	Domestic		
NGR: Period:	SN258182262 Post Medieva					
Period: Form:			Broadclass: Condition:	Domestic Destroyed		
Period: Form: Site Status:	Post Medieva Building	1	Broadclass:	Domestic Destroyed	LB number:	grade:
Period: Form: Site Status: Rarity:	Post Medieva Building		Broadclass: Condition:	Domestic Destroyed		grade:
Period: Form: Site Status: Rarity: Reference:	Post Medieva Building Cor	1	Broadclass: Condition:	Domestic Destroyed		grade:
Period: Form: Site Status: Rarity: Reference: Documentation	Post Medieva Building Cor	ıl nmon	Broadclass: Condition:	Domestic Destroyed		grade:
Period: Form: Site Status: Rarity: Reference: Documentation Group Value	Post Medieva Building Cor on: : Nor	ıl nmon ne	Broadclass: Condition: SAM number:	Domestic Destroyed		grade:
Period: Form: Site Status: Rarity: Reference: Documentation Group Value Evidential Vo	Post Medieva Building Cor on: : Nor alue: His	ıl nmon ne toric mapping	Broadclass: Condition:	Domestic Destroyed		grade:
Period: Form: Site Status: Rarity: Reference: Documentation Group Value Evidential Va Historical Va	Post Medieva Building Cor on: : Nor alue: His	ıl nmon ne toric mapping ne	Broadclass: Condition: SAM number:	Domestic Destroyed		grade:
Period: Form: Site Status: Rarity: Reference: Documentation Group Value Evidential Voc Historical Voc Aesthetic Val	Post Medieva Building Cor on: : Nor alue: His alue: Nor bue: Nor	ll mmon ne toric mapping ne ne	Broadclass: Condition: SAM number:	Domestic Destroyed		grade:
Period: Form: Site Status: Rarity: Reference: Documentation Group Value Evidential Van Historical Van Aesthetic Van Communal V	Post Medieva Building Cor on: : Nor due: His due: Nor due: Nor due: Nor due: Nor	nmon ne toric mapping ne ne ne	Broadclass: Condition: SAM number: evidence only	Domestic Destroyed		grade:
Period: Form: Site Status: Rarity: Reference: Documentation Group Value Evidential Voc Historical Voc Aesthetic Val	Post Medieva Building Cor on: : Nor due: His due: Nor due: Nor due: Nor due: Nor	ll mmon ne toric mapping ne ne	Broadclass: Condition: SAM number: evidence only	Domestic Destroyed		grade:
Period: Form: Site Status: Rarity: Reference: Documentation Group Value Evidential Van Historical Van Aesthetic Van Communal V	Post Medieva Building Cor on: : Nor due: His due: Nor due: Nor due: Nor due: Nor	nmon ne toric mapping ne ne ne	Broadclass: Condition: SAM number: evidence only	Domestic Destroyed		grade:
Period: Form: Site Status: Rarity: Reference: Documentation Group Value Evidential Van Historical Van Aesthetic Van Communal V Significance:	Post Medieva Building Cor on: : Non alue: His alue: Non alue: Non alue: Non alue: Non alue: Non	nmon ne toric mapping ne ne cally Importan	Broadclass: Condition: SAM number: evidence only	Domestic Destroyed	LB number:	grade:
Period: Form: Site Status: Rarity: Reference: Documentation Group Value Evidential Van Historical Van Aesthetic Van Communal V	Post Medieva Building Cor on: : Nor due: His due: Nor due: Nor	nmon ne toric mapping ne ne ne	Broadclass: Condition: SAM number: evidence only	Domestic Destroyed		grade:
Period: Form: Site Status: Rarity: Reference: Documentation Group Value Evidential Voc Historical Van Aesthetic Van Communal V Significance: ID number: HER PRN:	Post Medieva Building Cor on: : Nor alue: His alue: Nor bue: Nor Calue: Nor Loc 15 22869 M	ll mmon ne toric mapping ne ne cally Importan CWM	Broadclass: Condition: SAM number: evidence only	Domestic	LB number:	grade:
Period: Form: Site Status: Rarity: Reference: Documentation Group Value Evidential Voc Historical Van Aesthetic Van Communal V Significance: ID number:	Post Medieva Building Cor on: : Nor due: His due: Nor due: Nor	ll mmon ne toric mapping ne ne cally Importan CWM	Broadclass: Condition: SAM number: evidence only	Domestic	LB number:	grade:

Near Destroyed

LB number:

grade:

Condition:

SAM number:

Form:

Rarity:

Site Status:

Reference:

Building

Common



Documentation:	
Group Value:	None
Evidential Value:	Shown on historic mapping, the cottage is now hidden in a wooded area
Historical Value:	None
Aesthetic Value:	None
Communal Value:	None
Significance:	Locally Important

ID number:	16	GELLIWEN	Ν		WOOLLEN N	MILL
HER PRN:	22880	0 NMR NPRN:				
NGR:	SN273823	393 Grid refer	ence taken at ce	entre of site		
			Broadclass:	Industrial		
Period:	Post Medie	eval				
Form:	Building		Condition:	Converted		
Site Status:			SAM number:		LB number:	grade:
Rarity:	1	Not rare				
Reference:						
Documentatio	on:					
Group Value	: I	Part of the small h	namlet of Gelliw	ven		
Evidential Va	ulue: I	Former mill build	ing now used as	a dwelling		
Historical Va	lue: 1	None				
Aesthetic Val	ue: 1	None				
Communal V	<i>alue:</i> 1	None				
Significance:	I	Locally Important	t			

ID number:	17	BWLCHGW	WYNT	FARMHOUSE	
HER PRN:	2493	31 NMR NPRN:			
NGR:	SN276522	267 Grid refer	rence taken at ce	entre of site	
			Broadclass:	Agriculture and Subsistence; Domestic	;
Period:	Post Medi	ieval			
Form:	Building		Condition:	Intact	
Site Status:			SAM number:	: LB number: grad	de:
Rarity:		Common			
Reference:					
Documentati	on:				
Group Value	:	None			
Evidential Va	lue:	Standing building	, outbuildings co	converted for domestic use	
Historical Va	lue:	Described by Fran	ncis Jones in his	s "Historic Homes of Carmarthenshire"	
Aesthetic Val	ue:	None			
Communal V	alue:	None			
Significance:		Locally Important	t		



Bwlchgwynt, Meidrim,	Carmarthenshire,	Historic Environment Appraisal
----------------------	------------------	--------------------------------

ID number:	18	G	GILFACH	Y BLAWD		DWELLING	
HER PRN:	25043	3 <i>NM</i>	R NPRN:				
NGR:	SN258523	332	Grid refer	ence taken at co	entre of site		
				Broadclass:	Domestic		
Period:	Post Medi	eval					
Form:	Building			Condition:	Intact		
Site Status:				SAM number.	·	LB number:	grade:
Rarity:		Commo	on				
Reference:							
Documentati	on:						
Group Value	:	None					
Evidential Va	alue:	Occupi	ed dwellin	g			
Historical Va	lue:	Describ	oed by Frai	ncis Jones in his	s 'Historic H	omes of Carmarthensh	ire'
Aesthetic Val	ue:	None					
Communal V	alue:	None					
Significance:		Locally	/ Important	t			

ID number:	19		PANT-Y-C	OED		BUILDING	
HER PRN:	4540	00 N	MR NPRN:				
NGR:	SN26672	349	Grid refe	rence taken at ce	ntre of site		
				Broadclass:	Domestic		
Period:	Post Med	ieval					
Form:	Building			Condition:	Damaged		
Site Status:				SAM number:		LB number:	grade:
Rarity:		Com	mon				
Reference:							
Documentati	on:						
Group Value	:	None	e				
Evidential Vo	alue:	Histo	oric mapping				
Historical Va	lue:	None					
Aesthetic Val	lue:	None	e				
Communal V	alue:	None	2				
Significance:	,	Loca	lly Importan	t			
ID number:	20		CWM-TW	CWR		BUILDING	
HER PRN:	4540	01 N	MR NPRN:				
NGR:	SN26612	330	Grid refe	rence taken at ce	ntre of site		
				Broadclass:	Domestic		
Period:	Post Med	ieval					
Form:	Building			Condition:	Damaged		
Site Status:				SAM number:		LB number:	grade:
Rarity:		Com	mon				
Reference:							



Documentation:	
Group Value:	None
Evidential Value:	Historic mapping
Historical Value:	None
Aesthetic Value:	None
Communal Value:	None
Significance:	Locally Important

ID number:	21	(CILSANT			COUNT	RY HOUSE
HER PRN:	4711	13 <i>NM</i>	R NPRN:				
NGR:	SN26577	23911	Grid refe	rence taken at ce	ntre of site		
				Broadclass:	Domestic		
Period:	Post Med	lieval					
Form:	Building			Condition:	Intact		
Site Status:	Listed	Buildin	ng	SAM number:		LB number:	25467
grade:	II						
Rarity:		Comm	ion				
Reference:							
Documentati	on:						
Group Value	:	Dwelli	ing in the h	istoric Cilsant fa	rmstead		
Evidential Va	alue:	Standi	ng building	g, in use			
Historical Va	lue:	Mentio	oned in hist	orical sources			
Aesthetic Val	lue:	Cilsan	t was ment	ioned in the poet	ry of Lewys	s Glyn Cothi	
Communal V	alue:	None					
Significance:		Nation	ally Impor	tant			
ID number:	22	(CILSANT			TRACK	WAY
ID number: HER PRN:			CILSANT I R NPRN:			TRACK	WAY
		4 <i>NM</i>	IR NPRN:	rence taken at ce	ntre of site	TRACK	WAY
HER PRN:	4711	4 <i>NM</i>	IR NPRN:	rence taken at ce Broadclass:	ntre of site Transport	TRACK	WAY
HER PRN:	4711 SN26332 Post Med	14 <i>NM</i> 2403 lieval	IR NPRN:	Broadclass:	Transport		WAY
HER PRN: NGR: Period: Form:	4711 SN26332	14 <i>NM</i> 2403 lieval	IR NPRN:	Broadclass: Condition:	Transport Near Intac	t	
HER PRN: NGR: Period: Form: Site Status:	4711 SN26332 Post Med	4 <i>NM</i> 403 lieval k	IR NPRN: Grid refe	Broadclass:	Transport Near Intac		WAY grade:
HER PRN: NGR: Period: Form: Site Status: Rarity:	4711 SN26332 Post Med	14 <i>NM</i> 2403 lieval	IR NPRN: Grid refe	Broadclass: Condition:	Transport Near Intac	t	
HER PRN: NGR: Period: Form: Site Status:	4711 SN26332 Post Med	4 <i>NM</i> 403 lieval k	IR NPRN: Grid refe	Broadclass: Condition:	Transport Near Intac	t	
HER PRN: NGR: Period: Form: Site Status: Rarity: Reference: Documentation	4711 SN26332 Post Med Earthwor	4 <i>NM</i> 403 lieval k	IR NPRN: Grid refe	Broadclass: Condition:	Transport Near Intac	t	
HER PRN: NGR: Period: Form: Site Status: Rarity: Reference:	4711 SN26332 Post Med Earthwor	14 <i>NM</i> 403 lieval k Comm	IR NPRN: Grid refe	Broadclass: Condition:	Transport Near Intac	t LB number:	
HER PRN: NGR: Period: Form: Site Status: Rarity: Reference: Documentation	4711 SN26332 Post Med Earthwor	4 <i>NM</i> 403 lieval k Comm Associ	IR NPRN: Grid refe non	Broadclass: Condition: SAM number:	Transport Near Intac ment at Cils	t LB number: sant	
HER PRN: NGR: Period: Form: Site Status: Rarity: Reference: Documentation Group Value	4711 SN26332 Post Med Earthwor	4 <i>NM</i> 403 lieval k Comm Associ	IR NPRN: Grid refe non	Broadclass: Condition: SAM number: he historic settle	Transport Near Intac ment at Cils	t LB number: sant	
HER PRN: NGR: Period: Form: Site Status: Rarity: Reference: Documentatia Group Value Evidential Vo	4711 SN26332 Post Med Earthwor on: : ulue:	4 <i>NM</i> 403 lieval k Comm Associ Tracky	IR NPRN: Grid refe non	Broadclass: Condition: SAM number: he historic settle	Transport Near Intac ment at Cils	t LB number: sant	
HER PRN: NGR: Period: Form: Site Status: Rarity: Reference: Documentation Group Values Evidential Values Historical Values	4711 SN26332 Post Med Earthwor on: : ulue: ulue: ulue: ulue:	4 <i>NM</i> 403 lieval k Comm Associ Tracky None	IR NPRN: Grid refe non	Broadclass: Condition: SAM number: he historic settle	Transport Near Intac ment at Cils	t LB number: sant	
HER PRN: NGR: Period: Form: Site Status: Rarity: Reference: Documentatia Group Value Evidential Va Historical Va Aesthetic Val	4711 SN26332 Post Med Earthwor on: : due: due: due: /alue: /alue:	4 <i>NM</i> 403 lieval k Comm Associ Tracky None None None	IR NPRN: Grid refe non	Broadclass: Condition: SAM number: he historic settle on 19th century	Transport Near Intac ment at Cils	t LB number: sant	



ID number:	23	CILSANT			QUARR	Y
HER PRN:	4711	5 NMR NPRN:				
NGR:	SN27072	.389 Grid refe	rence taken at ce	entre of site		
			Broadclass:	Industrial		
Period:	Post Med	ieval				
Form:	Earthwor	k	Condition:	Damaged		
Site Status:			SAM number:		LB number:	grade:
Rarity:		Common				
Reference:						
Documentati	on:					
Group Value	:	None				
Evidential Va	lue:	Disused quarry ne	ow in a wooded	area		
Historical Va	lue:	None				
Aesthetic Val	ue:	None				
Communal V	alue:	None				
Significance:	,	Minor Importance	e			
ID number:	24	CILSANT			COMBIN	NATION
					FARM B	BUILDING
HER PRN:	4712	21 NMR NPRN:				
NGR:	SN26490	23889 Grid refe	rence taken at ce	entre of site		
.			Broadclass:	Agricultur	e and Subsistence	ce
Period:	Post Med	lieval		-		ce
Form:	Building		Condition:	Near Intac	t	
Form: Site Status:	Building Listed	ieval Building		Near Intac		ce 25468
Form: Site Status: grade:	Building		Condition:	Near Intac	t	
Form: Site Status: grade: Rarity:	Building Listed	Building	Condition:	Near Intac	t	
Form: Site Status: grade: Rarity: Reference:	Building Listed II	Building	Condition:	Near Intac	t	
Form: Site Status: grade: Rarity:	Building Listed II	Building	Condition: SAM number:	Near Intac	t <i>LB number:</i>	
Form: Site Status: grade: Rarity: Reference: Documentation	Building Listed II on:	Building Common	Condition: SAM number: h the historic Cili	Near Intac	t <i>LB number:</i>	
Form: Site Status: grade: Rarity: Reference: Documentation Group Value:	Building Listed II on: : ulue:	Building Common A building withir Standing building	<i>Condition:</i> <i>SAM number:</i> n the historic Cile g, in use	Near Intac	t <i>LB number:</i>	
Form: Site Status: grade: Rarity: Reference: Documentatia Group Value: Evidential Va	Building Listed II on: : ulue: ulue:	Building Common A building withir	<i>Condition:</i> <i>SAM number:</i> n the historic Cile g, in use	Near Intac	t <i>LB number:</i>	
Form: Site Status: grade: Rarity: Reference: Documentation Group Values Evidential Van Historical Van	Building Listed II on: : ulue: ulue: ulue:	Building Common A building withir Standing building Described by Cac	<i>Condition:</i> <i>SAM number:</i> n the historic Cile g, in use	Near Intac	t <i>LB number:</i>	
Form: Site Status: grade: Rarity: Reference: Documentation Group Values Evidential Van Historical Van Aesthetic Van Communal V	Building Listed II on: : ulue: ulue: ulue: Value: Value:	Building Common A building withir Standing building Described by Cac None	<i>Condition:</i> <i>SAM number:</i> the historic Cile g, in use dw for listing put	Near Intac	t <i>LB number:</i>	
Form: Site Status: grade: Rarity: Reference: Documentation Group Values Evidential Val Historical Val	Building Listed II on: : ulue: ulue: ulue: Value: Value:	Building Common A building withir Standing building Described by Cac None None	<i>Condition:</i> <i>SAM number:</i> the historic Cile g, in use dw for listing put	Near Intac	t <i>LB number:</i>	
Form: Site Status: grade: Rarity: Reference: Documentation Group Values Evidential Van Historical Van Aesthetic Van Communal V	Building Listed II on: : ulue: ulue: ulue: Value: Value:	Building Common A building withir Standing building Described by Cac None None	<i>Condition:</i> <i>SAM number:</i> the historic Cile g, in use dw for listing put	Near Intac	t <i>LB number:</i>	
Form: Site Status: grade: Rarity: Reference: Documentatia Group Values Evidential Va Historical Va Aesthetic Val Communal V Significance:	Building Listed II on: : due: due: fue: Yalue:	Building Common A building within Standing building Described by Cac None None Nationally Impor	<i>Condition:</i> <i>SAM number:</i> the historic Cile g, in use dw for listing put	Near Intac	et <i>LB number:</i> ead	25468
Form: Site Status: grade: Rarity: Reference: Documentation Group Values Evidential Values Historical Values Aesthetic Values Communal V Significance: ID number:	Building Listed II on: : ulue: ulue: fue: fue: falue: 25	Building Common A building withir Standing building Described by Cac None None Nationally Impor	<i>Condition:</i> <i>SAM number:</i> the historic Cile g, in use dw for listing put	Near Intac	t <i>LB number:</i>	25468
Form: Site Status: grade: Rarity: Reference: Documentatia Group Values Evidential Va Historical Va Aesthetic Val Communal V Significance:	Building Listed II on: : due: due: fue: falue: falue: 25 4712	Building Common A building within Standing building Described by Cac None None Nationally Impor	<i>Condition:</i> <i>SAM number:</i> n the historic Cile g, in use dw for listing put	Near Intac sant farmste	et <i>LB number:</i> ead	25468

Broadclass:

Period:

Post Medieval

Agriculture and Subsistence



Form:	Earthwo	ork	Condition:	Near Intac		
Site Status:			SAM number:		LB number:	grade:
Rarity:		Common				
Reference:						
Documentati	on:					
Group Value	:	None				
Evidential Vo	alue:	Disused quarry no	ow in a conifer p	olantation		
Historical Va	alue:	None				
Aesthetic Val	lue:	None				
Communal V	alue:	None				
Significance:	:	Minor Importance	e			
ID number:	26				COTTAGE	
HER PRN:	471	124 NMR NPRN:				
NGR:	SN26132	Grid refer	rence taken at ce	entre of site		
D • 1			Broadclass:	Domestic		
Period: Form:	Post Me Building		Condition:	Noor Dost	oved	
Form: Site Status:	Dunung	5	SAM number:	Near Dest	LB number:	grade:
Rarity:		Common	51111 number.			gruue.
Reference:						
Documentati	on•					
Group Value		None				
Evidential Va		No evidence of a	cottage exists fo	or this site		
Historical Va		None	e constante			
Aesthetic Val		None				
Communal V	alue:	None				
Significance:		Minor Importance	e			
		Ĩ				
ID number:	27				STONE	
HER PRN:	471	125 NMR NPRN:				
NGR:	SN25862	Given Grid reference	rence taken at ce			
D	D M.	11	Broadclass:	Monument	t <by form=""></by>	
Period: Form:	Post Me Structure		Condition:	Near Intac	t	
Site Status:	Structure	C	SAM number:	1.000 111000	LB number:	grade:
Rarity:		Common	512112 111110 011			8
Reference:		-				
Documentati	on:					
Group Value		None				
Evidential Ve			of unknown orig	rin set as a f	eature in a domestic g	arden
Historical Va		None	or unknown ong	, in set as a R	calare in a domestic g	
Aesthetic Va		None				
Acoment Va		TIONE				



Communal V	alue: None			
Significance:	Minor Important	ce		
ID number:	28 CILSANT	, ,	WELL	
HER PRN:	47126 NMR NPRN:	•		
NGR:	SN25912382 Grid refe	erence taken at ce	ntre of site	
		Broadclass:	Water Supply and Drainage	
Period:	Modern			
Form:	Structure	Condition:	Near Intact	
Site Status:		SAM number:	LB number:	grade:
Rarity:	Common			
Reference:				
Documentatio	on:			
Group Value:	None			
Evidential Va	due: Modern concrete	e water tank		
Historical Va	<i>lue:</i> Mentioned in a 7	Fir Gofal report		
Aesthetic Val	ue: None			
Communal V	alue: None			
Significance:	Minor Important	ce		

ID number:	29		CILSANT			STANDING S	TONE?
HER PRN:	4716	4 <i>NM</i>	IR NPRN:				
NGR:	SN26380	23857	Grid refe	rence taken at ce	ntre of site		
				Broadclass:	Unassigned	l	
Period:	Unknown						
Form:	Structure			Condition:	Damaged		
Site Status:				SAM number:		LB number:	grade:
Rarity:		Not ra	re				
Reference:							
Documentati	on:						
Group Value	•	None					
Evidential Vo	alue:	Stone	located in a	a pasture field			
Historical Vo	lue:	None					
Aesthetic Va	lue:	None					
Communal V	alue:	None					
Significance.	:	Unkno	own				
ID number:	30		PENTAIRF	RHIW		COTTAGE	
HER PRN:	6137	6 NM	IR NPRN:				
NGR:	SN27196	24120					
				Broadclass:	Domestic		
Period:	Post Med	eval					
Form:	Building			Condition:	Near Intact		



Site Status:	Listed Buildin	ng SAM number:	LB number:	25470
grade:	II			
Rarity:	Comm	ion		
Reference:				
Documentation	•			
Group Value:	None			
Evidential Valu	e: Standi	ng building, uninhabited and in a	n overgrown plot	
Historical Valu	e: Descri	bed by Cadw for listing purposes	l	
Aesthetic Value	None None			
Communal Val	ue: None			
Significance:	Nation	ally Important		

ID number:	31	ALI	LT CILSANT		COTTAGE	
HER PRN:	99973	3 NMR N	NPRN:			
NGR:	SN271823	693 G	rid reference taken at c	entre of site		
			Broadclass:	Domestic		
Period:	Post Medi	eval				
Form:	Building		Condition:	Near Destro	•	
Site Status:			SAM number	:	LB number:	grade:
Rarity:	(Common				
Reference:						
Documentation	on:					
Group Value	: 1	None				
Evidential Va	due:	Shown on	late 19th century OS	maps but now	lost in a forest plan	itation
Historical Va	lue:	None				
Aesthetic Val	ue:	None				
Communal V	alue:	None				
Significance:]	Locally In	nportant			
ID number:	32	ALI	LT GILFACH Y BLAY	WD	QUARRY	
HER PRN:	99976		NPRN:		-	
NGR:	SN260322		rid reference taken at c	entre of site		
NGR:	SN260322		rid reference taken at c Broadclass:	centre of site Industrial		
NGR: Period:	SN260322 Post Medi	273 G				
		273 G eval				
Period:	Post Medi	273 G eval	Broadclass:	Industrial Disused	LB number:	grade:
Period: Form:	Post Medi Earthwork	273 G eval	Broadclass: Condition:	Industrial Disused	LB number:	grade:
Period: Form: Site Status:	Post Medi Earthwork	273 G	Broadclass: Condition:	Industrial Disused	LB number:	grade:
Period: Form: Site Status: Rarity:	Post Medi Earthwork	273 G	Broadclass: Condition:	Industrial Disused	LB number:	grade:
Period: Form: Site Status: Rarity: Reference:	Post Medi Earthwork	273 G	Broadclass: Condition:	Industrial Disused	LB number:	grade:
Period: Form: Site Status: Rarity: Reference: Documentation	Post Medi Earthwork	273 G eval Common None	Broadclass: Condition:	Industrial Disused		grade:
Period: Form: Site Status: Rarity: Reference: Documentation Group Value	Post Medi Earthwork	273 G eval Common None	Broadclass: Condition: SAM number	Industrial Disused		grade:
Period: Form: Site Status: Rarity: Reference: Documentation Group Values Evidential Values	Post Medi Earthwork	273 G eval Common None Disused n	Broadclass: Condition: SAM number	Industrial Disused		grade:



Communal Value:	None
Significance:	Minor Importance

ID number:		33	GELLIWE	N		BUILDING	
HER PRN:	10.	3970 N	MR NPRN:				
NGR:	SN274	142367	Grid refe	erence taken at ce	entre of site		
	~~			Broadclass:	Unassigne		
Period:	Post N	Iedieval			8		
Form:	Docum	nentary I	Evidence	Condition:	Not Knov	vn	
Site Status:				SAM number:	•	LB number:	grade:
Rarity:		Com	mon				
Reference:							
Documentati	on:						
Group Value	:	None	e				
Evidential Vo	alue:	Shov	vn on histori	c mapping, pres	umably nov	v ruined	
Historical Va	lue:	None	e				
Aesthetic Val	lue:	None	e				
Communal V	alue:	None	e				
Significance:	:	Loca	lly Importan	nt			
ID number:		34	BWLCHG	WYNT		TRACKWAY	Y
HER PRN:		N	MR NPRN:	0			
NGR:	SN278	8792302 [′]	7 Grid refe	erence taken at p	oint along li	inear site	
				Broadclass:	Transport		
Period:	Post N	<i>l</i> edieval					
Form:	Earthv	vork		Condition:	Intact		
Site Status:		_		SAM number:	•	LB number:	grade:
Rarity:		Com	mon				
Reference:							
Documentati	on:						
Group Value	:	None	e				
Evidential Vo	alue:	Histo	oric mapping	g, still in use as a	path and fo	or farm access	
Historical Va	lue:	None	e				
Aesthetic Val	lue:	None	e				
Communal V	alue:	Publ	ic footpath				
Significance:	•	Loca	lly Importar	nt			
ID number:		35	BWLCHG	WYNT		BOUNDARY	(BANK
				0		(EARTHWO	RK)

HER PRN:NMR NPRN:0NGR:SN2760223180Grid reference taken at centre of site



			Broadclass:	Agricultu	re and Subsistence	
Period:	Post Me			T		
Form: Site Status:	Earthwo	ork	Condition: SAM number:	Intact	LB number:	anada
<i>Rarity:</i>		Common	SAM number:		LD number;	grade:
Reference:		Common				
Documentati						
		Dout of the field	avatam on Drulah	www.mtform		
Group Value			system on Bwlchg	•		
Evidential Vo			9th century OS m	aps. Earthv	work bank with hedge	erow.
Historical Vo Aesthetic Val		None				
Communal V		None None				
Significance.						
Significance.	:	Minor Importance	e			
ID number:	36	5 BWLCHG	WYNT		FIELD SYST	FM
HER PRN:	50	NMR NPRN:				
NGR:	SN2770	023190 Grid refe		ntre of site		
1 0A .	5112770	025170 Ond Tele	Broadclass:		re and Subsistence	
Period:	Post Me	dieval		8		
Form:	Complex	x	Condition:	Intact		
Site Status:			SAM number:		LB number:	grade:
Rarity:		Common				
Reference:						
Documentati	on:					
Group Value	:	The field system	of Bwlchgwynt f	arm		
Evidential Vo	alue:	Earthwork field	boundary banks, 1	nostly hed	ged	
Historical Va	lue:	None				
Aesthetic Va		None				
Communal V		None				
Significance.	:	Locally Importan	nt			
ID number:	37				FARMSTEA	D
HER PRN:		NMR NPRN:	0			
NGR:	SN2772	922637 Grid refe	erence taken at ce	ntre of site		
			Broadclass:	Agricultu	re and Subsistence	
Period:	Post Me		Com litions.	Testa at		
Form: Site Status:	Complex	X	Condition: SAM number:	Intact	LB number:	grade:
Sue Status. Rarity:		Common	SAM number.		LD number.	gruue.
Reference:		Common				
Documentati	on•					
Group Value		Includes a farmh	ouse, outbuilding	e and field	system	
Evidential V			-		5,50011	
Evidential Vo	uue:	Farmland is still	being worked			



Historical Value: Aesthetic Value: Communal Value: Significance:		None None	y given by I y Important		his "Histo	orical Homes of Carma	rthenshire"
ID number: 38		CILSANT			FARMSTEAD		
HER PRN:		NMR NPRN:		0			
NGR:	SN26528	323928 Grid reference taken at centre of site					
		Broadclass: Agriculture and Subsistence; Domestic					
Period:	Post Mee	lieval					
Form:	Complex			Condition:	Intact		
Site Status:				SAM number:		LB number:	grade:
Rarity: Common							
Reference:							
Documentation:		Rees, W, 1932, Map of South Wales and the Borders in the 14th century. OS.					
Group Value:		Jones, Francis, 1987, Historic Homes of Carmarthenshire. A range of farm buildings and the dwelling form the core of this working farm					
Evidential Value:		Standing buildings and working farm					
Historical Value:		Described in historical sources					
Aesthetic Value:		Mentioned in the poetry of Lewys Glyn Cothi					
Communal Value:		None					
Significance:		Nationally Important					