

Gladstone's / St Deiniol's Library, Church Lane, Hawarden, Flintshire, CH5 3DF (LBC/001074/23)

June 2024 v1.0



Photographic Building Survey

Project Code: A0488.1

Report no. 0472

Event PRN: 150445





Gladstone's / St Deiniol's Library, Church Lane, Hawarden, Flintshire, CH5 3DF.

June 2024 v1.0

Report no. 0472 / Event PRN: 150445

Photographic Building Survey

Aeon Archaeology Obsidian Offices Chantry Court Chester CH1 4QN

Written by: Josh Dean BA

Checked by: Richard Cooke BA MA MCIfA



Project Code: A0488.1 Date: 05/06/2024

Client: Ainsley Gommon Architects info@aeonarchaeology.co.uk



Gladstone's / St Deiniol's Library, Church Lane, Hawarden, Flintshire, CH5 3DF.

June 2024 v1.0

Copyright Declaration:

Aeon Archaeology grants permission for the material presented within this report to be used by the archives/repository with which it is deposited, in perpetuity, although Aeon Archaeology retains the right to be identified as the author of all project documentation and reports, as specified in the Copyright, Designs and Patents Act 1988 (chapter IV, section 79). The permission will allow the repository to reproduce material, including for use by third parties, with the copyright owner suitably acknowledged.

Disclaimer:

This Report has been prepared solely for the person/party which commissioned it and for the specifically titled project or named part thereof referred to in the Report. The Report should not be relied upon or used for any other project by the commissioning person/party without first obtaining independent verification as to its suitability for such other project, and obtaining the prior written approval of Aeon Archaeology. Aeon Archaeology accepts no responsibility or liability for the consequences of this Report being relied upon or used for any purpose other than the purpose for which it was specifically commissioned. The entitlement to rely upon this Report rests solely with the person/party which commissioned it and does not extend to any other person/party. Aeon Archaeology accepts no responsibility or liability for any use of or reliance upon this Report by any person/party other than the commissioning person/party.



Figures

- Figure 01: Location of Gladstone's Library, Church Lane, Hawarden, Flintshire, CH5 3DF (SJ 31455 65921). Scale 1:20,000 at A4.
- Figure 02: Location of Gladstone's Library, Church Lane, Hawarden, Flintshire, CH5 3DF (SJ 31455 65921). Scale 1:5,000 at A4.
- Figure 03: Location of Gladstone's Library, Church Lane, Hawarden, Flintshire, CH5 3DF (SJ 31455 65921). Scale 1:1,000 at A4.
- Figure 04: Ground floor plan showing location of photographic plates taken in dining room (shown in yellow).

 Gladstone's / St Deiniol's Library, Church Lane, Hawarden, Flintshire, CH5 3DF. Scale 1:500 @ A4.
- **Figure 05:** First floor plan showing location of photographic plates taken (area shown in yellow). Gladstone's / St Deiniol's Library, Church Lane, Hawarden, Flintshire, CH5 3DF. Scale 1:500 @ A4.
- **Figure 06:** Second floor plan showing location of photographic plates taken (area shown in yellow). Gladstone's / St Deiniol's Library, Church Lane, Hawarden, Flintshire, CH5 3DF. Scale 1:500 @ A4.

Plates (2)

- Plate 25: Office 4 ceiling cornice, within Gladstone/St. Deiniol's Library, Hawarden, Flintshire from the southwest- no scale Plate 26: Room 19 ceiling, 2nd Floor, within Gladstone/St. Deiniol's Library, Hawarden, Flintshire - from the southwest - no scale Plate 27: Room 19 ceiling (exposed truss with steel strap), 2nd Floor, within Gladstone/St. Deiniol's Library, Hawarden, Flintshire from the northwest - no scale Plate 28: Cupboard to north of Room 19 ceiling, 2nd Floor, within Gladstone/St. Deiniol's Library, Hawarden, Flintshire - from the north - no scale Plate 29: Room 21 ceiling, 2nd Floor, within Gladstone/St. Deiniol's Library, Hawarden, Flintshire - from the west - no scale Plate 30: Room 22 ceiling, 2nd Floor, within Gladstone/St. Deiniol's Library, Hawarden, Flintshire - from the west - no scale Plate 31: Room 22 ceiling (loft hatch), 2nd Floor, within Gladstone/St. Deiniol's Library, Hawarden, Flintshire - from the south - no scale Plate 32: Room 23 ceiling, 2nd Floor, within Gladstone/St. Deiniol's Library, Hawarden, Flintshire - from the west - no scale Plate 33: Room 23 ensuite ceiling, 2nd Floor, within Gladstone/St. Deiniol's Library, Hawarden, Flintshire - from the south - no scale Plate 34: Room 24 ceiling, 2nd Floor, within Gladstone/St. Deiniol's Library, Hawarden, Flintshire - from the southeast - no scale Plate 35: Room 24 ceiling, 2nd Floor, within Gladstone/St. Deiniol's Library, Hawarden, Flintshire - from the southwest - no scale Plate 36: Room 25 ceiling, 2nd Floor, within Gladstone/St. Deiniol's Library, Hawarden, Flintshire - from the southeast - no scale Plate 37: Corridor (south), 2nd Floor, within Gladstone/St. Deiniol's Library, Hawarden, Flintshire - from the south - no scale Plate 38: Corridor (south), 2nd Floor, within Gladstone/St. Deiniol's Library, Hawarden, Flintshire - from the north - no scale Plate 39: Corridor (centre), 2nd Floor, within Gladstone/St. Deiniol's Library, Hawarden, Flintshire - from the south - no scale Plate 40: Corridor (centre), 2nd Floor, within Gladstone/St. Deiniol's Library, Hawarden, Flintshire - from the north - no scale Plate 41: Corridor (north), 2nd Floor, within Gladstone/St. Deiniol's Library, Hawarden, Flintshire - from the south - no scale Plate 42: Corridor (north), 2nd Floor, within Gladstone/St. Deiniol's Library, Hawarden, Flintshire - from the north - no scale
- Plate 45: Bathroom (24) ceiling, 2nd Floor, within Gladstone/St. Deiniol's Library, Hawarden, Flintshire from the southwest no scale

 Plate 46: Room 27 ceiling, 2nd Floor, within Gladstone/St. Deiniol's Library, Hawarden, Flintshire from the southwest no scale

 Plate 47: Room 26 ceiling, 2nd Floor, within Gladstone/St. Deiniol's Library, Hawarden, Flintshire from the south no scale

 Plate 48: Linen cupboard ceiling, 2nd Floor, within Gladstone/St. Deiniol's Library, Hawarden, Flintshire from the northwest no scale

 Plate 49: Room 28 ceiling, 2nd Floor, within Gladstone/St. Deiniol's Library, Hawarden, Flintshire from the southeast no scale

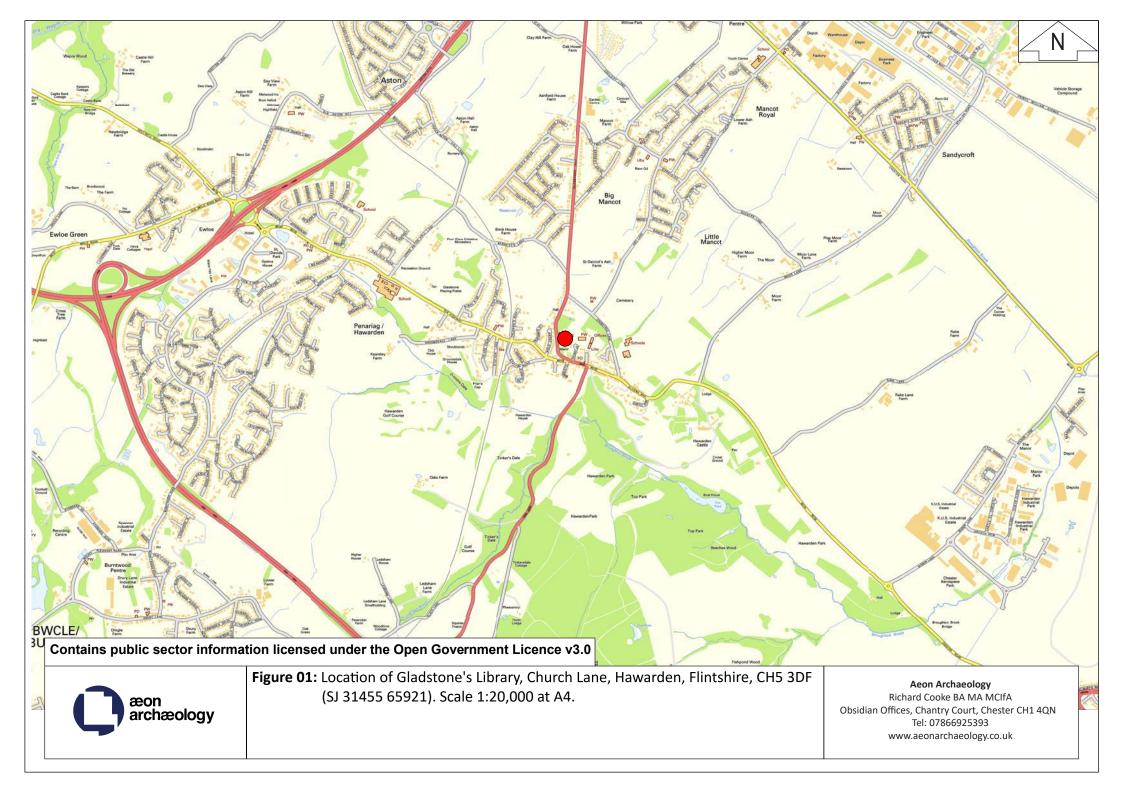
Plate 50: Room 29 ceiling, 2nd Floor, within Gladstone/St. Deiniol's Library, Hawarden, Flintshire - from the south - no scale

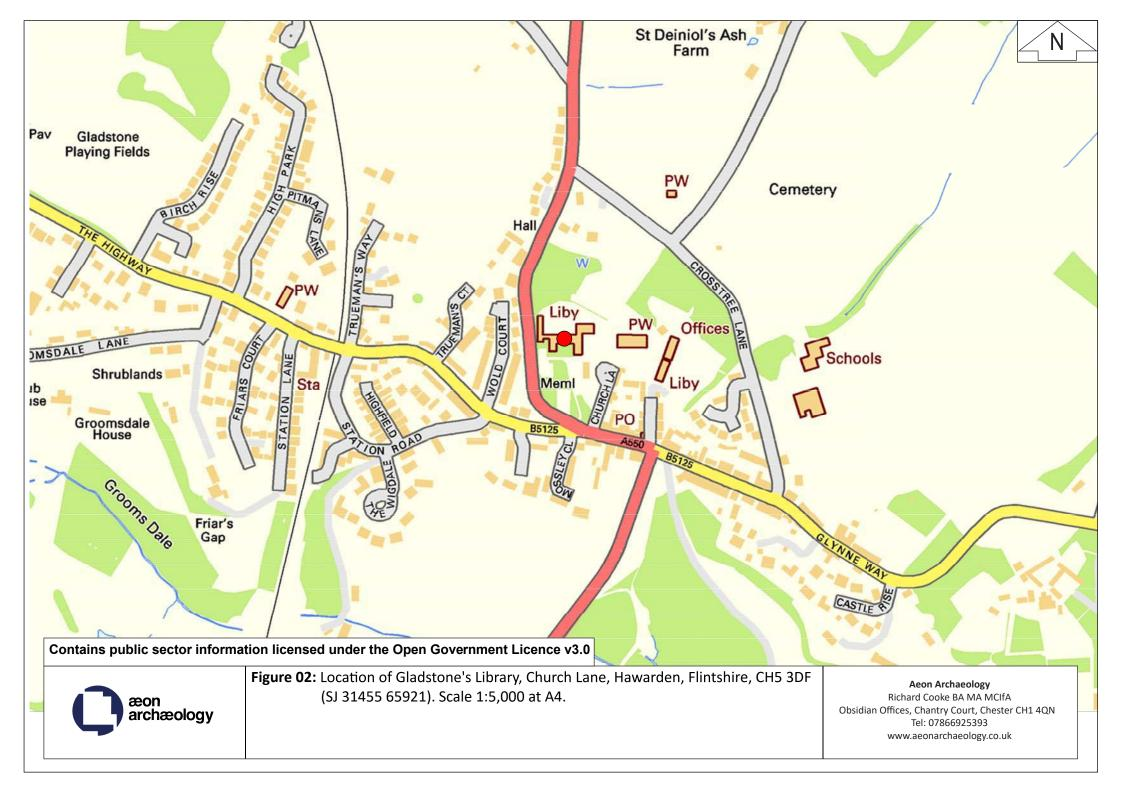
Plate 43: Corridor (northeast), 2nd Floor, within Gladstone/St. Deiniol's Library, Hawarden, Flintshire - from the east - no scale

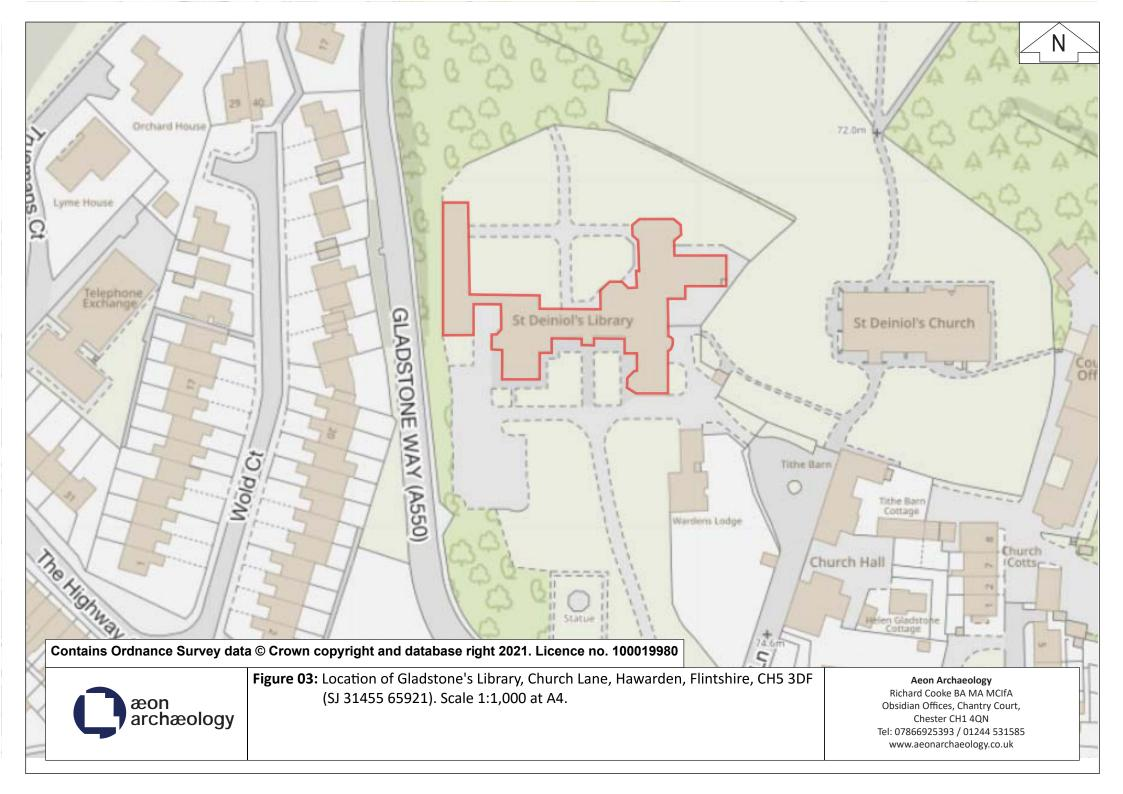
Plate 44: Corridor (northeast), 2nd Floor, within Gladstone/St. Deiniol's Library, Hawarden, Flintshire - from the west - no scale

Plates

- Plate 01: Ceiling of ground floor dining room, within Gladstone/St. Deiniol's Library, Hawarden, Flintshire from the northwest no scale
- Plate 02: Ceiling of ground floor dining room, within Gladstone/St. Deiniol's Library, Hawarden, Flintshire from the southwest no scale
- Plate 03: Ceiling of ground floor dining room, within Gladstone/St. Deiniol's Library, Hawarden, Flintshire from the southeast no scale
- Plate 04: Ceiling of ground floor dining room, within Gladstone/St. Deiniol's Library, Hawarden, Flintshire from the southwest no scale
- Plate 05: Ceiling (north) of ground floor dining room, within Gladstone/St. Deiniol's Library, Hawarden, Flintshire from the east no scale
- Plate 06: Ceiling (north) of ground floor dining room, within Gladstone/St. Deiniol's Library, Hawarden, Flintshire from the west no scale
- Plate 07: Warden's Office ceiling, 1st Floor, within Gladstone/St. Deiniol's Library, Hawarden, Flintshire from the northno scale
- Plate 08: Warden's Office ceiling, 1st Floor, within Gladstone/St. Deiniol's Library, Hawarden, Flintshire from the southwestno scale
- Plate 09: Warden's Office ceiling beam, 1st Floor, within Gladstone/St. Deiniol's Library, Hawarden, Flintshire from the northwest-no scale
- Plate 10: Warden's Office ceiling cornice, 1st Floor, within Gladstone/St. Deiniol's Library, Hawarden, Flintshire from the east no scale
- Plate 11: 1st Floor corridor (west), within Gladstone/St. Deiniol's Library, Hawarden, Flintshire from the west no scale
- Plate 12: Main Stairwell ceiling, within Gladstone/St. Deiniol's Library, Hawarden, Flintshire from the southwest no scale
- Plate 13: Main Stairwell ceiling, within Gladstone/St. Deiniol's Library, Hawarden, Flintshire from the south no scale
- Plate 14: Main Stairwell sandstone corbel, within Gladstone/St. Deiniol's Library, Hawarden, Flintshire from the southwest no scale
- Plate 15: 1st Floor corridor (west), within Gladstone/St. Deiniol's Library, Hawarden, Flintshire from the east no scale
- Plate 16: 1st Floor corridor (east), within Gladstone/St. Deiniol's Library, Hawarden, Flintshire from the west no scale
- Plate 17: 1st Floor corridor (east), within Gladstone/St. Deiniol's Library, Hawarden, Flintshire from the east no scale
- Plate 18: Office 1 ceiling, within Gladstone/St. Deiniol's Library, Hawarden, Flintshire from the east no scale
- Plate 19: Office 1 ceiling cornice, within Gladstone/St. Deiniol's Library, Hawarden, Flintshire from the south-southwest no scale
- Plate 20: Office 2 ceiling , within Gladstone/St. Deiniol's Library, Hawarden, Flintshire from the northwest no scale
- Plate 21: Office 2 ceiling cornice, within Gladstone/St. Deiniol's Library, Hawarden, Flintshire from the northwest no scale
- Plate 22: Office 3 ceiling, within Gladstone/St. Deiniol's Library, Hawarden, Flintshire from the south-southeast no scale
- Plate 23: Office 3 ceiling cornice, within Gladstone/St. Deiniol's Library, Hawarden, Flintshire from the south-southwest no scale
- Plate 24: Office 4 ceiling, within Gladstone/St. Deiniol's Library, Hawarden, Flintshire from the north-northwest- no scale







Contents

1.0 NON-TECHNICAL SUMMARY	1
3.0 POLICY CONTEXT	4
4.0 REQUIREMENTS	
4.1 Building Record	
5.0 METHOD STATEMENT	7
5.1 Photographic Record	7
5.1.1 Written Account	7
5.1.2 Photographs	
5.1.3 Drawn Record	
5.2 Processing data, illustration, report, and archiving	
6.0 DISSEMINATION AND ARCHIVING	
7.0 DIGITAL DATA MANAGEMENT PLAN	
7.1 Type of study	
7.2 Types of data	
7.3 Format and scale of the data	
7.4 Methodologies for data collection / generation	0
7.5 Data quality and standards	11
7.6 Managing, storing and curating data	11
7.7 Metadata standards and data documentation	11
7.8 Data preservation strategy and standards	11
7.9 Suitability for sharing	11
7.10 Discovery by potential users of the research data	11
7.11 Governance of access	11
7.12 The study team's exclusive use of the data	11
7.13 Restrictions or delays to sharing, with planned actions to limit such restrictions 1	12
7.14 Regulation of responsibilities of users	12
7.15 Responsibilities	12
7.16 Organisational policies on data sharing and data security	
8.0 PHOTOGRAPHIC RECORD	13
9.0 SOURCES	4

1.0 NON-TECHNICAL SUMMARY

Comisiynwyd Aeon Archaeology gan Ainsley Gommon Architects ar ran Llyfrgell Gladstone, i gynnal arolwg ffotograffig o'r nenfydau yn yr ystafelloedd yn Llyfrgell Gladstone, Lôn yr Eglwys, Penarlâg, Sir y Fflint, cyn adnewyddu'r to llechi uwchben.

Aeon Archaeology was commissioned by Ainsley Gommon Architects *on behalf of Gladstone's Library*, to carry out a photographic building survey of the ceilings within rooms located at Gladstone's Library, Church Lane, Hawarden, Flintshire, in advance of refurbishment of the slate roof above.

2.0 INTRODUCTION

Aeon Archaeology was commissioned by Ainsley Gommon Architects on behalf of Gladstone's Library, hereafter 'the Client', to carry out a photographic building survey of the ceilings within rooms located at Gladstone's Library, Church Lane, Hawarden, Flintshire, CH5 3DF (SJ 31455 65921), hereafter 'the Site', in advance of refurbishment of the slate roof above (figures 01-03).

An application for Listed Building Consent (LBC/001074/23) has been submitted by the Client to Cadw and Flintshire County Council, hereafter 'the Council', on the 14th December 2023 for the *Renewal/refurbishment of slate and flat roofs, associated rainwater goods, leadwork and flashings, repairs to wall cappings/parapets, masonry, chimney and stabilisation works to entrance "tower" porch and is currently awaiting determination (as of 3rd June 2024). However, the following recommended archaeological condition was made by the Development Management Archaeologist (DMA) at Heneb: Clwyd-Powys Archaeology (HCPA) in their role as archaeological advisors to the Council:*

No development shall take place until a Photographic Survey has been secured and implemented, in

accordance with a brief issued by the local planning authority and a written scheme of investigation (WSI) which has been submitted and approved in writing by the local planning authority.

The Photographic Survey will be completed by a professional archaeological contractor in accordance with the brief, approved WSI and relevant CIFA Standards and Guidance.

A copy of the resulting report should be submitted to the Local Planning Authority and the Development Control Archaeologist, Clwyd-Powys Archaeological Trust vianeil.bayliss@HCPA.org.uk 07496 984393). On approval by the Local Planning Authority, project data must be submitted and approved for inclusion in the Heneb: Clwyd-Powys Historic Environment Record [CPA HER]. For any questions regarding this submission process, please contact the HER Team at her@HCPA.org.uk. The full digital archive must also be submitted and approved for inclusion within the National Monuments Record, RCAHMW or the Archaeology Data Service, ADS.

Reason: To secure a detailed photographic record of the original building internally prior to alteration.

The DMA at HCPA made the following consultee comments as part of the application for Listed Building Consent:

Information held within the Regional Historic Environment Record (HER) indicates that the application involves alterations to the Grade I listed building, St Deiniol's Library, Hawarden (LB no. 15025), and Cadw should also be consulted on this application.

The alterations to the roof will inevitably cause some accidental loss of original ceiling material of the rooms directly below, and an archaeological building recording is recommended. In this case we would advise that an Archaeological Photographic Survey is

completed on the rooms directly below prior to the works commencing on the roof structure in accordance with the Planning Policy Wales (Feb 2021) and TAN 24 (May 2017) guidance. With further work highly probable for the library, I suggest that the photographic survey is extended to cover the full building at this time, which will limit further expenditure at a later date.

Aeon Archaeology has been asked by the Client to carry out a photographic survey of the ceilings of the internal rooms to be impacted upon in this phase of refurbishment works only.

This design and all subsequent mitigation will conform to the guidelines specified in Historic England's 'Understanding Historic Buildings: a guide to good recording practice' (2016) & Standard and Guidance for the Archaeological Investigation and Recording of Standing Buildings or Structures (Chartered Institute for Archaeologists, 2020).

3.0 POLICY CONTEXT

At an international level there are two principal agreements concerning the protection of the cultural heritage and archaeological resource – the UNESCO Convention Concerning the Protection of World Cultural and Natural Heritage and the European Convention on the Protection of the Archaeological Heritage, commonly known as the Valetta Convention. The latter was agreed by the Member States of the Council of Europe in 1992, and became law in 1992. It has been ratified by the UK, and responsibility for its implementation rests with Department for Culture Media and Sport.

The management and protection of the historic environment in Wales is set out within the following legislation:

- The Planning (Listed Buildings and Conservation Areas) Act 1990 (As amended)
- The Historic Environment (Wales) Act 2016
- The Town and County Planning Act 1990
- The Ancient Monuments and Archaeological Areas Act 1979
- The Town and Country Planning (General Permitted Development Order) 1995 (As amended)

The Historic Environment (Wales) Act is the most recent legislation for the management of the Historic Environment and amends two pieces of UK legislation — the Ancient Monuments and Archaeological Areas Act 1979 and the Planning (Listed Buildings and Conservation Areas) Act 1990. The new Act has three main aims:

- to give more effective protection to listed buildings and scheduled monuments;
- to improve the sustainable management of the historic environment; and
- to introduce greater transparency and accountability into decisions taken on the historic environment.

With respect to the cultural heritage of the built environment the Planning (Conservation Areas and Listed Buildings) Act 1990 applies. The Act sets out the legislative framework within which works and development affecting listed buildings and conservation areas must be considered. This states that: -

"In considering whether to grant planning permission for development which affects a listed building or its setting, the local planning authority or, as the case may be, the Secretary of State shall have special regard to the desirability of preserving the building or its setting or any features of special architectural or historic interest which it possesses" (s66(1))

Other known sites of cultural heritage/archaeological significance can be entered onto county-based Historic Environment Records under the Town and Country Planning 1995.

Planning Policy Wales sets out the land use planning policies of the Welsh Government. Chapter 6 covers the historic environment and emphasises that the positive management of change in the historic environment is based on a full understanding of the nature and significance of historic assets and the recognition of the benefits that they can deliver in a vibrant culture and economy.

Various principles and polices related to cultural heritage and archaeology are set out in the Planning Policy Wales which guide local planning authorities with respect to the wider historic environment.

The following paragraphs from Planning Policy Wales are particularly relevant and are quoted in full:

Paragraph 6.1.5 concerns planning applications:

The planning system must take into account the Welsh Government's objectives to protect, conserve, promote and enhance the historic environment as a resource for the general well-being of present and future generations. The historic environment is a finite, non-renewable and shared resource, and a vital and integral part of the historical and cultural identity of Wales. It contributes to economic vitality and culture, civic pride, local distinctiveness and the quality of Welsh life. The historic environment can only be maintained as a resource for future generations if the individual historic assets are protected and conserved. Cadw's published Conservation Principles highlights the need to base decisions on an understanding of the impact a proposal may have on the significance of an historic asset.

Planning Policy Wales is supplemented by a series of Technical Advice Notes (TAN). Technical Advice Note 24: The Historic Environment contains detailed guidance on how the planning system considers the historic environment during development plan, preparation and decision making on planning and listed building consent applications. TAN 24 replaces the following Welsh Office Circulars:

- 60/96 Planning and the Historic Environment: Archaeology
- 61/96 Planning and the Historic Environment: Historic Buildings and Conservation Areas
- 1/98 Planning and the Historic Environment: Directions by the Secretary of State for Wales

4.0 REQUIREMENTS

4.1 Building Record

The requirement was for a Photographic Building Survey of the ceilings in advance of alteration. However, should observations or desk-based research suggest the potential for significant features to be encountered during the alteration works, the archaeological contractor should make arrangements to undertake any appropriate supplementary recording work during the development. The DMA at CPAT, as advisors to the Council, has requested that the building record be roughly commensurate with the Historic England's 'Understanding Historic Buildings: a guide to good recording practice' (2016) **Photographic Record**.

A photographic survey provides a very full visual record, but without a written or drawn survey. A photographic survey may be called for when recording a building which has complex and important decoration or historic furnishing but for which there is no need for detailed analysis.

It may also be appropriate in recording a building of well-known type which is under threat but where existing documentation is in other respects adequate or when for some other reason drawings and historical analysis are not required.

The photographic survey will consist of Historic England's 'Understanding Historic Buildings: a guide to good recording practice' (2016) elements:

• written account: HE Guidance 2016 4.4.8 Items 1-9

• photographs: HE Guidance 2016 4.5.2 Items 1-5 (6 optional) and 7

• drawn record: HE Guidance 2016 4.3.3 Items 7 and 8

5.0 METHOD STATEMENT

5.1 Photographic Record

5.1.1 Written Account

The written account will include:

- a. The precise location of the building as an address and in the form of a National Grid reference.
- b. A note of any statutory designation (that is, listing, scheduling, Register of Historic Parks and Gardens, conservation area), where applicable. Information on statutory designations can be found on the CADW website. Non-statutory designations (local lists) may be added.
- c. The date when the record was made, the name(s) of the recorder(s) and the location of any archive material.
- d. A summary statement. This account should describe the buildings type and purpose, historically and at present, its materials, and possible date(s), so far as these are apparent from a superficial inspection.

5.1.2 Photographs

The photographic record will include:

- a. All photographs will be given a unique number to be used for identification. This unique number should be used in the labelling of digital images.
- b. A general view or views of the building (in its wider setting or landscape).
- c. The building's external appearance. Typically, a series of oblique views will show all external elevations of the building, and give an overall impression of its size, shape and immediate setting. Where individual elevations include complex historical information, it may also be appropriate to take views at right-angles to the plane of the elevation.
- d. The overall appearance of the principal rooms and circulation areas.
- e. Any external or internal detail, structural or decorative, which is relevant to the buildings design, development, and use, with scale where appropriate.
- f. A photographic register detailing the photo number, the location and direction of each view, and the composition of the shot.
- g. Photograph locations and directions of view should be marked on plans of each building separate photographed
- h. Photographs should be of archive quality using a digital SLR (minimum 12 megapixel)

- i. Photographs, where appropriate (i.e., not general shots) should include a clearly visible, graduated metric scale.
- j. Photographs should be adequately lit and not blurry. Please check all photos before leaving the survey area and before submitting the final report and retake any blurred or poorly lit photos.

A Digital SLR (Canon 600D) set to maximum resolution with appropriate photographic scale will be used throughout.

5.1.3 Drawn Record

The drawn record will include:

- a. A plan showing the location and direction of view of each photograph. A separate plan should be provided of all floors affected by the proposed development.
- b. Standard drawing conventions must be used, as depicted in Historic England (2016) Understanding Historic Buildings. A guide to good recording practice pp.35-40

5.2 Processing data, illustration, report, and archiving

Following completion of the record as outlined above, a report will be produced incorporating the following:

- A copy of the design brief and agreed specification
- A site location plan
- A plan illustrating the location and direction of photographs
- Basic background and relevant historical, descriptive or analytical detail
- A full bibliography of sources consulted
- Illustrations, including plans and photographs, will be incorporated within the report.
- An updated Data Management Plan (DMP) and an archive content list with updated archive Selection Strategy will be included

6.0 DISSEMINATION AND ARCHIVING

A full archive including plans, photographs, written material, and any other material resulting from the project will be prepared. All plans, photographs and descriptions will be labelled, and cross-referenced, and lodged with the RCAHMW within six months of the completion of the project.

A draft copy of the report will be produced within six weeks of the completion of the fieldwork and will include an updated Data Management Plan (DMP) and an archive content list with updated archive Selection Strategy. A copy of the report will be sent to the Client and the DMA at HCPA for comment prior to finalisation of the report and dissemination. Digital copies of the report and archive will be sent to the regional HER and the DMA at HCPA, with the original paper and digital archive being deposited with the Royal Commission on the Ancient and Historic Monuments of Wales (RCAHMW) for long term archiving. Furthermore, a summary of the project will be sent to *Archaeology in Wales* for publication.

The project report and archive will adhere to the Welsh Trusts' and Cadw's *Guidance for the Submission of Data to the Welsh Historic Environment Records (HERs)* (2018 updated 2022) including the translation of a non-technical summary into the medium of Welsh.

7.0 DIGITAL DATA MANAGEMENT PLAN

7.1 Type of study

A photographic building survey of the ceilings within rooms located at Gladstone's Library, Church Lane, Hawarden, Flintshire, CH5 3DF (SJ 31455 65921), in advance of refurbishment of the slate roof above.

7.2 Types of data

File name	File Contents	Linked File(s)	Number of files
A0488.1 Gladstone	PDF report		1
Library, Hawarden			
Photographic Survey PD			
1.0.PDF			
A0488.1 -			130
A0488.1_130.JPG	JPEG site images	A0488.1_Metadata	
A0488.1_001 - A0488.1_1			130
_130.TIF	TIF site images	A0488.1_Metadata	
	Excel file of	A0488.1_001 -	1
	photographic	A0488.1_130 (JPEG	
A0488.1_Metadata.XLSX	metadata	and TIF)	
Digital Proformae			1
(Descriptions, .TXT)	1 x text documents		

All data generated during this project has been selected for archive

7.3 Format and scale of the data

.

Photographs taken in *RAW* format and later converted to *TIF* format for long term archiving and *JPEG* format for use in the digital report, converted using *Adobe Photoshop*. All photographs renamed using *AF5* freeware with the prefix (*project code_frame number*) and a photographic metadata created using Microsoft Excel (*.xlsx*) or Access (*.accdb*).

7.4 Methodologies for data collection / generation

Digital data was collected / generated in line with recommendations made in the Chartered Institute for Archaeologists (CIfA) *Standard and Guidance for the Creation, Compilation, Transfer and Deposition of Archaeological Archives* (2020). Sections 3.3.1 and 3.3.3 are relevant:

- 3.3.1 Project specifications, research designs or similar documents should include a project specific Selection Strategy and a Data Management Plan.
- 3.3.3 Project designs or schedules of works etc should outline the methodology used in recording all information, in order to demonstrate that all aspects of archive

creation will ensure consistency; for instance, in terminologies and the application of codes in digital data sets, highlighting relevant data standards where appropriate

7.5 Data quality and standards

Consistency and quality of data collection / generation was controlled and documented through the use of standardised procedure as outlined in the WSI. This included the use of standardised data capture file formats, digital proformas, data entry validation, peer review, and use of controlled vocabularies.

7.6 Managing, storing and curating data.

All digital data was organised into Aeon Archaeology proformae project file systems and backed up to The Cloud using *Acronis Cyber Protect* with additional copies made to external physical hard drive.

7.7 Metadata standards and data documentation

Digital metadata was created using Microsoft Excel (.xlsx) of all photographic plates.

7.8 Data preservation strategy and standards

Long term data storage will be through the submission of digital (.PDF) reports to the regional Historic Environment Record (HER) (via HEDDOS) and retention of copies of all digital files at Aeon Archaeology on physical external hard drive and uploaded to The Cloud.

7.9 Suitability for sharing

All digital data will be placed within the public realm (through the channels in 7.8) except for where project confidentiality restricts the sharing of data. All data sets will be selected / discriminated by the Senior Archaeologist at Aeon Archaeology and written permission will be sought from all project specific Clients prior to the sharing of data.

7.10 Discovery by potential users of the research data

Potential users of the generated digital data (outside of the organisation) will be able to source the data and identify whether it could be suitable for their research purposes through access granted via the RCAHMW website. Requests can also be made for data through the regional HER's and directly to Aeon Archaeology (info@aeonarchaeology.co.uk).

7.11 Governance of access

The decision to supply research data to potential new users will be via the associated website request (RCAHMW) or via the Senior Archaeologist when made directly to Aeon Archaeology.

7.12 The study team's exclusive use of the data

Aeon Archaeology's requirement is for timely data sharing, with the understanding that a limited, defined period of exclusive use of data for primary research is reasonable according to the nature and value of the data, and that this restriction on sharing should be based on simple, clear principles. This time period is expected to be six months from completion of the project however Aeon Archaeology reserves the right to extend this period without notice if primary data research dictates.

7.13 Restrictions or delays to sharing, with planned actions to limit such restrictions

Restriction to data sharing may be due to participant confidentiality or consent agreements. Strategies to limit restrictions will include data being anonymised or aggregated; gaining participant consent for data sharing; and gaining copyright permissions. For prospective studies, consent procedures will include provision for data sharing to maximise the value of the data for wider research use, while providing adequate safeguards for participants.

7.14 Regulation of responsibilities of users

External users of the data will be bound by data sharing agreements provided by the relevant organisation or directly through Aeon Archaeology.

7.15 Responsibilities

Responsibility for study-wide data management, metadata creation, data security and quality assurance of data will be through the Senior Archaeologist (Richard Cooke BA MA MCIfA) at Aeon Archaeology when concerning data generation and early/mid-term storage. Upon deposition with digital depositories the study-wide data management, metadata creation, data security and quality assurance of data will be the responsibility of the specific organisations' themselves.

7.16 Organisational policies on data sharing and data security

The following Aeon Archaeology policies are relevant:

- Aeon Archaeology Archive Deposition Policy 2022
- Aeon Archaeology Quality Assurance Policy 2022
- Aeon Archaeology Conflict of Interest Policy 2022
- Aeon Archaeology Outreach Policy 2022
- Aeon Archaeology Digital Management Plan 2022

8.0 PHOTOGRAPHIC RECORD

(Figures 1-6; Plates 1-50)

The items which were the subject of this photographic building survey related to certain ceilings within *Gladstone's/St. Deiniol's Library, Church Lane, Hawarden, Flintshire, CH5 3DF*. The library is a *Grade I listed building* (*Ref: 15025*) and a registered charity. An important architectural work by *John Douglas* and his only major public commission. The building is *Listed Grade I* for the national importance of its historical associations with W.E. Gladstone.

The library was indeed founded by W.E. Gladstone in 1890 as a centre for Christian learning and as a place for study. A trust was established and 25,000 of his own books were donated and lodged initially in a temporary building on the present site. Following his death in 1898, the present library wing was built as part of the National Gladstone Memorial, the trust voting £10,000 and Gladstone's estate providing £40,000 towards building costs. It was designed by Douglas and Minshull of Chester and was erected between 1899 and 1902. A further accommodation wing was added between 1904 and 1906, also by Douglas and Minshull, and paid for by the Gladstone family.

The reason that the ceilings at the library have been the subject of this photographic building survey is; "... (in order), to secure a detailed photographic record of the original building internally prior to alteration.," as advised by the DMA at HCPA.

The single room on the ground floor to be affected by the works is the *dining room*, which will receive a newly consolidated flat roof. The I^{st} floor rooms are clustered around the tower entrance porch, and will receive a major overhaul as the front of the building is underpinned and redecorated. Finally, the 2^{nd} floor rooms' ceilings will be redecorated and improved following renewal of the slate roof of the building. Therefore, a photographic record of all of the rooms to be affected by the works has been completed, and is presented in this report.

The photographic record was undertaken by Josh Dean BA archaeologist at Aeon Archaeology on the 05th June 2024. Upon approval from the Client and the HCPA DMA the report will be archived with the CPAT Historic Environment Record (HER); the Royal Commission on the Ancient and Historic Monuments of Wales (RCAHMW); and a copy retained at Aeon Archaeology, Chester under project code A0488.1, Report no# 0472.



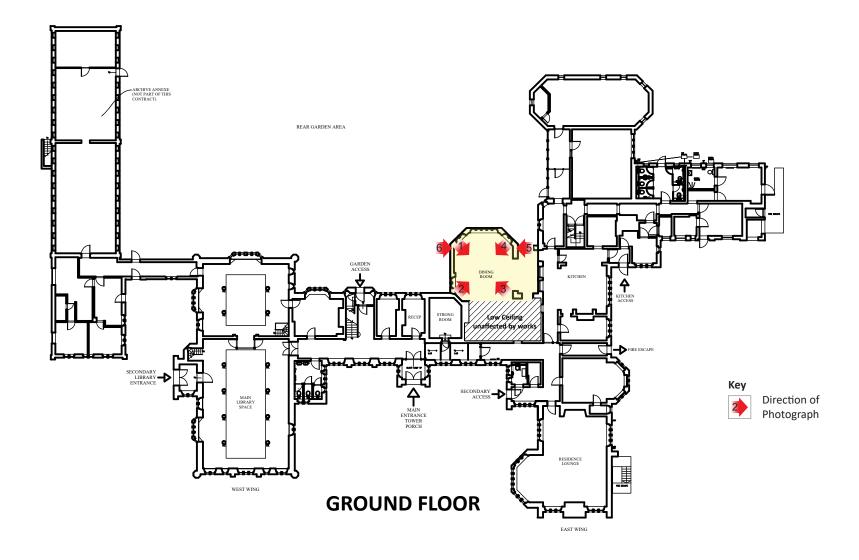




Figure 04: Ground floor plan showing location of photographic plates taken in dining room (shown in yellow). Gladstone's / St Deiniol's Library, Church Lane, Hawarden, Flintshire, CH5 3DF. Scale 1:500 @ A4.

Aeon Archaeology

Josh Dean BA
Obsidian Offices, Chantry Court,
Chester CH1 4QN
Tel: 07866925393 / 01244 531585
www.aeonarchaeology.co.uk

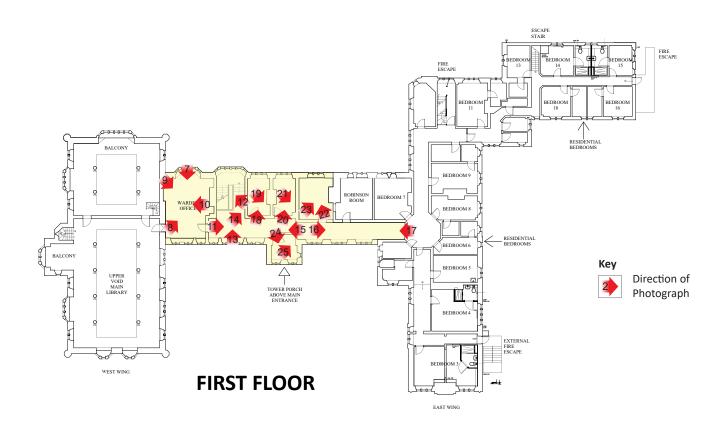
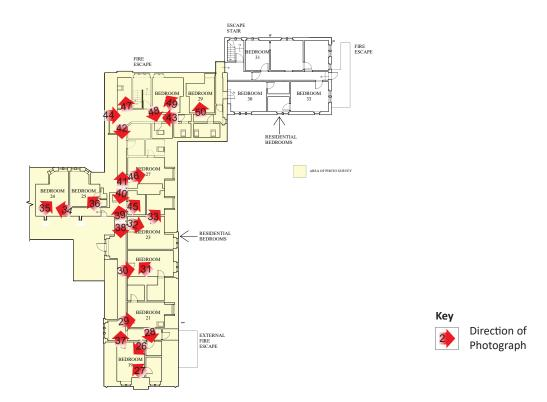




Figure 05 : First floor plan showing location of photographic plates taken (area shown in yellow). Gladstone's / St Deiniol's Library, Church Lane, Hawarden, Flintshire, CH5 3DF. Scale 1:500 @ A4.

Aeon Archaeology

Josh Dean BA
Obsidian Offices, Chantry Court,
Chester CH1 4QN
Tel: 07866925393 / 01244 531585
www.aeonarchaeology.co.uk



SECOND FLOOR



Figure 06 : Second floor plan showing location of photographic plates taken (area shown in yellow). Gladstone's / St Deiniol's Library, Church Lane, Hawarden, Flintshire, CH5 3DF. Scale 1:500 @ A4.

Aeon Archaeology

Josh Dean BA
Obsidian Offices, Chantry Court,
Chester CH1 4QN
Tel: 07866925393 / 01244 531585
www.aeonarchaeology.co.uk




Plate 01: Ceiling of ground floor dining room, within Gladstone/St. Deiniol's Library, Hawarden, Flintshire - from the northwest - no scale






Plate 02: Ceiling of ground floor dining room, within Gladstone/St. Deiniol's Library, Hawarden, Flintshire - from the southwest - no scale





Plate 03: Ceiling of ground floor dining room, within Gladstone/St. Deiniol's Library, Hawarden, Flintshire - from the southeast - no scale





Plate 04: Ceiling of ground floor dining room, within Gladstone/St. Deiniol's Library, Hawarden, Flintshire - from the southwest - no scale





Plate 05: Ceiling (north) of ground floor dining room, within Gladstone/St. Deiniol's Library, Hawarden, Flintshire - from the east - no scale






Plate 06: Ceiling (north) of ground floor dining room, within Gladstone/St. Deiniol's Library, Hawarden, Flintshire - from the west - no scale





Plate 07: Warden's Office ceiling, 1st Floor, within Gladstone/St. Deiniol's Library, Hawarden, Flintshire - from the northno scale






Plate 08: Warden's Office ceiling, 1st Floor, within Gladstone/St. Deiniol's Library, Hawarden, Flintshire - from the southwest-no scale






Plate 09: Warden's Office ceiling beam, 1st Floor, within Gladstone/St. Deiniol's Library, Hawarden, Flintshire - from the northwest-no scale






Plate 10: Warden's Office ceiling cornice, 1st Floor, within Gladstone/St. Deiniol's Library, Hawarden, Flintshire - from the east - no scale






Plate 11: 1st Floor corridor (west), within Gladstone/St. Deiniol's Library, Hawarden, Flintshire - from the west - no scale






Plate 12: Main Stairwell ceiling, within Gladstone/St. Deiniol's Library, Hawarden, Flintshire - from the southwest - no scale





Plate 13: Main Stairwell ceiling, within Gladstone/St. Deiniol's Library, Hawarden, Flintshire - from the south - no scale





Plate 14: Main Stairwell sandstone corbel, within Gladstone/St. Deiniol's Library, Hawarden, Flintshire - from the southwest - no scale






Plate 15: 1st Floor corridor (west), within Gladstone/St. Deiniol's Library, Hawarden, Flintshire - from the east - no scale






Plate 16: 1st Floor corridor (east), within Gladstone/St. Deiniol's Library, Hawarden, Flintshire - from the west - no scale






Plate 17: 1st Floor corridor (east), within Gladstone/St. Deiniol's Library, Hawarden, Flintshire - from the east - no scale






Plate 18: Office 1 ceiling, within Gladstone/St. Deiniol's Library, Hawarden, Flintshire - from the east - no scale





Plate 19: Office 1 ceiling cornice, within Gladstone/St. Deiniol's Library, Hawarden, Flintshire - from the south-southwest - no scale






Plate 20: Office 2 ceiling, within Gladstone/St. Deiniol's Library, Hawarden, Flintshire - from the northwest - no scale





Plate 21: Office 2 ceiling cornice, within Gladstone/St. Deiniol's Library, Hawarden, Flintshire - from the northwest - no scale






Plate 22: Office 3 ceiling, within Gladstone/St. Deiniol's Library, Hawarden, Flintshire - from the south-southeast - no scale






Plate 23: Office 3 ceiling cornice, within Gladstone/St. Deiniol's Library, Hawarden, Flintshire - from the south-southwest - no scale





Plate 24: Office 4 ceiling, within Gladstone/St. Deiniol's Library, Hawarden, Flintshire - from the north-northwest- no scale





Plate 25: Office 4 ceiling cornice, within Gladstone/St. Deiniol's Library, Hawarden, Flintshire - from the southwest- no scale






Plate 26: Room 19 ceiling, 2nd Floor, within Gladstone/St. Deiniol's Library, Hawarden, Flintshire - from the southwest - no scale






Plate 27: Room 19 ceiling (exposed truss with steel strap), 2nd Floor, within Gladstone/St. Deiniol's Library, Hawarden, Flintshire - from the northwest - no scale





Plate 28: Cupboard to north of Room 19 ceiling, 2nd Floor, within Gladstone/St. Deiniol's Library, Hawarden, Flintshire - from the north - no scale






Plate 29: Room 21 ceiling, 2nd Floor, within Gladstone/St. Deiniol's Library, Hawarden, Flintshire - from the west - no scale






Plate 30: Room 22 ceiling, 2nd Floor, within Gladstone/St. Deiniol's Library, Hawarden, Flintshire - from the west - no scale





Plate 31: Room 22 ceiling (loft hatch), 2nd Floor, within Gladstone/St. Deiniol's Library, Hawarden, Flintshire - from the south - no scale






Plate 32: Room 23 ceiling, 2nd Floor, within Gladstone/St. Deiniol's Library, Hawarden, Flintshire - from the west - no scale





Plate 33: Room 23 ensuite ceiling, 2nd Floor, within Gladstone/St. Deiniol's Library, Hawarden, Flintshire - from the south - no scale





Plate 34: Room 24 ceiling, 2nd Floor, within Gladstone/St. Deiniol's Library, Hawarden, Flintshire - from the southeast - no scale






Plate 35: Room 24 ceiling, 2nd Floor, within Gladstone/St. Deiniol's Library, Hawarden, Flintshire - from the southwest - no scale






Plate 36: Room 25 ceiling, 2nd Floor, within Gladstone/St. Deiniol's Library, Hawarden, Flintshire - from the southeast - no scale






Plate 37: Corridor (south) , 2nd Floor, within Gladstone/St. Deiniol's Library, Hawarden, Flintshire - from the south - no scale





Plate 38: Corridor (south), 2nd Floor, within Gladstone/St. Deiniol's Library, Hawarden, Flintshire - from the north - no scale





Plate 39: Corridor (centre), 2nd Floor, within Gladstone/St. Deiniol's Library, Hawarden, Flintshire - from the south - no scale






Plate 40: Corridor (centre), 2nd Floor, within Gladstone/St. Deiniol's Library, Hawarden, Flintshire - from the north - no scale






Plate 41: Corridor (north), 2nd Floor, within Gladstone/St. Deiniol's Library, Hawarden, Flintshire - from the south - no scale






Plate 42: Corridor (north), 2nd Floor, within Gladstone/St. Deiniol's Library, Hawarden, Flintshire - from the north - no scale






Plate 43: Corridor (northeast), 2nd Floor, within Gladstone/St. Deiniol's Library, Hawarden, Flintshire - from the east - no scale






Plate 44: Corridor (northeast), 2nd Floor, within Gladstone/St. Deiniol's Library, Hawarden, Flintshire - from the west - no scale






Plate 45: Bathroom (24) ceiling, 2nd Floor, within Gladstone/St. Deiniol's Library, Hawarden, Flintshire - from the southwest - no scale






Plate 46: Room 27 ceiling, 2nd Floor, within Gladstone/St. Deiniol's Library, Hawarden, Flintshire - from the southwest - no scale






Plate 47: Room 26 ceiling, 2nd Floor, within Gladstone/St. Deiniol's Library, Hawarden, Flintshire - from the south - no scale






Plate 48: Linen cupboard ceiling, 2nd Floor, within Gladstone/St. Deiniol's Library, Hawarden, Flintshire - from the northwest - no scale






Plate 49: Room 28 ceiling, 2nd Floor, within Gladstone/St. Deiniol's Library, Hawarden, Flintshire - from the southeast - no scale





Plate 50: Room 29 ceiling, 2nd Floor, within Gladstone/St. Deiniol's Library, Hawarden, Flintshire - from the south - no scale



9.0 SOURCES

Maps.

Ordnance Survey Open Data maps SJ NE36, NW36, SE36, SW36.

Secondary Sources

Chartered Institute for Archaeologists, (2023). Standard and Guidance for the Archaeological Investigation and Recording of Standing Buildings or Structures.

Historic England, (2016). Understanding Historic Buildings: a guide to good recording practice.